Hazardous Materials

PREPARED FOR: CDOT Region 6

PREPARED BY: Pinyon Environmental Engineering Resources, Inc.

COPIES: File

PROJECT: US 6 and Wadsworth Boulevard Interchange Environmental

Assessment

DATE: July 23, 2007

Introduction

The Colorado Department of Transportation (CDOT) is beginning data collection for the US 6 and Wadsworth Boulevard Interchange Environmental Assessment (EA), CDOT Project STU #0062-019 (15215). The proposed project involves the existing interchange at 6th Avenue and Wadsworth Boulevard, including Wadsworth Boulevard from 3rd Avenue to 13th Avenue in Lakewood, Colorado (Figure 1).

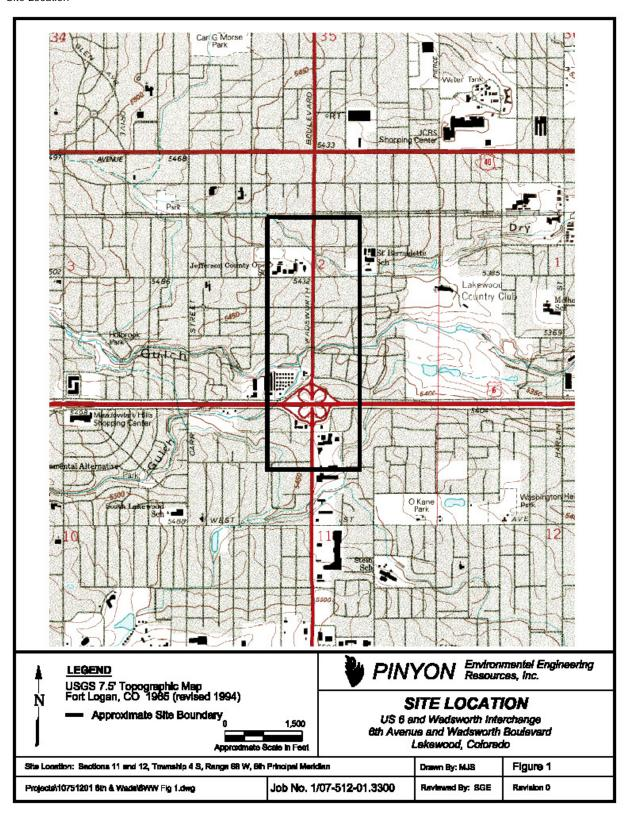
The CDOT has contracted with CH2M HILL to complete the EA for the proposed project. Pinyon Environmental Engineering Resources, Inc. (Pinyon) has been retained by CH2M HILL to evaluate hazardous materials in the project area. This technical memo addresses potential constraints to the project resulting from the presence of hazardous materials.

Methods

Pinyon has completed a preliminary Environmental Site Assessment of the project area to evaluate the potential for hazardous waste and or hazardous substances to impact the project. The preliminary assessment is not to ASTM or CDOT MESA standards. The following was conducted for the project:

- A reconnaissance survey of the Site and surrounding area on July 2, 2007, to evaluate present conditions;
- An evaluation of historical Site use, by reviewing historical United States Geological Survey (USGS) topographic and city planning maps;
- A review of the compliance history of the Site, and of any adjacent sites, as identified by a regulatory database search; and
- A review of records reasonably available from appropriate federal, state and local regulatory agencies for documented soil and/or ground-water contamination investigations conducted at the Site and the vicinity.

FIGURE 1 Site Location



Results

Project Area:

The project area is a mixture of light industrial, residential, and commercial properties located along and adjacent to Wadsworth Boulevard. The majority of properties along Wadsworth Boulevard are light industrial and commercial properties; whereas, residential properties are located within one block east or west of Wadsworth Boulevard. The project area runs from approximately 3rd Avenue to approximately 13th Avenue along Wadsworth Boulevard and extends approximately two blocks east and west along Wadsworth Boulevard (Figure 1). Two gulches, Lakewood Gulch and Dry Gulch, cross the project area in an east-west direction. A third gulch, McIntyre Gulch, enters the project area from the south, just north of 6th Avenue, and feeds into Lakewood Gulch.

Ground-Water Conditions:

In general, ground-water flow mimics topography. Based on a review of the topographic map depicting the Site (Figure 1), general ground-water flow on the southern portion of the Site is expected to be to the north/northeast, towards Lakewood Gulch. On the northern portion of the Site, the ground-water flow is to the southeast, with Dry Gulch and Lakewood Gulch. The depth to ground water is anticipated to be between ten and 20 feet (Hillier et al., 1983).

Agency Database Information:

Satisfi identified 68 mappable listings in the agency search (Table 1, Appendix A, Figure 2). The following criteria were used to narrow down the Satisfi report into facilities that have the potential to impact the project and facilities that do not have the potential to impact the project:

- A Site visit by Pinyon on July 2, 2007 to evaluate current conditions;
- Ground-water flow direction, determined from the Site visit and USGS topographic maps of the project area;
- Active of inactive status of the facilities identified in the Satisfi report; and
- Proximity of the facilities to the project area, up-gradient or adjacent with respect to ground-water flow.

Generally, if the facility identified in the Satisfi report was active with an event that had the potential for contamination, and ground-water flow could cause migration of the contaminants into the project area, then the facility was considered to have the potential to impact the project. Moreover, if a facility was observed to have monitoring wells during the Site reconnaissance, then it was considered a concern.

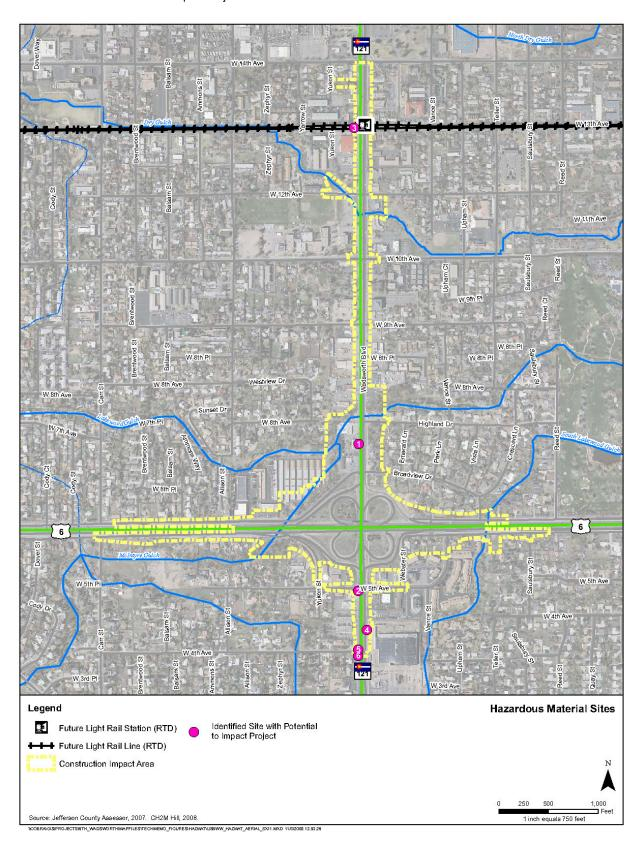
Based on the above-mentioned criteria, the following six facilities have the potential to impact the project. Further analysis will be completed once additional design and engineering alternatives have been completed.

1. Diamond Shamrock (#4122), located at 715 Wadsworth Boulevard, is an operating gas station and is listed as a "Tank Leak" facility. The Site has two listings of "Tank Leak" events. The first event was a confirmed release on March 7, 2000. Currently, quarterly monitoring sampling events are being completed and a corrective action

plan is being implemented for this leak. The second release was reported on June 28, 2006 and a site characterization report was completed. According to the Colorado Division of Oil and Public Safety (OPS) and the Satisfi Database Report, this event is closed (OPS, 2007). Ground-water monitoring wells were observed at this facility during the Site visit. Three new tanks were installed on September 1, 2006 and range in size from 10,000 gallons to 15,000 gallons.

- 2. Circle S Mini Mart/Boonshow Gas, located at 495 Wadsworth Boulevard, is an operating gas station and is listed as a "Tank Leak" facility. The leak was confirmed on October 19, 2001 and current monitoring and corrective action are being completed under the OPS Trust Fund. Ground-water monitoring wells were observed at this facility during the Site visit. The existing two 12,000 gallon tanks were installed on November 10, 2005.
- 3. Western Convenience/Diamond Shamrock, located at 7603 West 13th Avenue, is an operating gas station and is listed as a "Tank Leak" facility. The Site has two listings of "Tank Leak" events. The first confirmed release was reported on April 10, 1995 and cleanup was completed and the event was closed in May 1996. The second release was confirmed on October 13, 1999. Currently, quarterly monitoring sampling events are being completed and a corrective action plan is being implemented (OPS, 2007). Monitoring wells were observed at this facility during the Site visit. Two tanks were installed on December 7, 1999. One tank is 12,000 gallons, while the other tank is 20,000 gallons.
- 4. Wal-Mart, located at 440 Wadsworth Boulevard, currently has an 800-gallon waste oil tank. There have been no reports of leaks or spills associated with this tank. Historically the facility had an UST that was closed in 1997. The Satisfi Database Report lists a closed "Tank Leak" in July 1997, but no information on this event is listed in Colorado Storage Tank Information System (COSTIS) (OPS, 2007).
- 5. Merchants Oil/Bradley, located at 401 Wadsworth Boulevard, is an operating gas station and is listed as a "Tank Leak" facility. Two 3,000 gallon and one 4,000 gallon tanks were installed on May 8, 1966. The Site has two listings of "Tank Leak" events. The first confirmed release was documented on July 13, 1995 and the Site was closed in 2000. The second confirmed release was documented in July 23, 1999 and currently quarterly monitoring events are being completed and a corrective action plan is being implemented (OPS, 2007).
- 6. Grease Monkey/USA Auto Tech, located at 395 Wadsworth Boulevard is listed as having two 1,000-gallon ASTs in the Satisfi Database Report. The COSTIS system only lists one 1,000-gallon open tank. A "Tank Leak" was reported in 1998 and a "no further action" letter was sent out on July 14, 1998; however, it is not known if the contaminant from the leak migrated onto the Site and therefore there may be residual contamination from the event.

FIGURE 2 Identified Sites with Potential to Impact Project



Conclusions

Pinyon concludes the following:

- Based on ground water flow, six sites have the potential to impact the project.
- Conclusions regarding the six above-mentioned Sites will be further analyzed once design and engineering alternatives are developed. Files for the six sites should be reviewed during the EA process.
- A full Phase I Environmental Site Assessment (ESA) according to ASTM 2005 standards will need to be completed prior to any property transactions. Given the possibility of multiple property transactions, more than one ESA may be required. The CDOT will also require a Modified Environmental Site Assessment (MESA) of the project area.

References

- Hillier, Donald E., Schneider, Paul A., and Hutchinson, E. Carter, 1983. "Depth to Water Table (1976-1977) in the Greater Denver Area, Front Range Urban Corridor, Colorado," United States Geological Survey, Map I-856-K, 1983.
- OPS, 2007. http://oil.cdle.state.co.us/, Department of Labor and Employment, Division of Oil and Public Safety, 2007.
- Satisfi Environmental Information. "Satisfi Environmental Information database search, 6th and Wadsworth, 3rd to 13th and Yarrow to Vance, Lakewood, Colorado, dated June 27, 2007.

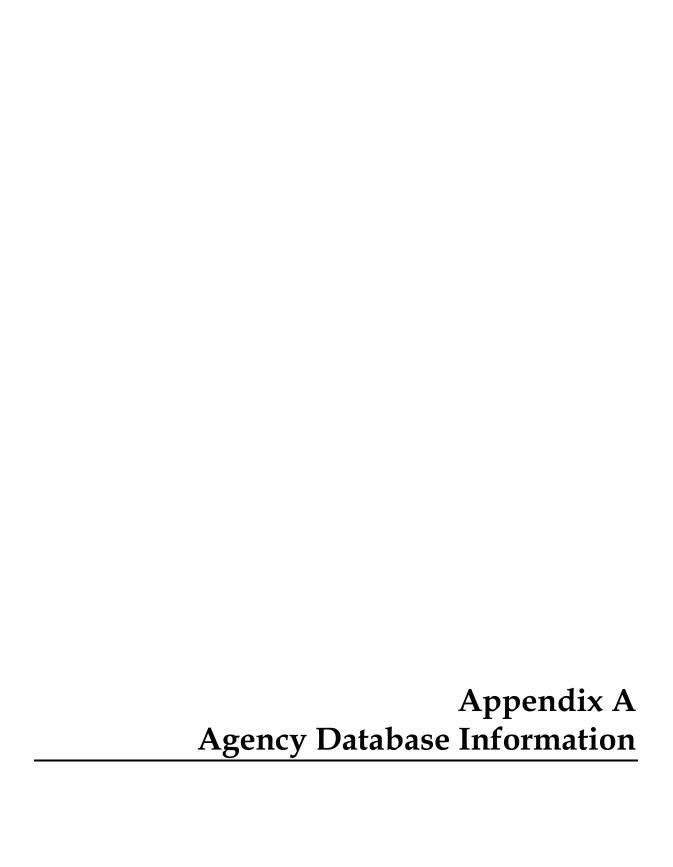


Table 1
Details of Identified Agency Listings

| Site Number (Appendix A) ¹ | Facility Name | Facility Address | Up-gradient or Adjacent to the Site | Database | Status | Potential to Impact Site? ² |
|---------------------------------------|-----------------------------|-------------------------------|--|-------------------|-----------------------|--|
| 1a | Jerry Enger Property | 829 Wadsworth Blvd | Yes | Other | Inactive | No |
| 1b | Corvette Specialists Inc | 831 Wadsworth Blvd | Yes | Other | Inactive | No |
| 1c | Pine Cove Greenhouse | 845 Wadsworth Blvd | Yes | TankLeak, Tank | Inactive, Inactive | No |
| 1d | Turf Rental | 850 N Wadsworth Blvd | Yes | Tank | Active | No |
| 1e | Shamrock 4122 | 715 Wadsworth Blvd | Yes | TankLeak, Tank | Active, Active | Yes |
| 1f | 7-Eleven #13133 | 699 Wadsworth Blvd | Yes | TankLeak, Tank | Inactive, Inactive | No |
| 1g | Crosspoint Productions | 940 Wadsworth Blvd Ste 104 | Yes | Other | Inactive | No |
| 1h | Incident #490888 | 950 Wadsworth Blvd | Yes | Spill | Inactive | No |
| 1i | Silver & Gold Exchange | 999 Wadsworth Blvd | Yes | Other | Inactive | No |
| 2a | F.A. Heckendorf Inc | 7711 West 6Th Ave | No | Other | Inactive | No |

| Site Number (Appendix A) ¹ | Facility Name | Facility Address | Up-gradient or Adjacent to the Site | Database | Status | Potential to Impact Site? ² |
|---------------------------------------|-----------------------------|-----------------------------|--|---------------------------------|----------------------------------|---|
| 2b | Boonshow Gas | 495 Wadsworth Blvd | Yes | TankLeak, Tank | Active, Active | Yes |
| 3a | Reliable Car Care Center | 1080 Wadsworth Blvd | Yes | Other | Inactive | No |
| 3b | Diamond Shamrock #1104 | 7603 W 13Th Ave | Yes | TankLeak, Tank | Active, Active | Yes |
| 4a | Wal-Mart #2125 | 440 Wadsworth Blvd | Yes | TankLeak, Tank, Generator | Inactive, Active, Inactive | Yes |
| 4b | Merchants Oil Inc | 401 Wadsworth Blvd | Yes | TankLeak, Tank | Active, Active | Yes |
| 4c | Usa Auto Tech | 395 Wadsworth Blvd | Yes | TankLeak, Tank | Inactive, Active | Yes |
| 4d | Incident #117843 | 300 North Wadsworth Blvd | Yes | Spill, Other | Inactive, Inactive | No |
| 4e | 2Nd &Wadsworth | 2Nd &Wadsworth | No | TankLeak | Inactive | No |
| 4f | Leo Payne Pontiac Inc | 180 Wadsworth Boulevard | No | Other | Inactive | No |

| Site Number (Appendix A) ¹ | Facility Name | Facility Address | Up-gradient or Adjacent to the Site | Database | Status | Potential to Impact Site? ² |
|---------------------------------------|-----------------------------|-----------------------------|--|--------------------------|------------------------------------|--|
| 4g | Leo Payne Automotive | 170 Wadsworth Blvd | No | TankLeak, Tank, Other | Inactive, Inactive, Inactive | No |
| 4h | Boston Chicken | 150 Wadsworth Blvd | No | Tank | Inactive | No |
| 4i | U-Gas-Um A-B Petroleum | 105 Wadsworth Blvd | No | TankLeak, Tank | Inactive, Inactive | No |
| 4j | Safelite Auto Glass #521 | 100 Wadsworth Blvd | No | TankLeak, Tank | Inactive, Inactive | No |
| 4k | 1St & Wadsworth | 1St & Wadsworth | No | TankLeak | Inactive | No |
| 41 | Mountain Cleaners | 98 N Wadsworth Suite 101 | No | Generator | Inactive | No |
| 4m | Meadowlark Conoco | 99 Wadsworth Blvd | No | TankLeak, Tank | Active, Active | No |
| 5a | Lakewood Country Club | 6800 W 10Th Ave | No | TankLeak | Inactive | No |
| 5b | Lakewood Country Club | W 10Th Ave & Pierce St | No | TankLeak, Tank | Inactive, Active | No |
| 6a | Phillips 66 #13014 | 1401 Wadsworth Blvd | No | TankLeak, Tank | Inactive, Inactive | No |

| Site Number (Appendix A) ¹ | Facility Name | Facility Address | Up-gradient or Adjacent to the Site | Database | Status | Potential to Impact Site? ² |
|---------------------------------------|------------------------------------|--|--|----------------------------|------------------------------------|--|
| 6b | Precision Volkswagon Suzuki | 7895 W. 14Th Ave | No | Other | Inactive | No |
| 6c | Lakewood Sxs | 1465 Wadsworth Blvd | No | Tank | Active | No |
| 6d | Us West Communications | 1495 Wadsworth Blvd | No | Tank | Inactive | No |
| 6e | Colfax Octopus Car Wash Inc | 7490 W Colfax Ave | No | TankLeak, Tank | Active, Inactive | No |
| 6f | Vance Street Redevelopment Site | Ne Corner Of West Colfax And Wadsworth | No | SolidWaste | Active | No |
| 6g | Pinello Firing Range | 7700 W Colfax | No | SolidWaste, Tank, Other | Inactive, Inactive, Inactive | No |
| 6h | Pinello Firing Range | 7633 & 7700 W Colfax | No | SolidWaste | Active | No |
| 6i | Shortline Imports | 7800 W Colfax Ave | No | TankLeak, Tank, Other | Active, Inactive, Inactive | No |
| 6 <u>j</u> | Shell Oil | 7601 W Colfax | No | TankLeak, Tank | Active, Inactive | No |

| Site Number (Appendix A) ¹ | Facility Name | Facility Address | Up-gradient or Adjacent to the Site | Database | Status | Potential to Impact Site? ² |
|---------------------------------------|-----------------------------------|--|--|---|---|--|
| 6k | Walmart | 7455 W Colfax Ave | No | Tank, Generator | Active, Inactive | No |
| 61 | Pinello Firing Range | 7633 W Colfax | No | SolidWaste | Active | No |
| 6m | Kmart Auto Center #4101 | 7325 West Colfax Ave | No | CORRACT, TankLeak, Tank | Inactive, Inactive, Inactive | No |
| 6n | Cnb Asset Corporation | 7801 W Colfax | No | CORRACT, Tank | Inactive, Inactive | No |
| 60 | Interwest Auto | 7833 W Colfax Ave 7801 W Colfax Ave | No | TankLeak | Inactive | No |
| 6р | Lakewood Chrysler Plymouth | 7200 W Colfax | No | TSD, TankLeak, Tank, Generator | Active, Inactive, Inactive, Inactive | No |
| 6q | Duncan Buick | 7999 W Colfax | No | SolidWaste, TankLeak, Tank, Other | Active, Inactive, Inactive, Inactive | No |
| 6r | Merrill Axle And Wheel Service | 7800 West 16Th Ave | No | Generator | Inactive | No |
| 6s | 1655 Wadsworth | 1655 Wadsworth | No | TankLeak | Inactive | No |

| Site Number (Appendix A) ¹ | Facility Name | Facility Address | Up-gradient or Adjacent to the Site | Database | Status | Potential to Impact Site? ² |
|---------------------------------------|----------------------------------|------------------------|--|---------------------------------|--------------------------------|--|
| 6t | Wadsworth Moving Equipment | 1655 Wadsworth Blvd | No | TankLeak, Tank | Active, Inactive | No |
| 7a | E Dreiling Investments Co | 8000 W Colfax Ave | No | Tank | Inactive | No |
| 7b | Tom Repke | 8090 W Colfax Ave | No | Tank | Inactive | No |
| 7c | S S Autobody And Paint | 1555 Allison | No | Generator | Inactive | No |
| 7d | Roger Mauro Ferarri | 8190 W Colfax Ave | No | Other | Inactive | No |
| 7e | Jerry Roth Automotive Centers | 8195 W Colfax Ave | No | CORRACT, TankLeak, Tank | Active, Active, Inactive | No |
| 7f | Jerry Roth Chevrolet Inc | 8303 W Colfax Ave | No | TankLeak, Tank, Generator | Active, Inactive, Active | No |
| 7g | Bill Coxen Property | 8351 Colfax Ave | No | TankLeak, Tank | Inactive, Inactive | No |
| 7h | Kallays Truevalue Hardware | 1595 Carr St | No | TankLeak, Tank | Inactive, Active | No |
| 8a | Amoco Oil #2150 | 6990 W Colfax Ave | No | TankLeak, Tank | Active, Inactive | No |

| Site Number (Appendix A) ¹ | Facility Name | Facility Address | Up-gradient or Adjacent to the Site | Database | Status | Potential to Impact Site? ² |
|---------------------------------------|---------------------------------|-------------------------|--|---------------------------------|------------------------------------|---|
| 8b | Adam Ii Construction | 1475 Pierce | No | TankLeak, Tank | Inactive, Inactive | No |
| 8c | Texaco | 6800 W Colfax Ave | No | TankLeak, Tank | Inactive, Inactive | No |
| 8d | Jack Johnson Automotive | 6900 Lakewood Pl | No | TankLeak, Tank | Inactive, Inactive | No |
| 8e | Amc Cancer Research Center | 1600 Pierce St | No | TankLeak, Tank, Generator | Inactive, Inactive, Inactive | No |
| 8f | Wolfe Miller/Jersii Shop Ctr | 6469 W Colfax Ave | No | CORRACT | Active | No |
| 9 | American Scale | 8590 W 14Th Avenue | No | TankLeak, Tank | Active, Active | No |
| 10a | Tvn Conoco | 1690 Wadsworth Blvd | No | TankLeak, Tank | Active, Inactive | No |
| 10b | Roth Medical Inc Facility | 1841 Wadsworth Blvd | No | TankLeak, Tank | Inactive, Inactive | No |
| 11 | 10Th & Harlan | Address Not Reported | No | TSD | Inactive | No |

| Site Number (Appendix A) ¹ | Facility Name | Facility Address | Up-gradient or Adjacent to the Site | Database | Status | Potential to Impact Site? ² |
|---------------------------------------|-----------------|---|--|---|---|--|
| 12 | Artificial Fill | Between Harlan St & Fenton St; South Of 13Th Ave And C&S Rr, Hal | No | TSD | Active | No |
| 13 | Villa Cleaners | 7200 W Alameda Ave, Bldg #405 | No | CORRACT, TankLeak, Tank, Generator, Other | Active, Active, Inactive, Inactive | No |

Notes:

See Appendix B for definitions of acronyms, and Appendix A for Facility Number.

¹ Zero unmappable facilities were identified.

² Potential assessed is based on depth and direction of ground-water flow, distance from the project area, and Site visit.



Environmental Database Search

Subject Property

6th and Wadsworth
3rd to 13th and Yarrow to Vance
Lakewood, CO

Latitude: 39.729374 Longitude: -105.081300

Performed For: Pinyon Environmental

9600 West Jewell Ave. Ste. 7

Lakewood, CO 80232 Attn: Julia Auckland

Reference: 10751201.3300

Contents: Overview Map

Close-up Map

Executive Summary

mapped sites

unmapped sites

Detailed Findings

mapped sites

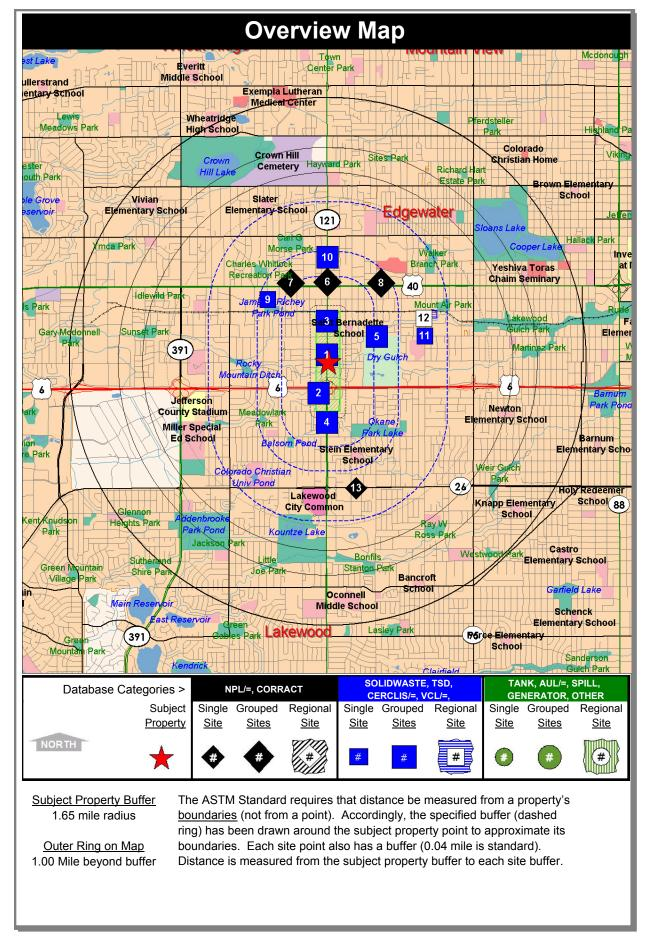
· unmapped sites

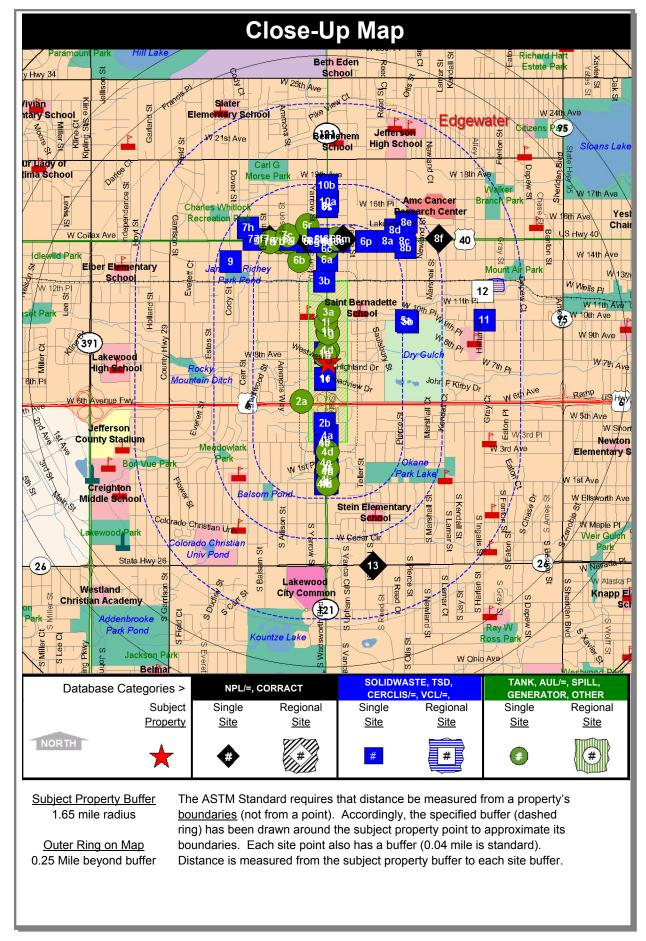
Database Sources

This report complies with the requirements of EPA's AAI Rule and ASTM's E 1527-05 Standard for the records review of standard sources in a Phase One Environmental Site Assessment.

Local Expertise and Service Satisfaction Guaranteed







| MAP SITE NAME | | | | | S | e | it | S | ed | p | ap | y - Ma | Executive Summary |
|---|---------------------|--------|----------|------|----------|----------|-----------|----------|------------|----------------|----------|-----------------|--|
| # SITE NAME ADDRESS Direction 1a JERRY ENGER PROPERTY 829 WADSWORTH BLVD 1c PINE COVE GREENHOUSE 845 WADSWORTH BLVD 1d TURE RENTAL 850 N WADSWORTH BLVD 1d TYPE LEVEN 19133 699 WADSWORTH BLVD 1d FLEEVEN 19133 699 WADSWORTH BLVD 1d GROSSPOINT PRODUCTIONS 940 WADSWORTH BLVD 5TE 1d SILVER & GOLD EXCHANGE 999 WADSWORTH BLVD 5TE 1d SILVER & GOLD EXCHANGE 999 WADSWORTH BLVD 2a FA HECKENDORF INC 711 WEST STAT AVE 2b BOONSHOW GAS 455 WADSWORTH BLVD 2a FA HECKENDORF INC 711 WEST STAT AVE 2b BOONSHOW GAS 455 WADSWORTH BLVD 2a FA HELABLE CAR CARE CENTER 1080 WADSWORTH BLVD 3b DIAMOND SHAMROCK 91104 76609 WADSWORTH BLVD 4d WAL-MART \$2125 440 WADSWORTH BLVD 4d WAL-MART \$2125 440 WADSWORTH BLVD 4d WAL-MART \$2126 440 WADSWORTH BLVD 4d USA AUTO TECH 395 WADSWORTH BLVD 4d USA AUTO TECH 395 WADSWORTH BLVD 4d INCIDENT \$117843 300 NORTH BLVD 4d INCIDENT \$117844 300 NORTH BLVD 4d INCIDENT \$117845 300 NORTH BLVD 4d I | 0.25 | 0.25 | 0.25 | 0.25 | | | | | | _ | _ | | |
| 10 | GENERATOR | SPILL | AUL/= | TANK | TANKLEAK | ACL/= | CERCLIS/= | TSD | SOLIDWASTE | CORRACT | =/JdN | (miles)* and | |
| 10 CONTACT OF CORRECTIONS SO AND AND SWORTH BLVD 10 TURE RENTAL 80 ON WADSWORTH BLVD 11 7-ELEVEN #13133 90 WADSWORTH BLVD 11 7-ELEVEN #13133 90 WADSWORTH BLVD 12 0 | | Т | | | | | | | | | | * * | 1a JERRY ENGER PROPERTY 829 WADSWORTH BLVD |
| 1. THE COVER CREATMONDS | 1 | 十 | 一 | | | | | | | | | * * | |
| 19 SHAMROCK 4122 | | oxdot | | • | | | | | | | | | |
| 17 - FLEEVER #13132 | ++ | 丰 | L | _ | | | | | | | | | |
| 1 | ++ | + | ⊢ | Ě | • | | | | | | | | |
| 11 INCIDENT #499888 950 WADSWORTH BLVD | + | + | ⊢ | • | - | | | | | | \vdash | | |
| 11 SILVER & GOLD EXCHANGE 999 WADSWORTH BLVD | - - | + | \vdash | | | | | | | | \vdash | * * | <u> </u> |
| 2a F.A. HECKENDORF INC 7711 WEST 6TH AVE 2b BONNSHOW AGS 495 WADSWORTH BLVD 3a RELIABLE CAR CARE CENTER 1808 WADSWORTH BLVD 3b DIAMOND SHAMROCK #1104 7603 W 13TH AVE 4b MARART #2125 440 WADSWORTH BLVD 4c USA AUTO TECH 395 WADSWORTH BLVD 4d USA AUTO TECH 395 WADSWORTH BLVD 4d USA AUTO TECH 395 WADSWORTH BLVD 4d INCIDENT #117843 300 NORTH WADSWORTH BL 4e 2ND &WADSWORTH 2ND &WADSWORTH BL 4e 2ND &WADSWORTH 2ND &WADSWORTH BL 4e 2ND &WADSWORTH 2ND &WADSWORTH BL 4d LEO PAYNE PONTIAC INC 180 WADSWORTH BLVD 4d LEO PAYNE AUTOMOTIVE 170 WADSWORTH BLVD 4d BOSTON CHICKEN 150 WADSWORTH BLVD 4d BOSTON CHICKEN 150 WADSWORTH BLVD 4d BOSTON CHICKEN 150 WADSWORTH BLVD 4d SAFELITE AUTO GLASS #521 100 WADSWORTH BLVD 4d MADSWORTH 15T 8 WADSWORTH BLVD 4d MADSWORTH CLUB 800 W 10TH AVE 8 PIERCE ST 4d MACWOOD COUNTRY CLUB 800 W 10TH AVE 8 PIERCE ST 5d LAKEWOOD COUNTRY CLUB 800 W 10TH AVE 8 PIERCE ST 5d LAKEWOOD SXS 1465 WADSWORTH BLVD 5d LAKEWOOD COHRYS CON RAWS 7490 W COLFAX AVE 5d LAKEWOOD COHRYS CON RAWS 7490 W COLFAX AVE 6d LYS WEST COMMUNICATIONS 1495 WADSWORTH BLVD 5d LAKEWOOD COHRYS SXS 1465 WADSWORTH BLVD 5d LAKEWOOD COHRYS SXS 1465 WADSWORTH BLVD 5d LAKEWOOD COHRYS SXS 1465 WADSWORTH BLVD 5d LAKEWOOD CHARY SXS 7490 W COLFAX AVE 5d LAKEWOOD COHRYS SXS 740 W COLFAX | ' • | サ | \vdash | | | | | | | \vdash | \vdash | * * | |
| 38 RELIABLE CAR CARC CENTER 1080 WADSWORTH BLVD 30 DIAMOND SHAMROCK #1104 7603 W 13TH AVE 40 WAL-MART #2125 440 WADSWORTH BLVD 40 MERCHANTS OIL INC 40 10 WADSWORTH BLVD 41 USA AUTO TECH 42 USA AUTO TECH 43 SWADSWORTH BLVD 44 INCIDENT #117843 300 NORTH WADSWORTH BL 46 2ND &WADSWORTH 2ND &WADSWORTH 2ND &WADSWORTH BL 47 LEO PAYNE PONTIAC INC 48 WADSWORTH BLVD 49 LEO PAYNE PONTIAC INC 49 LEO PAYNE AUTOMOTIVE 40 HB OSTON CHICKEN 41 USAS-UM AB PETROLEUM 40 ISOWADSWORTH BLVD 41 USAS-UM AB PETROLEUM 41 IO WADSWORTH BLVD 42 ISOWADSWORTH 43 WADSWORTH BLVD 44 IST & WADSWORTH 45 WADSWORTH BLVD 46 ISOWADSWORTH 47 WADSWORTH BLVD 48 IST & WADSWORTH BLVD 49 SAFELITE AUTO GLASS #521 100 WADSWORTH BLVD 40 SAFELITE AUTO GLASS #521 100 WADSWORTH BLVD 41 ISOWADSWORTH 42 WADSWORTH 43 WADSWORTH 44 IST & WADSWORTH 45 WADSWORTH 46 WADSWORTH SUITE 10 47 WADSWORTH 48 WADSWORTH 49 WADSWORTH SUITE 10 40 WADSWORTH BLVD 40 WADSWORTH BLVD 41 WADSWORTH SUITE 10 42 WADSWORTH 43 WADSWORTH 44 WADSWORTH 45 WADSWORTH 46 WADSWORTH SUITE 10 47 WADSWORTH SUITE 10 48 WADSWORTH 49 WADSWORTH SUITE 10 40 WADSWORTH SUITE 10 40 WADSWORTH SUITE 10 40 WADSWORTH SUITE 10 41 WADSWORTH SUITE 10 42 WADSWORTH SUITE 10 43 WADSWORTH SUITE 10 44 WADSWORTH SUITE 10 45 WADSWORTH SUITE 10 46 WADSWORTH SUITE 10 47 WADSWORTH SUITE 10 48 WADSWORTH SUITE 10 49 WADSWORTH SUITE 10 40 WADSWORTH SUITE 10 41 WADSWORTH SUITE 10 41 WADSWORTH SUITE 10 41 WADSWORTH SUITE 10 42 WADSWORTH SUITE 10 44 WADSWORTH SUITE 10 45 WADSWORTH SUITE 10 46 WADSWORTH SUITE 10 46 WADSWORTH SUITE 10 47 WADSWORTH SUITE 10 48 WADSWORTH SUITE 10 49 WADSWORTH SUITE 10 40 WADSWORTH SUITE 10 | 1 • | T | | | | | | | | | | * * | |
| 3D DIAMOND SHAMROCK #1104 7603 W 13TH AVE | | Ι | | • | | | | | | | | | 2b BOONSHOW GAS 495 WADSWORTH BLVD |
| 1 | • | 匚 | | | | | | | | | | | |
| ### WAL-WAR 1213 | $\bot\bot$ | ┸ | L | • | | | | | | | oxed | | |
| 40 USA AUTO TECH | | ╄ | ㄴ | | _ | | | | | | | | |
| 4d INCIDENT #117843 300 NORTH WADSWORTH BL | ++ | + | ⊢ | _ | _ | | | | | | | | |
| 4e 2ND &WADSWORTH 2ND &WADSWORTH | , | + | ⊢ | • | - | | | | | | \vdash | | |
| 4f LEO PAYNE PONTIAC INC 180 WADSWORTH BUUD . | ' " | ╇ | ┢ | | | | | | | | \vdash | * * | |
| 4g | | + | ┢ | | - | | | | | | H | * * | |
| 4 U-GAS-UM A-B PETROLEUM | | 1 | t | • | | | | | | | | * * | |
| ## 15 ## 10 ## | 1 1 * | \top | 一 | _ | _ | | | | | | | * * | 0 |
| 1 | | \top | | • | • | | | | | | | * * | 4i U-GAS-UM A-B PETROLEUM 105 WADSWORTH BLVD |
| 4II MOUNTAIN CLEANERS 98 N WADSWORTH SUITE 10* * * * * * * * * * | | | | • | | | | | | | | * * | 4j SAFELITE AUTO GLASS #521 100 WADSWORTH BLVD |
| 4m MEADOWLARK CONOCO 99 WADSWORTH BLVD * * * * * * * * * * * * * * * * * * * | $\perp \perp$ | | L | | | | | | | | | | |
| \$\frac{\text{5}}{\text{5}} \text{ LAKEWOOD COUNTRY CLUB } \text{6800 W 10TH AVE } \text{*} \ | • | ╄ | ㄴ | | | | | | | | | | |
| Sb LAKEWOOD COUNTRY CLUB W 10TH AVE & PIERCE ST | ++ | + | ⊢ | • | | | | | | | _ | | |
| 6a PHILLIPS 66 #13014 1401 WADSWORTH BLVD | ++ | + | ⊢ | _ | _ | | | | | _ | \vdash | | |
| 6b PRECISION VOLKSWAGON SU 7895 W. 14TH AVE 6c LAKEWOOD SXS 1466 WADSWORTH BLVD * * * * * * * * * * * * * * * * * * * | ++ | + | \vdash | | _ | | | | | | \vdash | * * | |
| 6c LAKEWOOD SXS 1465 WADSWORTH BLVD | | + | H | _ | - | | | | | | | * * | |
| 6e COLFAX OCTOPUS CAR WASH 7490 W COLFAX AVE 6f VANCE STREET REDEVELOPN NE CORNER OF WEST COLF; 6g PINELLO FIRING RANGE 7700 W COLFAX 6h PINELLO FIRING RANGE 7633 & 7700 W COLFAX 6i SHORTLINE IMPORTS 7800 W COLFAX AVE 6j SHELL OIL 7601 W COLFAX 6k WALMART 7455 W COLFAX AVE 75 PINELLO FIRING RANGE 7633 W COLFAX AVE 76 PINELLO FIRING RANGE 7633 W COLFAX AVE 77 PINELLO FIRING RANGE 7633 W COLFAX AVE 78 PINELO FIRING RANGE 7633 W COLFAX AVE 79 PINELO FIRING RANGE 7633 W COLFAX AVE 70 PINELO FIRING RANGE 7633 W COLFAX AVE 71 PINELO FIRING RANGE 7633 W COLFAX AVE 72 PINELO FIRING RANGE 7700 W COLFAX AVE 73 PINELO FIRING RANGE 7700 W COLFAX AVE 74 PINELO FIRING RANGE 7700 W COLFAX AVE 75 PINELO FIRING RANGE 7700 W COLFAX AVE 76 PINELO FIRING RANGE 7700 W COLFAX AVE 77 PINELO FIRING RANGE 7700 W COLFAX AVE 78 PINELO FIRING RANGE 7700 W COLFAX AVE 79 PINELO FIRING RANGE 7700 W COLFAX AVE 70 PINELO FIRING RANGE 7700 W COLFAX AVE 70 PINELO FIRING RANGE 7700 W COLFAX AVE 71 PINELO FIRING RANGE 7700 W COLFAX AVE 72 PINELO FIRING RANGE 7700 W COLFAX AVE 73 PINELO FIRING RANGE 7700 W COLFAX AVE 74 PINELO FIRING RANGE 7700 W COLFAX AVE 75 PINELO FIRING RANGE 7700 W COLFAX AVE 76 PINELO FIRING RANGE 7700 W COLFAX AVE 77 PINELO FIRING RANGE 7700 W COLFAX A | ╁ | \top | ┢ | • | | | | | | | | * * | |
| 6 VANCE STREET REDEVELOPN NE CORNER OF WEST COLF; 6 VANCE STREET REDEVELOPN NE CORNER OF WEST COLF; 6 PINELLO FIRING RANGE 7700 W COLFAX 6 PINELLO FIRING RANGE 7633 & 7700 W COLFAX 6 SHORTLINE IMPORTS 7800 W COLFAX AVE 6 SHELL OIL 7601 W COLFAX 7 SHELL OIL 7601 W COLFAX 7 SHELL OIL 7601 W COLFAX 8 SHELL OIL 7601 W COLFAX 9 SHELL AND COLFAX AVE 7801 W 9 SHELL AND WHEEL SE 7800 W COLFAX 9 SHELL AND W SHELL SE 9 SHELL | + | \top | | • | | | | | | | | * * | 6d US WEST COMMUNICATIONS 1495 WADSWORTH BLVD |
| 6g PINELLO FIRING RANGE 7700 W COLFAX * * * 6h PINELLO FIRING RANGE 7633 & 7700 W COLFAX * * * 6i SHORTLINE IMPORTS 7800 W COLFAX AVE * * 6j SHELL OIL 7601 W COLFAX * * 6k WALMART 7455 W COLFAX AVE * * 6l PINELLO FIRING RANGE 7633 W COLFAX * * * 6m KMART AUTO CENTER #4101 7325 WEST COLFAX AVE * * * 6n CNB ASSET CORPORATION 7801 W COLFAX * * * 6n INTERWEST AUTO 7833 W COLFAX * * * 6p LAKEWOOD CHRYSLER PLYMI 7200 W COLFAX * * * 6q DUNCAN BUICK 7999 W COLFAX * * * 6r MERRILL AXLE AND WHEEL SE 7800 WEST 16TH AVE * * * 6s 1655 WADSWORTH 1655 WADSWORTH BLVD * * 7a E DREILING INVESTMENTS CC 8000 W COLFAX AVE * * 7b TOM REPKE 8090 W COLFAX AVE * * 7c S S AUTOBODY AND PAINT 1555 ALLISON * * | | | | • | | | | | | | | * * | 6e COLFAX OCTOPUS CAR WASH 7490 W COLFAX AVE |
| 6h PINELLO FIRING RANGE 7633 & 7700 W COLFAX * * * * | | | | | | | | | | | | | |
| 6i SHORTLINE IMPORTS 7800 W COLFAX AVE | <u> </u> | ┷ | L | • | | | | | | | | | 0 |
| 6j SHELL OIL 7601 W COLFAX * * * | ++ | + | \vdash | Ļ | Щ | | | | Н | Щ | \vdash | | |
| 6k WALMART 7455 W COLFAX AVE * * * 6l PINELLO FIRING RANGE 7633 W COLFAX * * * 6m KMART AUTO CENTER #4101 7325 WEST COLFAX AVE * * * 6n CNB ASSET CORPORATION 7801 W COLFAX * * * 6o INTERWEST AUTO 7833 W COLFAX AVE 7801 W * * 6p LAKEWOOD CHRYSLER PLYM; 7200 W COLFAX * * * 6q DUNCAN BUICK 7999 W COLFAX * * * 6r MERRILL AXLE AND WHEEL SE 7800 WEST 16TH AVE * * 6s 1655 WADSWORTH 1655 WADSWORTH * * 6t WADSWORTH MOVING EQUIPI 1655 WADSWORTH BLVD * * 7a E DREILING INVESTMENTS CC 8000 W COLFAX AVE * * 7b TOM REPKE 8090 W COLFAX AVE * * 7c S S AUTOBODY AND PAINT 1555 ALLISON * * 7e JERRY ROTH AUTOMOTIVE CE 8195 W COLFAX AVE * * | • | + | \vdash | | | \vdash | | \vdash | \vdash | $\vdash\vdash$ | \vdash | | |
| 6I PINELLO FIRING RANGE 7633 W COLFAX | | + | \vdash | _ | - | | | \vdash | \vdash | \vdash | \vdash | | • |
| 6m KMART AUTO CENTER #4101 7325 WEST COLFAX AVE * * ● ■ ● ● ● ■ ● ■ <td>+*+</td> <td>+</td> <td>\vdash</td> <td>┢</td> <td>Н</td> <td></td> <td></td> <td></td> <td></td> <td>H</td> <td></td> <td></td> <td></td> | +*+ | + | \vdash | ┢ | Н | | | | | H | | | |
| 6n CNB ASSET CORPORATION 7801 W COLFAX | ++ | T | Г | • | | | | | | • | | * * | |
| 6p LAKEWOOD CHRYSLER PLYM 7200 W COLFAX | | 工 | | _ | | | | | | | | * * | |
| 6q DUNCAN BUICK 7999 W COLFAX * * * ■ ■ ● 6r MERRILL AXLE AND WHEEL SE 7800 WEST 16TH AVE * * * ■ ■ ● 6s 1655 WADSWORTH 1655 WADSWORTH * * * ■ ● 6t WADSWORTH MOVING EQUIPI 1655 WADSWORTH BLVD * * ■ ● < ■ | | oxdot | | | | | | | | | | | |
| 6r MERRILL AXLE AND WHEEL SE 7800 WEST 16TH AVE 6s 1655 WADSWORTH 1655 WADSWORTH * * 6t WADSWORTH MOVING EQUIPI 1655 WADSWORTH BLVD * * 7a E DREILING INVESTMENTS CC 8000 W COLFAX AVE * * 7b TOM REPKE 8090 W COLFAX AVE * * 7c S S AUTOBODY AND PAINT 1555 ALLISON * * 7d ROGER MAURO FERARRI 8190 W COLFAX AVE * * 7e JERRY ROTH AUTOMOTIVE CE 8195 W COLFAX AVE * * | • | 匚 | oxdot | • | - | | | | ♦ | | oxdot | | ' |
| 6s 1655 WADSWORTH 1655 WADSWORTH | <u> </u> | ₩ | \vdash | • | | | | | | | \vdash | | ' |
| 6t WADSWORTH MOVING EQUIPI 1655 WADSWORTH BLVD | | + | \vdash | | | | | | \vdash | Щ | \vdash | | |
| 7a E DREILING INVESTMENTS CC 8000 W COLFAX AVE * * * 7b TOM REPKE 8090 W COLFAX AVE * * * 7c S S AUTOBODY AND PAINT 1555 ALLISON * * 7d ROGER MAURO FERARRI 8190 W COLFAX AVE * * 7e JERRY ROTH AUTOMOTIVE CE 8195 W COLFAX AVE * * * ◆ | ++ | + | \vdash | | | \vdash | | \vdash | \vdash | $\vdash\vdash$ | \vdash | | |
| 7b TOM REPKE 8090 W COLFAX AVE * * * 7c S S AUTOBODY AND PAINT 1555 ALLISON * * * 7d ROGER MAURO FERARRI 8190 W COLFAX AVE * * 7e JERRY ROTH AUTOMOTIVE CE 8195 W COLFAX AVE * * * | ++ | + | \vdash | | - | | | | \vdash | \vdash | \vdash | | |
| 7c S S AUTOBODY AND PAINT 1555 ALLISON * * 7d ROGER MAURO FERARRI 8190 W COLFAX AVE * * 7e JERRY ROTH AUTOMOTIVE CE 8195 W COLFAX AVE * * ◆ | ++ | + | \vdash | | | | | | \vdash | \vdash | \vdash | | |
| 7d ROGER MACROTE ENARM ST90 W COLFAX AVE 7e JERRY ROTH AUTOMOTIVE CE 8195 W COLFAX AVE * * ★ ■ < | • | \top | \vdash | Ť | | | | | | | | * * | |
| 76 SERVING THE STORY OF SERVING | • | I | | | | | | | | | | * * | 7d ROGER MAURO FERARRI 8190 W COLFAX AVE |
| 7f JERRY ROTH CHEVROLET INC 8303 W COLFAX AVE * * | | oxdot | | < | | | | | | ♦ | | | 7e JERRY ROTH AUTOMOTIVE CE 8195 W COLFAX AVE |
| | < | 匚 | oxdot | ٧ | | | | | | | | | |
| 7g BILL COXEN PROPERTY 8351 COLFAX AVE * * | $\perp \perp \perp$ | 丄 | 乚 | < | | | | | | | | * * | 7g BILL COXEN PROPERTY 8351 COLFAX AVE |

| | Executive | Summary - N | /lappe | ed | S | ito | 98 | ; (| C | OI | nt. |) | | | |
|----------|-------------------------------|--------------------------|--|----------|----------|------------|------|-----------|-------|----------|----------|-------|-------|-----------|-----------|
| | | Search Distance | (miles) > | 1.00 | 1.00 | 1.00 | 0.50 | 0.50 | 0.50 | 0.50 | 0.25 | 0.25 | 0.25 | 0.25 | 0.25 |
| MAP # | SITE NAME | ADDRESS | Distance (miles)* and Direction | =/TAN | CORRACT | SOLIDWASTE | TSD | CERCLIS/= | ACL/= | TANKLEAK | TANK | AUL/= | SPILL | GENERATOR | OTHER |
| 7h | KALLAYS TRUEVALUE HARDW | 1595 CARR ST | * * | | | | | | | | < | | | | |
| 8a | AMOCO OIL #2150 | 6990 W COLFAX AVE | * * | \vdash | Н | | | | Н | = | <u>`</u> | | Н | | \exists |
| 8b | ADAM II CONSTRUCTION | 1475 PIERCE | * * | \vdash | | | | | П | _ | < | | П | | \neg |
| 8c | TEXACO | 6800 W COLFAX AVE | * * | | П | | | | | | < | | П | | \Box |
| 8d | JACK JOHNSON AUTOMOTIVE | 6900 LAKEWOOD PL | * * | | | | | | | | < | | | | П |
| 8e | AMC CANCER RESEARCH CEN | 1600 PIERCE ST | * * | | | | | | | | < | | | < | П |
| 8f | WOLFE MILLER/JCRSII SHOP (| 6469 W COLFAX AVE | * * | | • | | | | | | | | | | П |
| 9 | AMERICAN SCALE | 8590 W 14TH AVENUE | * * | | | | | | | | ' | | | | П |
| 10a | TVN CONOCO | 1690 WADSWORTH BLVD | * * | | | | | | | | < | | | | |
| 10b | ROTH MEDICAL INC FACILITY | 1841 WADSWORTH BLVD | * * | | | | | | | | < | | | | |
| 11 | 10TH & HARLAN | ADDRESS NOT REPORTED | * * | | | ♦ | | | | | | | | | |
| 12 | ARTIFICIAL FILL | BETWEEN HARLAN ST & FEN | * * | | | ♦ | | | | | | | | | |
| 13 | VILLA CLEANERS | 7200 W ALAMEDA AVE, BLDG | * * | | ♦ | | | | | < | < | | | < | < |
| | 68 Sites Within 0 - 1/4 mile | 12 | 21 Findings > | 0 | 5 | 3 | 0 | 0 | 5 | 39 | 43 | 0 | 2 | 9 | 15 |
| | 0 Sites Within 1/4 - 1/2 mile | | 0 Findings > | 0 | 0 | 0 | 0 | 0 | 0 | 0 | 0 | 0 | 0 | 0 | 0 |
| | 0 Sites Within 1/2 - 1 mile | | 0 Findings > | 0 | 0 | 0 | 0 | 0 | 0 | 0 | 0 | 0 | 0 | 0 | 0 |
| | 68 SITES TOTAL | 121 FINDIN | IGS TOTAL > | 0 | 5 | 3 | 0 | 0 | 5 | 39 | 43 | 0 | 2 | 9 | 15 |

- * Distances and directions are approximate and should be confirmed during the site visit. Although Satisfi uses the best and most current digital street maps available, mapping by address is not an exact science. Sites are seldom mapped right at their centroids, and the buffers used to approximate their boundaries are inherently imprecise. If any site buffer (0.04 mile radius) overlaps the subject property buffer (see map), distance and direction are not reported. If the location of a site is off by a city block or more, a revised map can be requested at no charge.
- Tagalong findings are included to provide additional details. For instance, if a Tank Leak is found beyond the search distance for Tanks, the corresponding Tank listing is reported anyway in order to to add useful information about the tank contents, age, etc.

| Category | Description |
|------------|--|
| NPL/= | Federal National Priority List Superfund site list |
| u | State- and Tribal-equivalent NPL |
| CORRACTS | Federal RCRA Corrective Action facilities list |
| TSD | Federal RCRA Treatment, Storage or Disposal facilities list |
| CERCLIS/= | Federal CERCLIS list |
| u | Federal Delisted NPL site list |
| u | Federal CERCLIS NFRAP site list |
| u | State- and Tribal-equivalent CERCLIS |
| VCL/= | State and tribal voluntary cleanup list sites |
| ű | State and tribal Brownfield sites |
| SolidWaste | State and tribal landfill and/or solid waste disposal site lists |
| u | Local Lists of Landfill/Solid Waste Disposal Sites |
| TankLeak | State and tribal leaking storage tank lists |

| Tank Generator | State and tribal registered storage tank lists Federal RCRA generators list |
|-----------------------------------|--|
| Spill | Federal ERNS list |
| AUL/= | Federal institutional control/ engineering control registries State and tribal institutional control/engineering control registries |
| Other | RCRA-listed sites that are not CORRACTS, TSD or generators |
| | |
| The specific d Additional info | atabase for each finding (e.g., CERCLIS vs. NFRAP) is identified in the Detailed Findings. rmation on each database is presented in the Database Sources section. |
| | |
| | |
| | |
| | |
| | |
| | |
| | |
| | |
| | |
| | |
| | |
| | |
| | |
| | |
| | |
| | |
| | |
| | |
| | |
| | |
| | |
| | |
| | |
| | |
| | |
| | |
| | |
| | |
| | |
| | |
| | |
| | |
| | |
| | |
| | |
| | |
| | |
| | |
| | |
| | |
| | |
| | |
| | |

Unmapped Sites

THESE SITES WITHOUT GOOD ADDRESSES DO NOT NEED TO BE TRACKED DOWN. The ASTM Standard says in Section 8.1.4.3, "Listings in publicly available records which do not have adequate address information to be located geographically are not generally practically reviewable." The only reason for reporting these sites is on the slight possibility that their location might be revealed during the site visit, historical research, through personal knowledge, etc. Each site has some detail (e.g., city, county) in common with the subject property. Please review the Detailed Findings for any additional details that might indicate a site is close enough and significant enough to impact the subject property. If a location can be firmly identified, please call Satisfi and a revised report will be issued accordingly.

THE PHASE ONE REPORT DOES NOT NEED TO DISCUSS EACH OF THESE SITES. The ASTM Standard specifically says in section 8.1.9, "the environmental professional may make statements applicable to multiple sites (for example, a statement to the effect that none of the sites listed is likely to have a negative impact on the property except ...)".

| SITE NAME | ADDRESS | | | | | | | | | | | | | |
|-----------|------------|--------------------|---|---|---|---|---|---|---|---|---|---|---|---|
| 0.12.0.00 | 7.22.1.200 | | | | | | | | | | | | | |
| | | | | | | | | | | | | | | |
| | | | | | | | | | | | | | | |
| | | 0 TOTAL FINDINGS > | 0 | 0 | 0 | 0 | 0 | 0 | 0 | 0 | 0 | 0 | 0 | 0 |
| | | 0 TOTAL THE HOUSE | • | • | | Ü | • | ŭ | | Ů | | | Ů | Ů |

Limitation of Liability: Please note that the accuracy of public records cannot be guaranteed, nor can this search of those records. No warranty is made or implied regarding this report. By reviewing this report, the reader agrees to assume all related risk and to release Satisfi from liability for any damages. However, if this report is not satisfactory for any reason, a full refund will be issued.

. All rights reserved. The client named on the front page, and their client(s) and subcontractor(s), may make and distribute as many copies as necessary in the course of a transaction involving the subject property. Any other reproduction, distribution or use is prohibited.

Detailed Findings - Mapped Sites JERRY ENGER PROPERTY 1a 829 WADSWORTH BLVD, LAKEWOOD, CO 80215 ~0.00 mile See RCRIS Activity below - Source 145/ RCRIS Other Satisfi ID: 00145-0007174 RCRA Handler ID: COR000003442 JERRY ENGER 829 WADSWORTH BLVD, LAKEWOOD, CO 80215 Contact: 3032340384 JERRY ENGER Owner: RCRIS Activity: 20-DEC-1995 - Not a Generator RCRIS Violations: None **CORVETTE SPECIALISTS INC** Map # ▶ 1b ~0.00 mile 831 WADSWORTH BLVD, LAKEWOOD, CO 802156084 See RCRIS Activity below - Source 145/ RCRIS Other Satisfi ID: 00145-0000226 RCRA Handler ID: CO0000117937 Contact: LEE SHOWALTER 831 WADSWORTH BLVD, LAKEWOOD, CO 802156084 3032340447 CORVETTE SPECIALISTS INC Owner: RCRIS Activity: 04-FEB-1994 - Conditionally Exempt Generator Activity RCRIS Activity: 10-JAN-2007 - Not a Generator RCRIS Violations: PINE COVE GREENHOUSE Map # ▶ 1c 845 WADSWORTH BLVD, LAKEWOOD, CO, 80215 ~0.00 mile Registered Tank - Source 139/ TANKS TANK Satisfi ID: 00139-0012266 Facility ID: 12802 17232 - PINE COVE GREENHOUSE, 845 WADSWORTH BLVD, LAKEWOOD, Owner: CO, 80215 Tank Details: No Tanks Reported PINE COVE GREENHOUSE Map # ▶ 1c 845 WADSWORTH BLVD, LAKEWOOD, 80215 ~0.00 mile Tank Leak - Source 140/ Tank Leaks TANKLEAK Satisfi ID: 00140-0002731 2932 Event ID: Date Reported: 3/6/92 File Status: Closed TURF RENTAL Map # ▶ 1d 850 N WADSWORTH BLVD, LAKEWOOD, CO, 80215 ~0.00 mile TANK Registered Tank - Source 139/ TANKS Satisfi ID: 00139-0016181 Facility ID: 17149 19523 - LPG UNKNOWN OWNER, DIVISION OF OIL & PUBLIC SAFETY, Owner: DENVER, CO, 80202 Tank Details: 17149-1 1000 gal. LPG Contents: LPG Status: OPEN

Detailed Findings - Mapped Sites (Cont.) **DIAMOND SHAMROCK 4122** 1e 715 WADSWORTH BLVD, LAKEWOOD, CO, 80215 ~0.00 mile TANK Registered Tank - Source 139/ TANKS Satisfi ID: 00139-0009541 Facility ID: 9806 Owner: 20652 - VALERO DIAMOND METRO INC, ONE VALERO WAY PO BOX 696000, SAN ANTONIO, TX, 78269 9806-1 8000 gal. UST Contents: 1 - Unleaded Regular (RUL) Status: CLOSED Tank Details: Tank Details: 9806-2 8000 gal. UST Contents: 2 - Unleaded Mid-Grade (MUL) Status: CLOSED Tank Details: 9806-3 8000 gal. UST Contents: 3 - Unleaded Premium (PUL) Status: CLOSED Tank Details: 9806-4 8000 gal. UST Contents: 4 - Diesel Status: CLOSED Tank Details: 9806-5 15141 gal. UST Contents: 1 - Unleaded Regular (RUL) Status: OPEN Tank Details: 9806-6 12099 gal. UST Contents: 3 - Unleaded Premium (PUL) Status: OPEN Tank Details: 9806-7 10086 gal. UST Contents: 4 - Diesel Status: OPEN SHAMROCK 4122 Map # ▶ 1e ~0.00 mile 715 WADSWORTH BLVD, LAKEWOOD, 80215 Tank Leak - Source 140/ Tank Leaks **TANKLEAK** Satisfi ID: 00140-0007105 Event ID: 7928 Date Reported: 11/24/99 File Status: Open **DIAMOND SHAMROCK 4122** Map # ▶ 1e 715 WADSWORTH BLVD, LAKEWOOD, 80215 ~0.00 mile Tank Leak - Source 140/ Tank Leaks **TANKLEAK** Satisfi ID: 00140-0008837 Event ID: 10133 Date Reported: 6/29/06 File Status: Closed 7-FI EVEN #13133 Map # ▶ 1f 699 WADSWORTH BLVD, LAKEWOOD, CO, 80215 ~0.00 mile Registered Tank - Source 139/ TANKS TANK Satisfi ID: 00139-0008906 Facility ID: 9161 Owner: 5230 - 7-ELEVEN INC - ATTN GASOLINE ACCOUNTING, PO BOX 711, DALLAS TX 75221 Tank Details: 9161-1 8000 gal. UST Contents: Gasoline Status: CLOSED Tank Details: 9161-2 10000 gal. UST Contents: Gasoline Status: CLOSED Tank Details: 9161-3 10000 gal. UST Contents: Gasoline Status: CLOSED 7-ELEVEN #13133 Map # ▶ 1f 699 WADSWORTH BLVD, LAKEWOOD, 80215 ~0.00 mile Tank Leak - Source 140/ Tank Leaks TANKLEAK Satisfi ID: 00140-0006078 Event ID: 6598

Detailed Findings - Mapped Sites (Cont.) (Cont.) 1f Date Reported: 6/4/98 File Status: Closed CROSSPOINT PRODUCTIONS Map # ▶ **1g** 940 WADSWORTH BLVD STE 104, DENVER, CO 802156048 ~0.00 mile See RCRIS Activity below - Source 145/ RCRIS Other Satisfi ID: 00145-0003939 RCRA Handler ID: COD981549165 Contact: VERNON STELZER 940 WADSWORTH BLVD STE 104, DENVER, CO 802156048 3032329572 Owner: FRICKEY NORTON C RCRIS Activity: 12-MAY-1987 - Small Quantity Generator Activity RCRIS Activity: 03-NOV-2000 - Not a Generator **RCRIS Violations:** None INCIDENT #490888 Map # ▶ 1h 950 WADSWORTH BLVD, LAKEWOOD, CO ~0.00 mile Emergency Response Notification System (ERNS) - Source 135/ ERNS Spill Satisfi ID: 00135-0002694 NRC Report #: 490888 Incident Date: 7/11/99 Material || Quantity: UNKNOWN MATERIAL || 0 UNKNOWN AMOUNT Full Report Link: www.nrc.uscg.mil/reports/rwservlet?standard_web+inc_seq=490888 SILVER & GOLD EXCHANGE Map # ▶ 1i 999 WADSWORTH BLVD, LAKEWOOD, CO 80215 ~0.00 mile Non-notifier (suspected of operating without prope - Source 145/ RCRIS Other Satisfi ID: 00145-0002447 RCRA Handler ID: COD109076794 Other Categories: Non-Notifier (suspected of operating without proper authority) RCRIS Activity: 08-NOV-2002 - Non-Notifier (suspected of operating without proper authority) RCRIS Activity: 08-NOV-2002 - Not a Generator **RCRIS Violations:** None F.A. HECKENDORF INC Map # ▶ 2a 7711 WEST 6TH AVE, LAKEWOOD, CO 80215 ~0.00 mile See RCRIS Activity below - Source 145/ RCRIS Other Satisfi ID: 00145-0006196 RCRA Handler ID: COD983792433 Contact: DOUG BAKER C.S. #27 BOX 910, LAKEWOOD, CO 80215 3032327866 F.A. HECKENDORF JR. Owner: RCRIS Activity: 12-MAY-1992 - Conditionally Exempt Generator Activity RCRIS Activity: 09-JAN-2007 - Not a Generator RCRIS Violations: None

Detailed Findings - Mapped Sites (Cont.) CIRCLE S MINI MART Map # ▶ 2b 495 WADSWORTH BLVD, LAKEWOOD, CO, 80226 ~0.00 mile TANK Registered Tank - Source 139/ TANKS Satisfi ID: 00139-0006833 Facility ID: 6976 Owner: 352 - SUNRISE INTERNATIONAL INC, 495 WADSWORTH BLVD, LAKEWOOD, CO, 80226 Tank Details: 6976-1 6000 gal. UST Contents: 1 - Unleaded Regular (RUL) Status: CLOSED Tank Details: 6976-2 6000 gal. UST Contents: 1 - Unleaded Regular (RUL) Status: CLOSED Tank Details: 6976-3 6000 gal. UST Contents: 3 - Unleaded Premium (PUL) Status: CLOSED Tank Details: 6976-4 6000 gal. UST Contents: 3 - Unleaded Premium (PUL) Status: **CLOSED** Tank Details: 6976-5 4000 gal. UST Contents: 6 - Used Oil (Waste Oil) Status: CLOSED Tank Details: 6976-6 12000 gal. UST Contents: 8 - Diesel/Gas (Multi-Comp) Status: OPEN Tank Details: 6976-7 12000 gal. UST Contents: 1 - Unleaded Regular (RUL) Status: OPEN BOONSHOW GAS Map # ▶ 2b ~0.00 mile 495 WADSWORTH BLVD, LAKEWOOD, 80226 Tank Leak - Source 140/ Tank Leaks **TANKLEAK** 00140-0007684 Satisfi ID: Event ID: 8772 Date Reported: 10/22/01 **LUST Trust** File Status: RELIABLE CAR CARE CENTER Map # ▶ 3a 1080 WADSWORTH BLVD, LAKEWOOD, CO 80215 ~0.00 mile See RCRIS Activity below - Source 145/ RCRIS Other Satisfi ID: 00145-0005211 RCRA Handler ID: COD983778515 Contact: STAN MCFADDEN 12183 W STANFORD DR, MORRISON, CO 80465 3039792109 Owner: CUSTER LEONARD G. RCRIS Activity: 15-NOV-1994 - Not a Generator RCRIS Violations: None Map # ▶ **WESTERN CONVENIENCE #111** 3b 7603 W 13TH AVE, LAKEWOOD, CO, 80215 ~0.00 mile Registered Tank - Source 139/ TANKS TANK Satisfi ID: 00139-0003970 Facility ID: 4090 Owner: 7544 - WESTERN CONVENIENCE STORES, 6746 S REVERE PKWY STE 125, ENGLEWOOD, CO, 80112 Tank Details: 4090-1 8000 gal. UST Contents: Gasoline Status: CLOSED Tank Details: 4090-2 8000 gal. UST Contents: Gasoline Status: CLOSED Tank Details: 4090-3 8000 gal. UST Contents: Gasoline Status: CLOSED Tank Details: 4090-4 20000 gal. UST Contents: 1 - Unleaded Regular (RUL) Status: OPEN Tank Details: 4090-5 12000 gal. UST Contents: 3 - Unleaded Premium (PUL) Status: OPEN

Detailed Findings - Mapped Sites (Cont.) DIAMOND SHAMROCK #1104 3b 7603 W 13TH AVE, LAKEWOOD, 80215 ~0.00 mile TANKLEAK Tank Leak - Source 140/ Tank Leaks Satisfi ID: 00140-0005332 Event ID: 5708 Date Reported: 4/10/95 File Status: Closed **DIAMOND SHAMROCK #1104** Map # ▶ 3b 7603 W 13TH AVE, LAKEWOOD, 80215 ~0.00 mile Tank Leak - Source 140/ Tank Leaks **TANKLEAK** Satisfi ID: 00140-0007030 Event ID: 10/18/99 Date Reported: File Status: Open WAL-MART STORE #2125 Map # ▶ 4a 440 WADSWORTH BLVD, LAKEWOOD, CO, 80226 ~0.00 mile Registered Tank - Source 139/ TANKS TANK Satisfi ID: 00139-0007749 Facility ID: 7975 6111 - WAL-MART STORES INC, 702 SW 8TH ST, BENTONVILLE, AR, Owner: Tank Details: 7975-1 550 gal. UST Contents: Z Unknown Status: CLOSED Tank Details: 7975-2 800 gal. AST Contents: 6 - Used Oil (Waste Oil) Status: OPEN WAL-MART #2125 Map # ▶ 4a ~0.00 mile 440 WADSWORTH BLVD, LAKEWOOD, CO, 80228 TANK Registered Tank - Source 139/ TANKS Satisfi ID: 00139-0013186 Facility ID: 13905 6111 - WAL-MART STORES INC, 702 SW 8TH ST, BENTONVILLE, AR, Owner: 72716 Tank Details: 13905-1 800 gal. AST Contents: 6 - Used Oil (Waste Oil) Status: OPEN WAL-MART #2125 Map # ▶ 4a 440 WADSWORTH BLVD, LAKEWOOD, 80228 ~0.00 mile Tank Leak - Source 140/ Tank Leaks TANKLEAK 00140-0002453 Satisfi ID: Event ID: 2640 Date Reported: 7/1/97 File Status: Closed **WAL-MART SUPERCENTER #4284** Map # ▶ 4a 440 WADSWORTH BLVD, LAKEWOOD, CO 80226 ~0.00 mile Conditionally Exempt Small Quantity Generator - Source 145/ RCRIS Generator Satisfi ID: 00145-0009185

Detailed Findings - Mapped Sites (Cont.) (Cont.) 4a RCRA Handler ID: COR000214270 EPA Facility ID: Contact: PAULINE LASISTER S W 8TH ST, BENTONVILLE, AZ 72716-0500 4792042055 Owner: WAL-MART STORES, INC WAL-MART STORES, INC. Operator: RCRIS Activity: 01-SEP-2006 - Conditionally Exempt Generator Activity **RCRIS Violations:** MERCHANTS OIL CO Map # ▶ 4b 401 WADSWORTH BLVD, LAKEWOOD, CO, 80226 ~0.00 mile Registered Tank - Source 139/ TANKS TANK Satisfi ID: 00139-0010703 Facility ID: 11018 Owner: 3630 - MERCHANTS OIL INC, 7268 S TUCSON WY, ENGLEWOOD, CO, 80112 Tank Details: 11018-1 4000 gal. UST Contents: 1 - Unleaded Regular (RUL) Status: OPEN Tank Details: 11018-2 3000 gal. UST Contents: 2 - Unleaded Mid-Grade (MUL) Status: OPEN Tank Details: 11018-3 3000 gal. UST Contents: 3 - Unleaded Premium (PUL) Status: OPEN Tank Details: 11018-4 300 gal. UST Contents: 6 - Used Oil (Waste Oil) Status: CLOSED MERCHANTS OIL INC Map # ▶ 4b 401 WADSWORTH BLVD, LAKEWOOD, 80226 ~0.00 mile Tank Leak - Source 140/ Tank Leaks **TANKLEAK** 00140-0001062 Satisfi ID: Event ID: 1145 Date Reported: 7/13/95 File Status: Closed **BRADLEY #84** Map # ▶ 4b ~0.00 mile 401 WADSWORTH BLVD, LAKEWOOD, 80226 Tank Leak - Source 140/ Tank Leaks **TANKLEAK** Satisfi ID: 00140-0007008 Event ID: 7782 Date Reported: 9/24/99 File Status: Open **GREASE MONKEY #734** Map # ▶ 4c 395 WADSWORTH BLVD, LAKEWOOD, CO, 80226 ~0.00 mile Registered Tank - Source 139/ TANKS TANK Satisfi ID: 00139-0013433 Facility ID: 14182 20182 - ZAMORA QUICK LUBE LLC, 2761 W 40TH AVE, DENVER, CO, 80211 Owner: Tank Details: 14182-1 1000 gal. UST Contents: 6 - Used Oil (Waste Oil) Status: CLOSED Tank Details: 14182-2 1000 gal. AST Contents: 6 - Used Oil (Waste Oil) Status: OPEN Tank Details: 14182-3 1000 gal. AST Contents: 7 - Lube Oil Status: OPEN

Detailed Findings - Mapped Sites (Cont.) Map # ▶ USA AUTO TECH 4c 395 WADSWORTH BLVD, LAKEWOOD, 80226 ~0.00 mile TANKLEAK Tank Leak - Source 140/ Tank Leaks Satisfi ID: 00140-0006029 Event ID: 6546 Date Reported: 5/12/98 File Status: Closed **INCIDENT #117843** Map # ▶ 4d 300 NORTH WADSWORTH BLVD, LAKEWOOD, CO ~0.00 mile Spill Emergency Response Notification System (ERNS) - Source 135/ ERNS Satisfi ID: 00135-0001029 NRC Report #: 117843 Incident Date: 5/13/92 Material || Quantity: UNKNOWN OIL || 0 UNKNOWN AMOUNT Full Report Link: www.nrc.uscg.mil/reports/rwservlet?standard_web+inc_seq=117843 **WAL-MART #2125** Map # ▶ 4d ~0.00 mile 300 WADSWORTH BLVD, LAKEWOOD, CO 80226 See RCRIS Activity below - Source 145/ RCRIS Other Satisfi ID: 00145-0001706 RCRA Handler ID: COD058149345 Contact: RANDY MAY DEPT 8013, BENTONVILLE, AR 727168013 3032745211 Owner: WAL-MART STORES, INC. RCRIS Activity: 15-AUG-1994 - Conditionally Exempt Generator Activity RCRIS Activity: 24-FEB-2005 - Not a Generator **RCRIS Violations:** None 2nd &Wadsworth Map # ▶ 4e ~0.00 mile Lakewood, Jefferson, CO Tank Leak - Source 23/ LUST Trust Tanks TANKLEAK 00023-0000165 Satisfi ID: Satisfi Comment: No other information reported LEO PAYNE PONTIAC INC Map # ▶ 4f 180 WADSWORTH BOULEVARD, LAKEWOOD, CO 80226 ~0.00 mile See RCRIS Activity below - Source 145/ RCRIS Other Satisfi ID: 00145-0003236 RCRA Handler ID: COD981543614 Contact: DAVE BROWN 180 WADSWORTH BOULEVARD, LAKEWOOD, CO 80226 3032388111 Owner: LEO PAYNE RCRIS Activity: 13-JUL-1993 - Not a Generator RCRIS Violation: 01-APR-1988 - Generators - General - Complied: 10-SEP-1988

Detailed Findings - Mapped Sites (Cont.) FORMER LEO PAYNE AUTO PLAZA 4g 170-380 N WADSWORTH BLVD, LAKEWOOD, CO, 80226 ~0.00 mile Registered Tank - Source 139/ TANKS TANK Satisfi ID: 00139-0001482 Facility ID: 1527 Owner: 1822 - GENERAL MOTORS ACCEPTANCE CORP, 13772 DENVER W PKWY STE 200, GOLDEN, CO, 80401 Tank Details: 1527-1 560 gal. UST Contents: 6 - Used Oil (Waste Oil) Status: CLOSED Tank Details: 1527-2 560 gal. UST Contents: 6 - Used Oil (Waste Oil) Status: CLOSED Tank Details: 1527-3 560 gal. UST Contents: Z Unknown Status: CLOSED Tank Details: 1527-4 560 gal. UST Contents: Z Unknown Status: CLOSED LEO PAYNE AUTOMOTIVE Map # ▶ 4g 170 WADSWORTH BLVD, LAKEWOOD, CO, 80226 ~0.00 mile Registered Tank - Source 139/ TANKS TANK Satisfi ID: 00139-0011753 Facility ID: 12199 16488 - LEO PAYNE AUTOMOTIVE CENTER, 170-380 WADSWORTH, Owner: LAKEWOOD, CO, 80226 Tank Details: No Tanks Reported LEO PAYNE AUTOMOTIVE Map # ▶ 4g 170 WADSWORTH BLVD, LAKEWOOD, 80226 ~0.00 mile Tank Leak - Source 140/ Tank Leaks **TANKLEAK** Satisfi ID: 00140-0002638 Event ID: 2833 Date Reported: 10/26/92 File Status: Closed LEO PAYNE HYUNDAI INC Map # ▶ 4g 170 WADSWORTH BOULEVARD, LAKEWOOD, CO 80226 ~0.00 mile See RCRIS Activity below - Source 145/ RCRIS Other 00145-0003235 Satisfi ID: RCRA Handler ID: COD981543606 Contact: MIKE MOORE 170 WADSWORTH BOULEVARD, LAKEWOOD, CO 80226 3032381115 LEO PAYNE Owner: RCRIS Activity: 13-JUL-1993 - Not a Generator **RCRIS Violation:** 01-APR-1988 - Generators - General - Complied: 10-SEP-1988 **BOSTON CHICKEN** Map # ▶ 4h 150 WADSWORTH BLVD, LAKEWOOD, CO, 80226 ~0.00 mile TANK Registered Tank - Source 139/ TANKS Satisfi ID: 00139-0012725 Facility ID: 13342 Owner: 16692 - BC COLORADO INC, 14103 DENVER WEST PKWY PO BOX 4086, GOLDEN, CO, 80401 Tank Details: No Tanks Reported

Detailed Findings - Mapped Sites (Cont.) U-GAS-UM 4i 105 WADSWORTH BLVD, LAKEWOOD, CO, 80226 ~0.00 mile TANK Registered Tank - Source 139/ TANKS Satisfi ID: 00139-0005374 Facility ID: 5523 5858 - WILBURMBURTARD, 978 S HIGH ST, DENVER, CO, 80209 Owner: Tank Details: 5523-1 10000 gal. UST Contents: Gasoline Status: CLOSED Tank Details: 5523-2 10000 gal. UST Contents: Gasoline Status: CLOSED U-GAS-UM A-B PETROLEUM Map # ▶ 4i 105 WADSWORTH BLVD, LAKEWOOD, 80226 ~0.00 mile TANKLEAK Tank Leak - Source 140/ Tank Leaks Satisfi ID: 00140-0003383 Alternate Facility Name: U-GAS-UM Event ID: 3627 Date Reported: 10/24/88 File Status: Closed **SAFELITE AUTO GLASS** Map # ▶ 4j 100 WADSWORTH BLVD, LAKEWOOD, CO, 80226 ~0.00 mile Registered Tank - Source 139/ TANKS TANK Satisfi ID: 00139-0007792 Facility ID: 8020 Owner: 7909 - SAFELITE AUTO GLASS, 100 WADSWORTH BLVD, LAKEWOOD, CO, 80226 Tank Details: 8020-1 10000 gal. UST Contents: Z Unknown Status: CLOSED Tank Details: 8020-2 10000 gal. UST Contents: Z Unknown Status: CLOSED SAFELITE AUTO GLASS #521 Map # ▶ 4j 100 WADSWORTH BLVD, LAKEWOOD, CO, 80226 ~0.00 mile Registered Tank - Source 139/ TANKS TANK 00139-0013096 Satisfi ID: Facility ID: 13784 16174 - SAFELITE AUTO GLASS, 1105 SCHROCK RD STE 622, Owner: COLUMBUS, OH, 43229 Tank Details: No Tanks Reported **SAFELITE AUTO GLASS #521** Map # ▶ 4j 100 WADSWORTH BLVD, LAKEWOOD, 80226 ~0.00 mile Tank Leak - Source 140/ Tank Leaks **TANKLEAK** 00140-0001473 Satisfi ID: Event ID: 1582 Date Reported: 5/7/97 File Status: Closed 1st & Wadsworth Map # ▶ 4k Lakewood, Jefferson, CO ~0.00 mile

Detailed Findings - Mapped Sites (Cont.) (Cont.) 4k Tank Leak - Source 23/ LUST Trust Tanks TANKLEAK Satisfi ID: 00023-0000163 Satisfi Comment: No other information reported **MOUNTAIN CLEANERS** Map # ▶ 41 98 N WADSWORTH SUITE 101, LAKEWOOD, CO 80226 ~0.00 mile Conditionally Exempt Small Quantity Generator - Source 145/ RCRIS Generator Satisfi ID: 00145-0003997 RCRA Handler ID: COD981549280 SUN OM 98 N WADSWORTH SUITE 101, LAKEWOOD, CO 80226 Contact: 3032338384 Owner: MOUNTAIN CLEANERS RCRIS Activity: 09-JUN-1987 - Conditionally Exempt Generator Activity **RCRIS Violations: CONOCO AT 1ST & WADSWORTH** Map # ▶ 4m 99 WADSWORTH BLVD, LAKEWOOD, CO, 80226 ~0.00 mile Registered Tank - Source 139/ TANKS TANK Satisfi ID: 00139-0003542 Facility ID: 3656 Owner: 20780 - T & A CONOCO LLC, 99 WADSWORTH BLVD, LAKEWOOD, CO, Tank Details: 3656-1 5000 gal. UST Contents: Gasoline Status: CLOSED Tank Details: 3656-2 5000 gal. UST Contents: Gasoline Status: CLOSED Tank Details: 3656-3 500 gal. UST Contents: 6 - Used Oil (Waste Oil) Status: CLOSED Tank Details: 3656-4 6000 gal. UST Contents: Gasoline Status: CLOSED Tank Details: 3656-5 10000 gal. UST Contents: 4 - Diesel Status: OPEN Tank Details: 3656-6 10000 gal. UST Contents: 3 - Unleaded Premium (PUL) Status: OPEN Tank Details: 3656-7 12000 gal. UST Contents: 1 - Unleaded Regular (RUL) Status: OPEN **MEADOWLARK CONOCO** Map # ▶ 4m 99 WADSWORTH BLVD, LAKEWOOD, 80226 ~0.00 mile Tank Leak - Source 140/ Tank Leaks TANKLEAK Satisfi ID: 00140-0001414 Event ID: 1520 Date Reported: 6/12/96 File Status: Open LAKEWOOD COUNTRY CLUB Map # ▶ 5a 6800 W 10TH AVE, LAKEWOOD, 80215 ~0.00 mile Tank Leak - Source 140/ Tank Leaks TANKLEAK 00140-0008739 Satisfi ID: Event ID: 10030 Date Reported: 3/6/06 File Status: Closed

Detailed Findings - Mapped Sites (Cont.) LAKEWOOD COUNTRY CLUB 5b 6800 W 10TH AVE, LAKEWOOD, CO, 80215 ~0.00 mile TANK Registered Tank - Source 139/ TANKS Satisfi ID: 00139-0008262 Facility ID: 8505 3294 - LAKEWOOD COUNTRY CLUB, 6800 W 10TH AVE, LAKEWOOD, CO, Owner: 80215 Tank Details: 8505-1 550 gal. UST Contents: Gasoline Status: CLOSED Tank Details: 8505-2 300 gal. UST Contents: Z Not Listed Status: CLOSED Tank Details: 8505-3 1000 gal. AST Contents: 8 - Diesel/Gas (Multi-Comp) Status: OPEN LAKEWOOD COUNTRY CLUB Map # ▶ 5b ~0.00 mile W 10TH AVE & PIERCE ST, LAKEWOOD, 80215 Tank Leak - Source 140/ Tank Leaks TANKLEAK Satisfi ID: 00140-0003489 Event ID: 3744 Date Reported: 9/14/89 File Status: Closed PHILLIPS 66 #13014 Map # ▶ 6a 1401 WADSWORTH BLVD, LAKEWOOD, CO, 80215 ~0.00 mile Registered Tank - Source 139/ TANKS TANK Satisfi ID: 00139-0012636 Facility ID: 13245 Owner: 4175 - CONOCOPHILLIPS COMPANY, 600 N DAIRY ASHFORD; TN 5056, HOUSTON, TX, 77079 Tank Details: No Tanks Reported PHILLIPS 66 #13014 Map # ▶ 6a 1401 WADSWORTH BLVD, LAKEWOOD, 80215 ~0.00 mile Tank Leak - Source 140/ Tank Leaks **TANKLEAK** Satisfi ID: 00140-0000529 Event ID: 565 Date Reported: 9/22/94 File Status: Closed PRECISION VOLKSWAGON SUZUKI Map # ▶ 6b ~0.00 mile 7895 W. 14TH AVE, LAKEWOOD, CO 80215 See RCRIS Activity below - Source 145/ RCRIS Other Satisfi ID: 00145-0003984 RCRA Handler ID: COD981545718 Contact: SUSAN RHOADS 7895 W. 14TH AVE, LAKEWOOD, CO 80215 3033553549 Owner: **DOUGLAS SPEDDING** 13-JUL-1993 - Not a Generator RCRIS Activity: RCRIS Violations: None

Detailed Findings - Mapped Sites (Cont.) LAKEWOOD SXS 6c 1465 WADSWORTH BLVD, LAKEWOOD, CO, 80215 ~0.00 mile TANK Registered Tank - Source 139/ TANKS Satisfi ID: 00139-0009382 Facility ID: 9642 Owner: 8025 - QWEST SAFETY & ENVIRONMENT, 1855 S FLATIRON CT, BOULDER, CO, 80301 Tank Details: 9642-1 999999999 gal. UST Contents: Gasoline Status: CLOSED Tank Details: 9642-2 1000 gal. UST Contents: 4 - Diesel Status: OPEN **US WEST COMMUNICATIONS** Map # ▶ 6d 1495 WADSWORTH BLVD, LAKEWOOD, CO, 80215 ~0.00 mile Registered Tank - Source 139/ TANKS TANK Satisfi ID: 00139-0009389 Facility ID: 9649 Owner: 8025 - QWEST SAFETY & ENVIRONMENT, 1855 S FLATIRON CT, BOULDER, CO, 80301 Tank Details: 9649-1 10000 gal. UST Contents: 4 - Diesel Status: CLOSED **COLFAX OCTOPUS CAR WASH** Map # ▶ 6e ~0.00 mile 7490 W COLFAX AVE, LAKEWOOD, CO, 80215 Registered Tank - Source 139/ TANKS TANK Satisfi ID: 00139-0006064 Facility ID: 6235 1242 - COLFAX OCTOPUS CAR WASH, 7490 W COLFAX AVE, LAKEWOOD, Owner: CO, 80215 Tank Details: 6235-1 4000 gal. UST Contents: Gasoline Status: CLOSED Tank Details: 6235-2 10000 gal. UST Contents: Gasoline Status: CLOSED Tank Details: 6235-3 10000 gal. UST Contents: Gasoline Status: CLOSED **COLFAX OCTOPUS CAR WASH INC** Map # ▶ 6e ~0.00 mile 7490 W COLFAX AVE, LAKEWOOD, 80215 Tank Leak - Source 140/ Tank Leaks **TANKLEAK** 00140-0002734 Satisfi ID: Event ID: 2935 Date Reported: 12/31/96 File Status: Open VANCE STREET REDEVELOPMENT SITE Map # ▶ 6f ~0.00 mile NE CORNER OF WEST COLFAX AND WADSWORTH, LAKEWOOD, CO Voluntary Cleanup List - Source 134/ CO VCL VCUP VCL/= Satisfi ID: 00134-0000389 CDPHE Site#: VS-00281 Application #: VA-00389 CDPHE Contact: MARK RUDOLPH Application Date: 10-OCT-03 Application Type: **VOLUNTARY CLEANUP** Decision: **APPROVED**

Detailed Findings - Mapped Sites (Cont.) (Cont.) 6f Rem Completion Due: No Rem Completion Due Date Reported VANCE STREET REDEVELOPMENT SITE 6f NE CORNER OF WEST COLFAX AND WADSWORTH, LAKEWOOD, CO ~0.00 mile No Action Determination - Source 134/ CO VCL VCUP VCL/= Satisfi ID: 00134-0000452 CDPHE Site#: VS-00281 VA-00452 Application #: CDPHE Contact: MARK RUDOLPH Application Date: 15-OCT-04 Application Type: NO ACTION DETERMINATION **APPROVED** Decision: Rem Completion Due: No Rem Completion Due Date Reported PINELLO FIRING RANGE Map # ▶ 6g 7700 W COLFAX, LAKEWOOD, CO ~0.00 mile Voluntary Cleanup List - Source 134/ CO VCL VCUP VCL/= Satisfi ID: 00134-0000175 CDPHE Site#: VS-00024 Application #: VA-00175 CDPHE Contact: MARK WALKER Application Date: 19-MAY-99 **VOLUNTARY CLEANUP** Application Type: Decision: **APPROVED** Rem Completion Due: No Rem Completion Due Date Reported Other Issues: PCS DODGE CITY INC Map # ▶ 6g 7700 W COLFAX AVE, LAKEWOOD, CO, 80215 ~0.00 mile Registered Tank - Source 139/ TANKS TANK Satisfi ID: 00139-0001203 Facility ID: 1241 Owner: 3715 - MJS INVESTMENTS, 11405 QUIVAS WAY, DENVER, CO, 80234 Tank Details: 1241-1 1000 gal. UST Contents: Gasoline Status: CLOSED Tank Details: 1241-2 2000 gal. UST Contents: Gasoline Status: CLOSED Tank Details: 1241-3 500 gal. UST Contents: 6 - Used Oil (Waste Oil) Status: CLOSED CHRISTOPHER DODGE, INC Map # ▶ 6g ~0.00 mile 7700 W COLFAX, DENVER, CO 802154122 See RCRIS Activity below - Source 145/ RCRIS Other Satisfi ID: 00145-0001234 RCRA Handler ID: COD031971849 KEN BAKER 7700 W COLFAX, DENVER, CO 802154122 3032387311 Contact: CHRISTOPHER HALL Owner: RCRIS Activity: 24-JUN-1993 - Not a Generator

Detailed Findings - Mapped Sites (Cont.) (Cont.) 6g RCRIS Violations: None PINELLO FIRING RANGE 6h 7633 & 7700 W COLFAX, LAKEWOOD, CO ~0.00 mile Voluntary Cleanup List - Source 134/ CO VCL VCUP VCL/= Satisfi ID: 00134-0000028 CDPHE Site#: VS-00024 Application #: VA-00028 CDPHE Contact: VAN SIMSIMAN Application Date: 28-NOV-95 Application Type: **VOLUNTARY CLEANUP APPROVED** Decision: Rem Completion Due: No Rem Completion Due Date Reported Acreage: 4.1 SHORTLINE IMPORTS Map # ▶ 6i 7800 W COLFAX AVE, LAKEWOOD, CO, 80215 ~0.00 mile Registered Tank - Source 139/ TANKS TANK Satisfi ID: 00139-0012690 Facility ID: 13304 Owner: 17144 - RDS INCORPORATED, 4380 E ALAMEDA, GLENDALE, CO, 80222 Tank Details: 13304-1 8000 gal. UST Contents: Gasoline Status: CLOSED Tank Details: 13304-2 6000 gal. UST Contents: Gasoline Status: CLOSED 13304-3 500 gal. UST Contents: 6 - Used Oil (Waste Oil) Status: CLOSED Tank Details: SHORTLINE IMPORTS Map # ▶ 6i ~0.00 mile 7800 W COLFAX AVE, LAKEWOOD, 80215 Tank Leak - Source 140/ Tank Leaks **TANKLEAK** Satisfi ID: 00140-0004035 Event ID: 4319 Date Reported: 10/16/95 File Status: Closed TYNAN VOLKSWAGON Map # ▶ 6i 7800 W COLFAX AVE, LAKEWOOD, 80215 ~0.00 mile Tank Leak - Source 140/ Tank Leaks TANKLEAK Satisfi ID: 00140-0005469 Event ID: 5898 8/14/97 Date Reported: File Status: Open LEO PAYNE AUTO PLAZA WEST INC Map # ▶ 6i 7800 WEST COLFAX, LAKEWOOD, CO 80215 ~0.00 mile See RCRIS Activity below - Source 145/ RCRIS Other Satisfi ID: 00145-0002360

Detailed Findings - Mapped Sites (Cont.) (Cont.) 6i RCRA Handler ID: COD102552742 Contact: KEN TRAUGBER 7800 WEST COLFAX, LAKEWOOD, CO 80215 3032386421 LEO PAYNE Owner: 21-FEB-1995 - Not a Generator RCRIS Activity: **RCRIS Violations:** None SHELL OIL Map # ▶ 6j **7601 W COLFAX, LAKEWOOD, CO, 80215** ~0.00 mile TANK Registered Tank - Source 139/ TANKS Satisfi ID: 00139-0014771 Facility ID: 15649 Owner: 5110 - SHELL OIL PRODUCTS U S, 603 E DIEHL RD STE 103, NAPERVILLE, IL, 60563 Tank Details: 15649-1 20000 gal. UST Contents: Gasoline Status: CLOSED Tank Details: 15649-2 12000 gal. UST Contents: Gasoline Status: CLOSED SHELL OIL Map # ▶ 6j ~0.00 mile 7601 W COLFAX, LAKEWOOD, 80215 Tank Leak - Source 140/ Tank Leaks **TANKLEAK** Satisfi ID: 00140-0008318 Event ID: 9529 6/14/04 Date Reported: File Status: Open WALMART Map # ▶ 6k 7455 W COLFAX AVE, LAKEWOOD, CO, 80214 ~0.00 mile Registered Tank - Source 139/ TANKS TANK Satisfi ID: 00139-0016732 Facility ID: 17705 6111 - WAL-MART STORES INC, 702 SW 8TH ST, BENTONVILLE, AR, Owner: 17705-1 800 gal. AST Contents: 6 - Used Oil (Waste Oil) Status: OPEN Tank Details: **WAL-MART SUPERCENTER - 2125** Map # ▶ 6k 7455 W COLFAX AVE, LAKEWOOD, CO 80214 ~0.00 mile Conditionally Exempt Small Quantity Generator - Source 145/ RCRIS Generator Satisfi ID: 00145-0008617 RCRA Handler ID: COR000210500 EPA Facility ID: PAULINE LASISTER SW 8TH ST, BENTONVILLE, AR 727160500 Contact: 4792042055 WAL-MART STORES INC Owner: WAL-MART SUPERCENTER-2125 Operator: RCRIS Activity: 14-MAR-2005 - Conditionally Exempt Generator Activity **RCRIS Violations:** None

Detailed Findings - Mapped Sites (Cont.) PINELLO FIRING RANGE 61 7633 W COLFAX, LAKEWOOD, CO ~0.00 mile VCL/= No Action Determination - Source 134/ CO VCL VCUP Satisfi ID: 00134-0000056 CDPHE Site#: VS-00024 Application #: VA-00056 CDPHE Contact: VAN SIMSIMAN Application Date: 01-JUL-96 NO ACTION DETERMINATION Application Type: APPROVED Decision: Rem Completion Due: No Rem Completion Due Date Reported Acreage: **KMART #4101** Map # ▶ 6m ~0.00 mile 7325 W COLFAX AVE, LAKEWOOD, CO, 80215 TANK Registered Tank - Source 139/ TANKS Satisfi ID: 00139-0008091 Facility ID: 8329 3237 - KMART CORP, 3100 W BIG BEAVER, TROY, MI, 48084 Owner: Tank Details: 8329-1 1000 gal. UST Contents: 6 - Used Oil (Waste Oil) Status: CLOSED KMART #4101 Map # ▶ 6m ~0.00 mile 7325 W COLFAX AVE, LAKEWOOD, 80215 Tank Leak - Source 140/ Tank Leaks **TANKLEAK** Satisfi ID: 00140-0003510 3765 Event ID: Date Reported: 2/12/91 File Status: Closed **KMART AUTO CENTER #4101** Map # ▶ 6m 7325 WEST COLFAX AVE, LAKEWOOD, CO 80245 ~0.00 mile Subject to Corrective Action - Source 145/ RCRIS CORRACT Satisfi ID: 00145-0005256 RCRA Handler ID: COD983777137 Contact: KARL WRIGHT 7325 WEST COLFAX AVE, LAKEWOOD, CO 80245 3032386468 **HECHT PROPERTIES** Owner: CORRACT Event: 28-JAN-1991 - RFA COMPLETED CORRACT Event: 11-OCT-1991 - RFI IMPOSITION CORRACT Event: 08-FEB-1996 - NO EVENT DESCRIPTION AVAILABLE CORRACT Event: 08-FEB-1996 - STABILIZATION CONSTRUCTION COMPLETED CORRACT Event: 20-MAY-1996 - STABILIZATION MEASURES EVALUATION-FACILITY NOT AMENABLE TO STABILIZATION CORRACT Event: 20-MAY-1996 - NO EVENT DESCRIPTION AVAILABLE **CORRACT Event:** 20-MAY-1996 - RELEASE TO GW CONTROLLED DETERMINATION-YES, APPLICABLE AS OF THIS DATE **CORRACT Event:** 20-MAY-1996 - HUMAN EXPOSURES CONTROLLED DETERMINATION-YES, APPLICABLE AS OF THIS DATE CORRACT Event: 20-MAY-1996 - STABILIZATION CONSTRUCTION COMPLETED

Detailed Findings - Mapped Sites (Cont.)

(Cont.)

CORRACT Area: ENTIRE FACILITY

Tank Details:

RCRIS Activity: 15-NOV-1994 - Not a Generator

RCRIS Violation: 13-SEP-1991 - Generators - General - Complied: 05-JAN-1995

| INTERWEST MITSUBISHI-SAAB LTD 7801 W COLFAX AVE, LAKEWOOD, CO, 80215 August 4 August 5 August 7 Augu | | 6n |
|---|---|------|
| | Registered Tank - Source 139/ TANKS | TANK |
| Satisfi ID: | 00139-0008122 | |
| Facility ID: | 8360 | |
| Owner: | 1970 - INTERWEST VENTURES INC, 7801 W COLFAX AVE, LAKEWOOD, CO, 80215 | |
| Tank Details: | 8360-1 8000 gal. UST Contents: Gasoline Status: CLOSED | |
| Tank Details: | 8360-2 8000 gal. UST Contents: Gasoline Status: CLOSED | |
| Tank Details: | 8360-3 8000 gal. UST Contents: 4 - Diesel Status: CLOSED | |

8360-4 250 gal. UST Contents: Gasoline Status: CLOSED

| The state of the s | | /lap # ▶ ~0.00 mile | 6n |
|--|--|------------------------|---------|
| | Subject to Corrective Action - Source 145 | 5/ RCRIS | CORRACT |
| Satisfi ID: | 00145-0003876 | | |
| RCRA Handler ID: | COD981552318 | | |
| Contact: Owner: | CHRIS FISHER 7801 WEST COLFAX AVE, LAKEWOOD, CO 80215 3035854963 CNB ASSET CORPORATION | | |
| CORRACT Event: | 25-MAY-1995 - Operable Unit | | |
| CORRACT Event: | 25-MAY-1995 - RFI IMPOSITION | | |
| CORRACT Event: | 20-JUL-1995 - NO EVENT DESCRIPTION AVAILABLE | | |
| CORRACT Event: | 21-AUG-1995 - CA PRIORITIZATION-LOW CA PRIORITY | | |
| CORRACT Event: | 13-SEP-1995 - NO EVENT DESCRIPTION AVAILABLE | | |
| CORRACT Event: | 25-SEP-1995 - RFI APPROVED | | |
| CORRACT Event: | 25-SEP-1995 - NO EVENT DESCRIPTION AVAILABLE | | |
| CORRACT Event: | 25-SEP-1995 - NO EVENT DESCRIPTION AVAILABLE | | |
| CORRACT Area: | ABOVEGROUND TANK | | |
| CORRACT Area: | ENTIRE FACILITY | | |
| RCRIS Activity: | 01-SEP-1987 - Not a Generator | | |
| RCRIS Violations: | None | | |

| INTERWEST AUTO 7833 W COLFAX AVE 780 | 1 W COLFAX AVE, LAKEWOOD, 80215 | Map # ► ~0.00 mile | 60 |
|---|---------------------------------|------------------------------------|----------|
| | | Tank Leak - Source 140/ Tank Leaks | TANKLEAK |
| Satisfi ID: | 00140-0004235 | | |
| Alternate Facility Name: | INTERWEST MITSUBISHI-SAAB LTD | | |
| Event ID: | 4535 | | |
| Date Reported: | 12/17/92 | | |
| File Status: | State Lead | | |
| | | | l |

| Satisfi ID: Facility ID: Owner: Tank Details: Tank Details: Tank Details: Colfax Development 7200 W. Colfax Avenue, L | 00139-0002020 2091 20442 - COLFAX REDEVELOPMENT COMPANY DENVER, CO, 80202 2091-1 2000 gal. UST Contents: Gasoline Status 2091-2 2000 gal. UST Contents: Gasoline Status 2091-3 999999999 gal. UST Contents: 6 - Used CLOSED | s: CLOSED s: CLOSED | тапк |
|---|---|---|------------|
| Facility ID: Dwner: Fank Details: Fank Details: Fank Details: Colfax Development 7200 W. Colfax Avenue, L | 2091 20442 - COLFAX REDEVELOPMENT COMPANY DENVER, CO, 80202 2091-1 2000 gal. UST Contents: Gasoline Status 2091-2 2000 gal. UST Contents: Gasoline Status 2091-3 999999999 gal. UST Contents: 6 - Used CLOSED | s: CLOSED s: CLOSED Oil (Waste Oil) Status: | 6 p |
| Owner: Fank Details: Fank Details: Fank Details: Colfax Development 7200 W. Colfax Avenue, L | 20442 - COLFAX REDEVELOPMENT COMPANY DENVER, CO, 80202 2091-1 2000 gal. UST Contents: Gasoline Status 2091-2 2000 gal. UST Contents: Gasoline Status 2091-3 999999999 gal. UST Contents: 6 - Used CLOSED | s: CLOSED s: CLOSED Oil (Waste Oil) Status: | 6 p |
| Fank Details: Fank Details: Fank Details: Colfax Development Colfax Avenue, L | DENVER, CO, 80202 2091-1 2000 gal. UST Contents: Gasoline Status 2091-2 2000 gal. UST Contents: Gasoline Status 2091-3 999999999 gal. UST Contents: 6 - Used CLOSED | s: CLOSED s: CLOSED Oil (Waste Oil) Status: | 6 p |
| Γank Details: Fank Details: Colfax Development Colfax Avenue, L | 2091-1 2000 gal. UST Contents: Gasoline Status 2091-2 2000 gal. UST Contents: Gasoline Status 2091-3 999999999 gal. UST Contents: 6 - Used CLOSED | s: CLOSED Oil (Waste Oil) Status: Map # ▶ | 6 p |
| Colfax Development 7200 W. Colfax Avenue, L | 2091-3 999999999 gal. UST Contents: 6 - Used CLOSED | Oil (Waste Oil) Status: Map # ▶ | 6p |
| Colfax Development 7200 W. Colfax Avenue, L | CLOSED | Map # ▶ | |
| 7200 W. Colfax Avenue, L | akewood, 80220 | • | 6p |
| | akewood, 80220 | ~0.00 mile | |
| Satisfi ID: | | | op. |
| Satisfi ID: | | Tank Leak - Source 140/ Tank Leaks | TANKLEAK |
| | 00140-0008708 | | |
| Event ID: | 9996 | | |
| Date Reported: | 1/25/06 | | |
| File Status: | Closed | | |
| LAKEWOOD CHRYSLER/I 7200 W COLFAX AVE, LA | | Map # ► ~0.00 mile | 6р |
| Satisfi ID: | 00140-0008741 | Tank Leak - Source 140/ Tank Leaks | TANKLEAK |
| Event ID: | 10032 | | |
| Date Reported: | 3/10/06 | | |
| File Status: | Closed | | |
| LAKEWOOD CHRYSLER/I 7200 W COLFAX AVE, LA | | Map # ▶ ~0.00 mile | 6р |
| Cakies ID. | 00440 0000000 | Tank Leak - Source 140/ Tank Leaks | TANKLEAK |
| Satisfi ID: Event ID: | 00140-0008803 10096 | | |
| | 6/1/06 | | |
| Date Reported: File Status: | Closed | | |
| nic otatus. | olosed | | |
| Lakewood Chrysler Plymo 7200 W Colfax, Lakewood | | Map # ▶ ~0.00 mile | 6р |
| | | Site - Source 144/ CO CDPHE Landfills | SOLIDWAST |
| Satisfi ID: | 00144-0000387 | | |
| Source Name: | CO Recent Waste Sites | | |
| Source Description: | "This list includes solid waste facilities that have be may be open or closed. Satisfi checks for new listin CDPHE - Colorado Department of Public Health & | ngs every 90 days. From | |
| Agency Landfill ID: | 031-REM-004 | | |
| Site Contact: | Mike Bauman | | |
| Contact Phone: Site Type: | (248) 576-7352 REMEDIATION | | |

Detailed Findings - Mapped Sites (Cont.) (Cont.) 6p Open Date: 10/18/2004 Close Date: Currently Open HOME DEPOT #HD1550 Map # ▶ 6p 7200 W COLFAX AVE, LAKEWOOD, CO 80214 ~0.00 mile Small Quantity Generator - Source 145/ RCRIS Generator Satisfi ID: 00145-0001295 RCRA Handler ID: COD031994882 EPA Facility ID: Contact: ROBERT PERKINS ASTON AVE # 100, CARLSBAD, CA 92008 7606028700 Owner: HOME DEPOT USA INC HOME DEPOT #1550 Operator: RCRIS Activity: 05-SEP-2006 - Small Quantity Generator Activity RCRIS Activity: 28-AUG-2000 - Not a Generator RCRIS Violations: None **DUNCAN BUICK** Map # ▶ 6q 7999 W COLFAX, LAKEWOOD, CO ~0.00 mile Voluntary Cleanup List - Source 134/ CO VCL VCUP VCL/= Satisfi ID: 00134-0000242 CDPHE Site#: VS-00184 Application #: VA-00242 CDPHE Contact: MARK WALKER Application Date: 11-SEP-00 Application Type: NO ACTION DETERMINATION DENIED Decision: Rem Completion Due: No Rem Completion Due Date Reported Other Issues: **PCS DUNCAN BUICK** Map # ▶ 6q 7999 W COLFAX AVE, LAKEWOOD, CO, 80215 ~0.00 mile Registered Tank - Source 139/ TANKS TANK Satisfi ID: 00139-0009090 Facility ID: 9347 1950 - DUNCAN BUICK CO, 7999 W COLFAX AVE, LAKEWOOD, CO, 80215 Owner: Tank Details: 9347-1 2000 gal. UST Contents: Gasoline Status: CLOSED Tank Details: 9347-2 500 gal. UST Contents: 6 - Used Oil (Waste Oil) Status: CLOSED Tank Details: 9347-3 500 gal. UST Contents: Z Hazardous Substance Status: CLOSED Tank Details: 9347-4 500 gal. UST Contents: Z Unknown Status: CLOSED **DUNCAN BUICK** Map # ▶ 6q 7999 W COLFAX AVE, LAKEWOOD, CO, 80215 ~0.00 mile Registered Tank - Source 139/ TANKS TANK Satisfi ID: 00139-0011976 Facility ID: 12462

Detailed Findings - Mapped Sites (Cont.) (Cont.) 6q Owner: 16728 - DUNCAN BUICK, 7999 W COLFAX, LAKEWOOD, CO, 80215 Tank Details: No Tanks Reported **DUNCAN BUICK** Map # ▶ 6q 7999 W COLFAX AVE, LAKEWOOD, 80215 ~0.00 mile **TANKLEAK** Tank Leak - Source 140/ Tank Leaks Satisfi ID: 00140-0004584 Event ID: 4909 Date Reported: 10/22/91 File Status: Closed **DUNCAN BUICK** Map # ▶ 6q 7999 WEST COLFAX, LAKEWOOD, CO 80215 ~0.00 mile See RCRIS Activity below - Source 145/ RCRIS Other Satisfi ID: 00145-0003796 RCRA Handler ID: COD981548522 Contact: HUSE RUN 7999 WEST COLFAX, LAKEWOOD, CO 80215 Owner: **DUNCAN BUICK** RCRIS Activity: 17-JUN-1999 - Not a Generator **RCRIS Violations:** None MERRILL AXLE AND WHEEL SERVICE Map # ▶ 6r 7800 WEST 16TH AVE, LAKEWOOD, CO 80215 ~0.00 mile Conditionally Exempt Small Quantity Generator - Source 145/ RCRIS Generator Satisfi ID: 00145-0001518 RCRA Handler ID: COD048744353 Contact: MICHAEL DUNNING 7800 WEST 16TH AVE, LAKEWOOD, CO 80215 3032378846 MERRILL AXLE AND WHEEL SERVICE Owner: RCRIS Activity: 24-JUN-1993 - Conditionally Exempt Generator Activity **RCRIS Violations:** 1655 Wadsworth Map # ▶ 6s Lakewood, Jefferson, CO ~0.00 mile Tank Leak - Source 23/ LUST Trust Tanks TANKLEAK Satisfi ID: 00023-0000162 Satisfi Comment: No other information reported WADSWORTH MOVING EQUIPMENT Map # ▶ 6t 1655 WADSWORTH BLVD, LAKEWOOD, CO, 80215 ~0.00 mile TANK Registered Tank - Source 139/ TANKS Satisfi ID: 00139-0007660 7880 Facility ID: Owner: 5685 - WADSWORTH MOVING EQUIPMENT, 1655 WADSWORTH BLVD, LAKEWOOD, CO, 80215 Tank Details: 7880-1 4000 gal. UST Contents: Gasoline Status: CLOSED

Detailed Findings - Mapped Sites (Cont.) (Cont.) 6t Tank Details: 7880-2 4000 gal. UST Contents: Gasoline Status: CLOSED Tank Details: 7880-3 4000 gal. UST Contents: Gasoline Status: CLOSED Tank Details: 7880-4 2000 gal. UST Contents: Gasoline Status: CLOSED Tank Details: 7880-5 1250 gal. LPG Contents: LPG Status: OPEN Tank Details: 7880-6 650 gal. LPG Contents: LPG Status: OPEN WADSWORTH MOVING EQUIPMENT Map # ▶ 6t ~0.00 mile 1655 WADSWORTH BLVD, LAKEWOOD, 80215 Tank Leak - Source 140/ Tank Leaks **TANKLEAK** Satisfi ID: 00140-0004553 Event ID: 4877 Date Reported: 6/4/92 File Status: **LUST Trust** E DREILING INVESTMENTS CO Map # ▶ 7a 8000 W COLFAX AVE, LAKEWOOD, CO, 80215 ~0.00 mile Registered Tank - Source 139/ TANKS TANK Satisfi ID: 00139-0009081 9338 Facility ID: 1338 - E DREILING INVESTMENTS, 2255 BALSAM, LAKEWOOD, CO, 80215 Owner: Tank Details: 9338-1 999999999 gal. UST Contents: 6 - Used Oil (Waste Oil) Status: CLOSED TOM REPKE Map # ▶ 7b 8090 W COLFAX AVE, LAKEWOOD, CO, 80226 ~0.00 mile Registered Tank - Source 139/ TANKS TANK 00139-0008015 Satisfi ID: Facility ID: 8250 5289 - TOM REPKE, 8090 W COLFAX AVE, LAKEWOOD, CO, 80226 Owner: Tank Details: 8250-1 4000 gal. UST Contents: Gasoline Status: CLOSED Tank Details: 8250-2 4000 gal. UST Contents: Gasoline Status: CLOSED Tank Details: 8250-3 4000 gal. UST Contents: 4 - Diesel Status: CLOSED S S AUTOBODY AND PAINT Map # ▶ 7c 1555 ALLISON, LAKEWOOD, CO 80215 ~0.00 mile Conditionally Exempt Small Quantity Generator - Source 145/ RCRIS Generator Satisfi ID: 00145-0005580 RCRA Handler ID: COD983800251 Contact: STAN ARBOYR 1555 ALLISON, LAKEWOOD, CO 80215 3032373392 Owner: **ARBOYR** RCRIS Activity: 08-MAR-1993 - Conditionally Exempt Generator Activity **RCRIS Violations:** None ROGER MAURO FERARRI Map # ▶ 7d 8190 W COLFAX AVE, LAKEWOOD, CO 80215 ~0.00 mile

Detailed Findings - Mapped Sites (Cont.) (Cont.) 7d See RCRIS Activity below - Source 145/ RCRIS Other Satisfi ID: 00145-0004800 RCRA Handler ID: COD983789710 Contact: KENNETH SINDALL 8190 W COLFAX AVE, LAKEWOOD, CO 80215 3032333336 Owner: **GLORIA MAURO** RCRIS Activity: 13-FEB-1996 - Not a Generator **RCRIS Violations:** None JERRY ROTH CHEVROLET Map # ▶ 7e 8195 W COLFAX AVE, LAKEWOOD, CO, 80215 ~0.00 mile Registered Tank - Source 139/ TANKS TANK Satisfi ID: 00139-0008497 Facility ID: 8745 Owner: 20452 - JERRY ROTH CHEVEROLET, PO BOX 1661, RANCHO MIRAGE, CA, 92270 Tank Details: 8745-1 2000 gal. UST Contents: Gasoline Status: CLOSED Tank Details: 8745-2 3000 gal. UST Contents: Gasoline Status: CLOSED Tank Details: 8745-3 3000 gal. UST Contents: Gasoline Status: CLOSED Tank Details: 8745-4 2000 gal. UST Contents: Gasoline Status: CLOSED Tank Details: 8745-5 6000 gal. UST Contents: Gasoline Status: CLOSED JERRY ROTH CHEVROLET INC Map # ▶ 7e 8195 W COLFAX AVE, LAKEWOOD, 80215 ~0.00 mile Tank Leak - Source 140/ Tank Leaks TANKLEAK Satisfi ID: 00140-0002615 Event ID: 2809 Date Reported: 10/3/91 File Status: Open JERRY ROTH CHEVROLET INC Map # ▶ 7e 8195 W COLFAX AVE, LAKEWOOD, 80215 ~0.00 mile Tank Leak - Source 140/ Tank Leaks TANKLEAK Satisfi ID: 00140-0002625 Event ID: 2819 Date Reported: 2/16/94 File Status: Closed JERRY ROTH AUTOMOTIVE CENTERS Map # ▶ 7e 8195 W COLFAX AVE, LAKEWOOD, CO 80215 ~0.00 mile Subject to Corrective Action - Source 145/ RCRIS CORRACT 00145-0006020 Satisfi ID: RCRA Handler ID: COR000000711 Other Categories: Non-Notifier (suspected of operating without proper authority) **CORRACT Event:** 15-FEB-1994 - Solid Waste Mgmt Unit **CORRACT Event:** 15-FEB-1994 - RFI IMPOSITION

Detailed Findings - Mapped Sites (Cont.) (Cont.) **7e** CORRACT Event: 29-MAY-1995 - CA PRIORITIZATION-LOW CA PRIORITY **CORRACT Event:** 30-JUN-1995 - STABILIZATION MEASURES EVALUATION-FACILITY NOT AMENABLE TO STABILIZATION **CORRACT Event:** 30-JUN-1995 - RELEASE TO GW CONTROLLED DETERMINATION-YES, APPLICABLE AS OF THIS DATE 30-JUN-1995 - HUMAN EXPOSURES CONTROLLED DETERMINATION-YES, **CORRACT Event:** APPLICABLE AS OF THIS DATE **CORRACT Event:** 16-OCT-1995 - NO EVENT DESCRIPTION AVAILABLE CORRACT Event: 23-JAN-1996 - NO EVENT DESCRIPTION AVAILABLE CORRACT Event: 29-MAR-1996 - NO EVENT DESCRIPTION AVAILABLE 21-AUG-1996 - NO EVENT DESCRIPTION AVAILABLE **CORRACT Event:** 05-MAR-2004 - REFERRED TO A NON-RCRA AUTHORITY-OTHER **CORRACT Event: CORRACT Event:** 05-MAR-2004 - NO EVENT DESCRIPTION AVAILABLE **CORRACT Area: ENTIRE FACILITY** CORRACT Area: **USED OIL TANK** RCRIS Activity: 13-APR-1995 - Non-Notifier (suspected of operating without proper authority) RCRIS Activity: 13-APR-1995 - Not a Generator RCRIS Violations: None JERRY ROTH CHEVROLET Map # ▶ 7f 8303 W COLFAX AVE, LAKEWOOD, CO, 80214 ~0.00 mile Registered Tank - Source 139/ TANKS **TANK** 00139-0007600 Satisfi ID: Facility ID: 7820 Owner: 20452 - JERRY ROTH CHEVEROLET, PO BOX 1661, RANCHO MIRAGE, CA, 92270 Tank Details: 7820-1 2000 gal. UST Contents: Gasoline Status: CLOSED Tank Details: 7820-2 2000 gal. UST Contents: Gasoline Status: CLOSED Tank Details: 7820-3 2000 gal. UST Contents: Gasoline Status: CLOSED JERRY ROTH CHEVROLET INC Map # ▶ 7f 8303 W COLFAX AVE, LAKEWOOD, 80215 ~0.00 mile Tank Leak - Source 140/ Tank Leaks **TANKLEAK** Satisfi ID: 00140-0001677 Event ID: 1798 Date Reported: 11/15/91 File Status: Closed JERRY ROTH AUTOMOTIVE Map # ▶ 7f 8303 W COLFAX AVE, LAKEWOOD, 80215 ~0.00 mile Tank Leak - Source 140/ Tank Leaks **TANKLEAK** Satisfi ID: 00140-0006506 Event ID: 7088 Date Reported: 12/8/98 File Status: Open

Detailed Findings - Mapped Sites (Cont.) OSBORN AUTOMOTIVE 7f 8303 W COLFAX AVE, DENVER, CO 802154006 ~0.00 mile Small Quantity Generator - Source 145/ RCRIS Generator Satisfi ID: 00145-0001336 RCRA Handler ID: COD032015562 Contact: KENT BALDWIN W COLFAX AVE, DENVER, CO 802154006 3032371311 Owner: G J ROTH RCRIS Activity: 12-JUL-2000 - Small Quantity Generator Activity RCRIS Activity: 14-AUG-2004 - Small Quantity Generator Activity RCRIS Violations: **BILL COXEN PROPERTY** Map # ▶ 7g 8351 W COLFAX AVE, LAKEWOOD, CO, 80215 ~0.00 mile Registered Tank - Source 139/ TANKS TANK Satisfi ID: 00139-0013956 Facility ID: 14800 Owner: 18177 - BILL COXEN, 9620 W 13TH AVE, LAKEWOOD, CO, 80215 Tank Details: 14800-1 500 gal. UST Contents: 6 - Used Oil (Waste Oil) Status: CLOSED **BILL COXEN PROPERTY** Map # ▶ 7g ~0.00 mile 8351 COLFAX AVE, LAKEWOOD, 80215 Tank Leak - Source 140/ Tank Leaks **TANKLEAK** Satisfi ID: 00140-0006714 Event ID: 7336 Date Reported: 3/18/99 File Status: Closed KALLAYS TRUE VALUE HARDWARE Map # ▶ 7h ~0.00 mile 1595 CARR ST, LAKEWOOD, CO, 80215 Registered Tank - Source 139/ TANKS TANK Satisfi ID: 00139-0002442 Facility ID: Owner: 3153 - KALLAYS TRUE VALUE HARDWARE, 1595 CARR ST, LAKEWOOD, CO, 80215 Tank Details: 2522-1 1000 gal. UST Contents: Kerosene Status: CLOSED Tank Details: 2522-2 500 gal. LPG Contents: LPG Status: OPEN KALLAYS TRUEVALUE HARDWARE Map # ▶ 7h ~0.00 mile 1595 CARR ST, LAKEWOOD, 80215 Tank Leak - Source 140/ Tank Leaks **TANKLEAK** Satisfi ID: 00140-0006425 Event ID: 6992 Date Reported: 11/10/98 File Status: Closed AMOCO #2150 Map # ▶ 8a 6990 W COLFAX AVE, LAKEWOOD, CO, 80215 ~0.00 mile

| AMOCO OIL #2150 8899 W COLFAX AVE, LAKEWOOD, 80215 Tank Leak - Source 140/ Tank Leaks TANKLEAL TANKLEA | (Cont.) | | 8a |
|---|---|---|----------|
| Facility ID: 6455 Owner: 250 - K&G Petroleum LLC, 9777 S. Yosemite St., LONE TREE, CO, 80124 Tank Details: 6455-1 10000 gal. UST Contents: Gasoline Status: CLOSED Tank Details: 6455-2 10000 gal. UST Contents: Gasoline Status: CLOSED Tank Details: 6455-3 10000 gal. UST Contents: Gasoline Status: CLOSED Tank Details: 6455-3 10000 gal. UST Contents: Gasoline Status: CLOSED AMOCO OIL #2150 B890 W COLFAX AVE, LAKEWOOD, 80215 Tank Leak - Source 140/ Tank Leaks TANKLEAK Satisfi ID: 00140-0005007 Alternate Facility Name: AMOCO #2150 Event ID: 5359 Date Reported: 2/590 Pile Status: Open ADAM II CONSTRUCTION 1475 PIERCE, LAKEWOOD, CO, 80226 TANK TANK Satisfi ID: 00139-0013222 Facility ID: 13945 Owner: 16452 - ADAM II CONSTRUCTION, 1475 PIERCE, LAKEWOOD, CO, 80226 Tank Details: No Tanks Reported ADAM II CONSTRUCTION 1475 PIERCE, LAKEWOOD, 80228 Tank Leak - Source 140/ Tank Leaks TANKLEAK Satisfi ID: 00140-0000253 Event ID: 00140-0000253 Event ID: 00140-0000253 Event ID: 00140-0000253 Event ID: 00140-0000250 Facility ID: 5188 UNKNOWN OWNER B800 W COLFAX AVE, LAKEWOOD, CO, 80215 TANK Registered Tank - Source 139/ TANKS TANK Satisfi ID: 00139-0005027 Facility ID: 5188 UNKNOWN OWNER B800 W COLFAX AVE, LAKEWOOD, CO, 80215 TANK Registered Tank - Source 139/ TANKS TANK TANK TANK Satisfi ID: 00139-0005027 Facility ID: 5188 CONDER: 5188-1 4000 gal. UST Contents: Z Unknown Status: CLOSED Tank Details: 5188-1 4000 gal. UST Contents: Z Unknown Status: CLOSED Tank Details: 5188-2 6000 gal. UST Contents: Z Unknown Status: CLOSED | | Registered Tank - Source 139/ TANKS | |
| Cowner: 250 - K&G Petroleum LLC, 9777 S. Yosemite St., LONE TREE, CO, 80124 | Satisfi ID: | | |
| Tank Details: 6455-1 10000 gal. UST Contents: Gasoline Status: CLOSED Tank Details: 6455-2 10000 gal. UST Contents: Gasoline Status: CLOSED Tank Details: 6455-2 10000 gal. UST Contents: Gasoline Status: CLOSED AMOCO OIL #2150 8990 W COLFAX AVE, LAKEWOOD, 80215 Tank Leak - Source 140/ Tank Leaks Tank Leak - Source 139/ Tank Leaks Tank Details: No Tanks Reported Tank Details: No Tanks Reported Tank Leak - Source 140/ Tank Leaks Tank Leak - Source 139/ Tank Leaks Tank Leak - Source 140/ | Facility ID: | 6455 | |
| Tank Details: 6455-2 10000 gal. UST Contents: Gasoline Status: CLOSED Tank Details: 6455-3 10000 gal. UST Contents: Gasoline Status: CLOSED ***MOCO OIL #2150 ***B890 W COLFAX AVE, LAKEWOOD, 80215 ***Tank Leak - Source 140 Tank Leaks ***Tank Leak - Source 139 Tank Leaks ***Tank Leak - Source 140 Tank Leaks ***Tank Leak - Source | Owner: | 250 - K&G Petroleum LLC, 9777 S. Yosemite St., LONE TREE, CO, 80124 | |
| Map # ► | Tank Details: | 6455-1 10000 gal. UST Contents: Gasoline Status: CLOSED | |
| AMOCO OIL #2150 8899 W COLFAX AVE, LAKEWOOD, 80215 Tank Leak - Source 140/ Tank Leaks TANKLEAL TANKLEA | Tank Details: | 6455-2 10000 gal. UST Contents: Gasoline Status: CLOSED | |
| Sala | Tank Details: | 6455-3 10000 gal. UST Contents: Gasoline Status: CLOSED | |
| Tank Leak - Source 140/ Tank Leaks Tank Leak - Source 139/ Tank Leaks Tank Leak - Source 140/ Tank | AMOCO OIL #2150 | Map#▶ | 82 |
| Satisfi ID: 00140-0005007 | 6990 W COLFAX AVE, LAK | EWOOD, 80215 ~0.00 mile | oa |
| Alternate Facility Name: AMOCO #2150 Event ID: 5359 Date Reported: 2/5/90 File Status: Open ADAM II CONSTRUCTION ADAM II CONSTRUCTION, 1475 PIERCE, LAKEWOOD, CO, 80226 Tank Details: No Tanks Reported ADAM II CONSTRUCTION ADAM II CONS | | | TANKLEAR |
| Event ID: 5359 Date Reported: 2/5/90 File Status: Open ADAM II CONSTRUCTION AT75 PIERCE, LAKEWOOD, CO, 80226 Registered Tank - Source 139/ TANKS Satisfi ID: 00139-0013222 Facility ID: 13945 Downer: 16452 - ADAM II CONSTRUCTION, 1475 PIERCE, LAKEWOOD, CO, 80226 Tank Details: No Tanks Reported ADAM II CONSTRUCTION ADAM II | | | |
| Date Reported: 2/5/90 File Status: Open ADAM II CONSTRUCTION | Alternate Facility Name: | AMOCO #2150 | |
| ADAM II CONSTRUCTION 1475 PIERCE, LAKEWOOD, CO, 80226 Registered Tank - Source 139/ TANKS TANK Satisfi ID: 00139-0013222 Facility ID: 13945 Owner: 16452 - ADAM II CONSTRUCTION, 1475 PIERCE, LAKEWOOD, CO, 80226 Tank Details: No Tanks Reported Map # ▶ -0.00 mile Tank Leak - Source 140/ Tank Leaks TANKLEAI Satisfi ID: 00140-0000253 Event ID: 267 Date Reported: 5/11/90 File Status: Closed UNKNOWN OWNER 6800 W COLFAX AVE, LAKEWOOD, CO, 80215 Registered Tank - Source 139/ TANKS TANK Satisfi ID: 00139-0005027 Facility ID: 5168 Owner: 9999 - UNKNOWN, UNKNOWN, ZIPCODE UNKNOWN, XX, 99999 Tank Details: 5168-1 4000 gal. UST Contents: Z Unknown Status: CLOSED Tank Details: 5168-2 6000 gal. UST Contents: Z Unknown Status: CLOSED Tank Details: 5168-2 6000 gal. UST Contents: Z Unknown Status: CLOSED | Event ID: | 5359 | |
| ADAM II CONSTRUCTION 1475 PIERCE, LAKEWOOD, CO, 80226 Registered Tank - Source 139/ TANKS TANK Satisfi ID: 00139-0013222 Facility ID: 13945 Owner: 16452 - ADAM II CONSTRUCTION, 1475 PIERCE, LAKEWOOD, CO, 80226 Tank Details: No Tanks Reported ADAM II CONSTRUCTION 1475 PIERCE, LAKEWOOD, 80226 Tank Leak - Source 140/ Tank Leaks Satisfi ID: 00140-0000253 Event ID: 267 Date Reported: 5/11/90 File Status: Closed Registered Tank - Source 139/ TANKS TANKLEAI 8C Registered Tank - Source 139/ TANKS TANKLEAI TANKLEAI Satisfi ID: 00139-0005027 Facility ID: 5168 Owner: 9999 - UNKNOWN, UNKNOWN, ZIPCODE UNKNOWN, XX, 99999 Tank Details: 5168-1 4000 gal. UST Contents: Z Unknown Status: CLOSED Tank Details: 5168-2 6000 gal. UST Contents: Z Unknown Status: CLOSED | Date Reported: | 2/5/90 | |
| Registered Tank - Source 139/TANKS Satisfi ID: 00139-0013222 | File Status: | Open | |
| Facility ID: 13945 Owner: 16452 - ADAM II CONSTRUCTION, 1475 PIERCE, LAKEWOOD, CO, 80226 Tank Details: No Tanks Reported | 1475 PIERCE, LAKEWOOD, | | |
| Owner: 16452 - ADAM II CONSTRUCTION, 1475 PIERCE, LAKEWOOD, CO, 80226 Tank Details: No Tanks Reported ADAM II CONSTRUCTION 1475 PIERCE, LAKEWOOD, 80226 Map # ▶ Tank Leak - Source 140/ Tank Leaks Tank Leak - Source 140/ Tank Leaks Tank Reported: 5/11/90 File Status: Closed UNKNOWN OWNER 6800 W COLFAX AVE, LAKEWOOD, CO, 80215 Map # ▶ Registered Tank - Source 139/ TANKS Satisfi ID: 00139-0005027 Facility ID: 5168 Owner: 9999 - UNKNOWN, UNKNOWN, ZIPCODE UNKNOWN, XX, 99999 Tank Details: 5168-1 4000 gal. UST Contents: Z Unknown Status: CLOSED Tank Details: 5168-2 6000 gal. UST Contents: Z Unknown Status: CLOSED | Satisfi ID: | 00139-0013222 | |
| ### Tank Details: No Tanks Reported ### ADAM II CONSTRUCTION 1475 PIERCE, LAKEWOOD, 80226 | Facility ID: | 13945 | |
| ADAM II CONSTRUCTION 1475 PIERCE, LAKEWOOD, 80226 Tank Leak - Source 140/ Tank Leaks Satisfi ID: 00140-0000253 Event ID: 267 Date Reported: 5/11/90 File Status: Closed UNKNOWN OWNER 6800 W COLFAX AVE, LAKEWOOD, CO, 80215 Registered Tank - Source 139/ TANKS TANK Satisfi ID: 00139-0005027 Facility ID: 5168 Owner: 9999 - UNKNOWN, UNKNOWN, ZIPCODE UNKNOWN, XX, 99999 Tank Details: 5168-1 4000 gal. UST Contents: Z Unknown Status: CLOSED Tank Details: 5168-2 6000 gal. UST Contents: Z Unknown Status: CLOSED | Owner: | 16452 - ADAM II CONSTRUCTION, 1475 PIERCE, LAKEWOOD, CO, 80226 | |
| Tank Leak - Source 140/ Tank Leaks Tank Leak - Source 140/ Tank | Tank Details: | No Tanks Reported | |
| Satisfi ID: 00140-0000253 Event ID: 267 Date Reported: 5/11/90 File Status: Closed UNKNOWN OWNER 6800 W COLFAX AVE, LAKEWOOD, CO, 80215 Registered Tank - Source 139/ TANKS TANK Satisfi ID: 00139-0005027 Facility ID: 5168 Owner: 9999 - UNKNOWN, UNKNOWN, ZIPCODE UNKNOWN, XX, 99999 Tank Details: 5168-1 4000 gal. UST Contents: Z Unknown Status: CLOSED Tank Details: 5168-2 6000 gal. UST Contents: Z Unknown Status: CLOSED | | · | 8b |
| Event ID: 267 Date Reported: 5/11/90 File Status: Closed Discrete Status: Closed Map # ▶ 6800 W COLFAX AVE, LAKEWOOD, CO, 80215 Registered Tank - Source 139/ TANKS TANK | | | TANKLEA |
| Date Reported: 5/11/90 File Status: Closed ### Closed ### Closed ### Closed ### Pagistered Tank - Source 139/ TANKS ### Facility ID: 00139-0005027 ### Facility ID: 5168 ### Owner: 9999 - UNKNOWN, UNKNOWN, ZIPCODE UNKNOWN, XX, 99999 ### Tank Details: 5168-1 4000 gal. UST Contents: Z Unknown Status: CLOSED ### Tank Details: 5168-2 6000 gal. UST Contents: Z Unknown Status: CLOSED | | | |
| ### Satisfi ID: 00139-0005027 ### Facility ID: 5168 Owner: 9999 - UNKNOWN, UNKNOWN, ZIPCODE UNKNOWN, XX, 99999 ### Tank Details: 5168-2 6000 gal. UST Contents: Z Unknown Status: CLOSED ### Tank Details: 5168-2 6000 gal. UST Contents: Z Unknown Status: CLOSED | | | |
| UNKNOWN OWNER Map # ▶ 6800 W COLFAX AVE, LAKEWOOD, CO, 80215 8c Registered Tank - Source 139/ TANKS Satisfi ID: 00139-0005027 Facility ID: 5168 Owner: 9999 - UNKNOWN, UNKNOWN, ZIPCODE UNKNOWN, XX, 99999 Tank Details: 5168-1 4000 gal. UST Contents: Z Unknown Status: CLOSED Tank Details: 5168-2 6000 gal. UST Contents: Z Unknown Status: CLOSED | Event ID: | 267 | |
| Registered Tank - Source 139/ TANKS TANK | Event ID: Date Reported: | 267 5/11/90 | |
| Registered Tank - Source 139/ TANKS TANK Satisfi ID: 00139-0005027 Facility ID: 5168 Owner: 9999 - UNKNOWN, UNKNOWN, ZIPCODE UNKNOWN, XX, 99999 Tank Details: 5168-1 4000 gal. UST Contents: Z Unknown Status: CLOSED Tank Details: 5168-2 6000 gal. UST Contents: Z Unknown Status: CLOSED | Event ID: Date Reported: | 267 5/11/90 | |
| Satisfi ID: 00139-0005027 Facility ID: 5168 Owner: 9999 - UNKNOWN, UNKNOWN, ZIPCODE UNKNOWN, XX, 99999 Tank Details: 5168-1 4000 gal. UST Contents: Z Unknown Status: CLOSED Tank Details: 5168-2 6000 gal. UST Contents: Z Unknown Status: CLOSED | Event ID: Date Reported: File Status: | 267 5/11/90 Closed Map # ▶ | 80 |
| Facility ID: 5168 Owner: 9999 - UNKNOWN, UNKNOWN, ZIPCODE UNKNOWN, XX, 99999 Tank Details: 5168-1 4000 gal. UST Contents: Z Unknown Status: CLOSED Tank Details: 5168-2 6000 gal. UST Contents: Z Unknown Status: CLOSED | Event ID: Date Reported: File Status: UNKNOWN OWNER | 267 5/11/90 Closed Map # ▶ | 8c |
| Owner: 9999 - UNKNOWN, UNKNOWN, ZIPCODE UNKNOWN, XX, 99999 Tank Details: 5168-1 4000 gal. UST Contents: Z Unknown Status: CLOSED Tank Details: 5168-2 6000 gal. UST Contents: Z Unknown Status: CLOSED | Event ID: Date Reported: File Status: UNKNOWN OWNER 6800 W COLFAX AVE, LAKE | 267 5/11/90 Closed Map # ▶ ~0.00 mile Registered Tank - Source 139/ TANKS | |
| Tank Details: 5168-1 4000 gal. UST Contents: Z Unknown Status: CLOSED Tank Details: 5168-2 6000 gal. UST Contents: Z Unknown Status: CLOSED | Event ID: Date Reported: File Status: UNKNOWN OWNER 6800 W COLFAX AVE, LAKE | 267 5/11/90 Closed Map # ▶ ~0.00 mile Registered Tank - Source 139/ TANKS 00139-0005027 | |
| Tank Details: 5168-2 6000 gal. UST Contents: Z Unknown Status: CLOSED | Event ID: Date Reported: File Status: UNKNOWN OWNER 6800 W COLFAX AVE, LAKE Satisfi ID: Facility ID: | 267 5/11/90 Closed Map # ▶ ~0.00 mile Registered Tank - Source 139/ TANKS 00139-0005027 5168 | |
| Ĭ | Event ID: Date Reported: File Status: UNKNOWN OWNER 6800 W COLFAX AVE, LAKE Satisfi ID: Facility ID: Owner: | 267 5/11/90 Closed Map # ▶ ~0.00 mile Registered Tank - Source 139/ TANKS 00139-0005027 5168 | |
| Tank Details: 5168-3 8000 gal. UST Contents: Z Unknown Status: CLOSED | Event ID: Date Reported: File Status: UNKNOWN OWNER 6800 W COLFAX AVE, LAKE Satisfi ID: Facility ID: Owner: | 267 5/11/90 Closed Map # ▶ ~0.00 mile Registered Tank - Source 139/ TANKS 00139-0005027 5168 9999 - UNKNOWN, UNKNOWN, ZIPCODE UNKNOWN, XX, 99999 | |
| š l | Event ID: Date Reported: File Status: UNKNOWN OWNER 6800 W COLFAX AVE, LAKE Satisfi ID: Facility ID: Owner: Tank Details: | 267 5/11/90 Closed Map # ▶ ~0.00 mile Registered Tank - Source 139/ TANKS 00139-0005027 5168 9999 - UNKNOWN, UNKNOWN, ZIPCODE UNKNOWN, XX, 99999 5168-1 4000 gal. UST Contents: Z Unknown Status: CLOSED | |

Detailed Findings - Mapped Sites (Cont.) TEXACO 8c 6800 W COLFAX AVE, LAKEWOOD, CO, 80215 ~0.00 mile TANK Registered Tank - Source 139/ TANKS Satisfi ID: 00139-0011498 Facility ID: 11900 Owner: 17520 - ANDYMLOPEZ, 4509 E EVANS #3, DENVER, CO, 80222 Tank Details: No Tanks Reported TEXACO Map # ▶ 8c 6800 W COLFAX AVE, LAKEWOOD, 80215 ~0.00 mile Tank Leak - Source 140/ Tank Leaks TANKLEAK Satisfi ID: 00140-0005232 Event ID: 5600 1/14/91 Date Reported: File Status: Closed JACK JOHNSON AUTOMOTIVE Map # ▶ 8d 6900 W LAKEWOOD PL, LAKEWOOD, CO, 80215 ~0.00 mile Registered Tank - Source 139/ TANKS TANK Satisfi ID: 00139-0012456 Facility ID: 13026 17540 - JACK JOHNSON, 6900 LAKEWOOD PL, LAKEWOOD, CO, 80215 Owner: 13026-1 300 gal. UST Contents: 6 - Used Oil (Waste Oil) Status: CLOSED Tank Details: JACK JOHNSON AUTOMOTIVE Map # ▶ 8d ~0.00 mile 6900 LAKEWOOD PL, LAKEWOOD, 80215 Tank Leak - Source 140/ Tank Leaks TANKLEAK Satisfi ID: 00140-0005125 Event ID: 5487 Date Reported: 2/4/94 File Status: Closed AMC CANCER RESEARCH CENTER Map # ▶ 8e 1600 PIERCE ST, DENVER, CO, 80214 ~0.00 mile Registered Tank - Source 139/ TANKS TANK Satisfi ID: 00139-0005607 Facility ID: 5763 17701 - UNKNOWN, UNKNOWN, ZIPCODE UNKNOWN, XX, 99999 Owner: Tank Details: No Tanks Reported AMC CANCER RESEARCH CENTER Map # ▶ 8e 1600 PIERCE ST, DENVER, 80214 ~0.00 mile Tank Leak - Source 140/ Tank Leaks **TANKLEAK** Satisfi ID: 00140-0007999 Event ID: 9170 3/26/03 Date Reported:

Detailed Findings - Mapped Sites (Cont.) (Cont.) 8e File Status: Closed AMC CANCER RESEARCH CENTER Map # ▶ 8e 1600 PIERCE ST, DENVER, CO 80214 ~0.00 mile Conditionally Exempt Small Quantity Generator - Source 145/ RCRIS Generator Satisfi ID: 00145-0005069 RCRA Handler ID: COD983777582 Contact: STEPHANIE BRIGGS 1600 PIERCE ST, DENVER, CO 80214 3032393467 NOT APPLICABLE NON-PROFIT ORGANIZATION Owner: RCRIS Activity: 28-JUN-1991 - Conditionally Exempt Generator Activity RCRIS Violations: None WOLFE MILLER/JCRSII SHOP CTR Map # ▶ 8f 6469 W COLFAX AVE, DENVER, CO 80214 ~0.00 mile Subject to Corrective Action - Source 145/ RCRIS CORRACT 00145-0002132 Satisfi ID: RCRA Handler ID: COD102536489 Contact: MARTY AMBLE 1777 S HARRISON ST #P2, DENVER, CO 80210 3038308301 WOLFE MILLER Owner: **ROSE CLEANERS** Operator: **CORRACT Event:** 12-MAR-2002 - RFI IMPOSITION **CORRACT Event:** 09-MAY-2002 - RFI IMPOSITION 09-MAY-2002 - RFI APPROVED **CORRACT Event:** CORRACT Event: 09-MAY-2002 - REMEDY DECISION **CORRACT Event:** 09-MAY-2002 - CMI WORKPLAN APPROVED **CORRACT Event:** 09-MAY-2002 - CA PROCESS IS TERMINATED-REMEDIAL ACTIVITIES COMPLETE CORRACT Event: 09-MAY-2002 - CORRECTIVE MEASURES DESIGN APPROVED 09-MAY-2002 - CMS WORKPLAN APPROVED CORRACT Event: **CORRACT Event:** 09-MAY-2002 - NO EVENT DESCRIPTION AVAILABLE CORRACT Event: 09-MAY-2002 - NO EVENT DESCRIPTION AVAILABLE 09-MAY-2002 - RFI WORKPLAN APPROVED **CORRACT Event:** CORRACT Area: SOIL RCRIS Activity: 23-FEB-1995 - Small Quantity Generator Activity RCRIS Activity: 19-APR-2001 - Not a Generator RCRIS Activity: 26-JUL-2001 - Not a Generator RCRIS Violations: None AMERICAN SCALE Map # ▶ 9 8590 W 14TH AVE, LAKEWOOD, CO, 80215 ~0.00 mile Registered Tank - Source 139/ TANKS TANK Satisfi ID: 00139-0015152 Facility ID: 16055 Owner: 19168 - AMERICAN SCALE, 8590 W 14TH AVE, LAKEWOOD, CO, 80215 Tank Details: 16055-1 1000 gal. UST Contents: Gasoline Status: CLOSED

Detailed Findings - Mapped Sites (Cont.) (Cont.) 9 Tank Details: 16055-2 2000 gal. UST Contents: Gasoline Status: CLOSED Tank Details: 16055-4 1000 gal. LPG Contents: LPG Status: OPEN AMERICAN SCALE Map # ▶ 9 8590 W 14TH AVENUE, LAKEWOOD, 80215 ~0.00 mile **TANKLEAK** Tank Leak - Source 140/ Tank Leaks Satisfi ID: 00140-0008122 Event ID: 9304 Date Reported: 8/7/03 File Status: Open TVN CONOCO Map # ▶ 10a 1690 WADSWORTH BLVD, LAKEWOOD, CO, 80215 ~0.00 mile TANK Registered Tank - Source 139/ TANKS Satisfi ID: 00139-0000239 Facility ID: 244 17739 - TVN CONOCO, 9888 CRESTONE MOUNTAIN, LITTLETON, CO, Owner: 244-1 4000 gal. UST Contents: 2 - Unleaded Mid-Grade (MUL) Status: Tank Details: CLOSED Tank Details: 244-2 4000 gal. UST Contents: 3 - Unleaded Premium (PUL) Status: CLOSED Tank Details: 244-3 6000 gal. UST Contents: 1 - Unleaded Regular (RUL) Status: CLOSED TVN CONOCO Map # ▶ 10a 1690 WADSWORTH BLVD, LAKEWOOD, 80215 ~0.00 mile Tank Leak - Source 140/ Tank Leaks **TANKLEAK** Satisfi ID: 00140-0007853 Event ID: 8995 Date Reported: 7/22/02 File Status: Open ROTH INVESTMENT CO PROPERTY Map # ▶ 10b 1841 WADSWORTH BLVD, LAKEWOOD, CO, 80215 ~0.00 mile TANK Registered Tank - Source 139/ TANKS Satisfi ID: 00139-0007131 Facility ID: 7334 5899 - ROTH INVESTMENT CO, PO BOX 16302, DENVER, CO, 80216 Owner: Tank Details: 7334-1 1000 gal. UST Contents: Gasoline Status: CLOSED ROTH MEDICAL INC FACILITY Map # ▶ 10b 1841 WADSWORTH BLVD, LAKEWOOD, CO, 80215 ~0.00 mile Registered Tank - Source 139/ TANKS TANK 00139-0012969 Satisfi ID: Facility ID: 13624 Owner: 17213 - ROTH MEDICAL INC FACILITY, 1841 WADSWORTH BLVD, LAKEWOOD, CO, 80215 Tank Details: No Tanks Reported

Detailed Findings - Mapped Sites (Cont.)

| ROTH MEDICAL INC 1841 WADSWORTH E | FACILITY BLVD, LAKEWOOD, 80215 | Map # ► ~0.00 mile | 10b |
|--------------------------------------|-----------------------------------|------------------------------------|----------|
| | | Tank Leak - Source 140/ Tank Leaks | TANKLEAK |
| Satisfi ID: | 00140-0003810 | | |
| Event ID: | 4085 | | |
| Date Reported: | 1/24/96 | | |
| File Status: | Closed | | |

| 10TH & HARLAN ADDRESS NOT REPOR | | lap # ► ·0.00 mile | 11 |
|------------------------------------|--|-----------------------|------------|
| | Waste or Fill Site - Source 70/ CO Old L | Landfills | SOLIDWASTE |
| Satisfi ID: | 00070-0001590 | | |
| Source Name: | CO Old Waste Sites | | |
| Source Description: Site Type: | "In the early 1980's the Hazardous Materials Waste Management Division conducted a survey of staff members and local Agencies. The information gathered was compiled in 1984 for sites that were known or thought to have waste issues. This information is not complete and generally not very definitive or verifiable. This data became the Solid Waste Historical Data. The data is not maintained and has not been since the late 1980's. The Hazardous Materials Waste Management Division is not responsible and shall not be liable to the user for damages of any kind arising out of the use of this data or information." | | |
| Fill Material: | REFUSE. | | |
| Comments: | POSSIBLE METHANE PROBLEM. | | |

| | FENTON ST; SOUTH OF 13TH AVE AND C&S RR, , CITY NOT REPORTED, CO | Map # ► ~-0.58 mile | 12 |
|-------------------------|--|------------------------|------------|
| | Waste or Fill Site - Source 70/ C | O Old Landfills | SOLIDWASTE |
| Satisfi ID: | 00070-0000655 | | |
| Source Name: | Denver CO Old Fill Sites | | |
| Source Description: | "From a list of sites identified in 2000 using old files | | |
| Agency Landfill ID: | 110 | | |
| Township Range Section: | 4S-69W-01NE | | |
| Confidence in Location: | HIGH | | |
| Site Type: | ARTIFICIAL FILL. INCLUDES EMBANKMENTS, DAMS, AND OTHER ENGINEERED FILLS; COMPACTED LANDFILLS, AND UNCOMPACTED RUBBISH DUMPS. CONFIDENCE IN THIS INFO: HIGH. | | |
| Fill Material: | DOMESTIC REFUSE: NO. CONSTRUCTION DEBRIS: NO. LIQUIDS: NO HAZARDOUS WASTE: NO. INDUSTRIAL WASTE: NO. ARTIFICIAL FILL UNKNOWN: NO. CLAY, SILT, SAND, GRAVEL AND A VARIETY OF DEB CONSISTING OF WOOD, BRICK, CONCRETE, METAL, PLASTIC, GLAST VEGETAT | RIS | |
| Satisfi Comment: | Mapped by City and County of Denver | | |

| VILLA ITALIA SHOI 7200 W ALAMEDA | PPING CENTER AVE, LAKEWOOD, CO, 80226 AVE, LAKEWOOD, CO, 80226 AVE, LAKEWOOD, CO, 80226 | 13 |
|-------------------------------------|--|--------|
| | Registered Tank - Source 139/ TANK | S TANK |
| Satisfi ID: | 00139-0000603 | |
| Facility ID: | 620 | |
| Owner: | 2108 - EQUITABLE LIFE ASSURANCE SOCIETY, 234 GODDARD BLVD, KING OF PRUSSIA, PA, 19406 | |

| | | | 13 |
|---|---|---|----------------|
| Tank Details: | 620-1 560 gal. UST Contents: 4 - Diesel Statu | us: CLOSED | |
| MONTGOMERY WAR | | Map # ▶ | 13 |
| 7200 W ALAMEDA A\ | /E, LAKEWOOD, CO, 80226 | ~0.00 mile | |
| | | Registered Tank - Source 139/ TANKS | TANK |
| Satisfi ID: | 00139-0003565 | | |
| Facility ID: | 3679 | | |
| Owner: | 3765 - MONTGOMERY WARD, 39201 FREMOI 94538 | NT BLVD, FREMONT, CA, | |
| Tank Details: | 3679-1 500 gal. UST Contents: 6 - Used Oil (V | Waste Oil) Status: CLOSED | |
| JC PENNEY | | Map # ▶ | |
| 7200 W ALAMEDA A\ | VE, LAKEWOOD, CO, 80226 | ~0.00 mile | 13 |
| | | Registered Tank - Source 139/ TANKS | TANK |
| Satisfi ID: | 00139-0004347 | | |
| Facility ID: | 4473 | | |
| Owner: | 2925 - JC PENNEY CO, PO BOX 10001, DALL | AS, TX, 75301 | |
| Tank Details: | 4473-1 550 gal. UST Contents: 6 - Used Oil (V | Naste Oil) Status: CLOSED | |
| BRIDGESTONE-FIRE | STONE INC | Map#▶ | |
| | /E, LAKEWOOD, CO, 80226 | ~0.00 mile | 13 |
| | | Registered Tank - Source 139/ TANKS | TANK |
| Satisfi ID: | 00139-0011723 | | |
| Facility ID: | 12164 | | |
| Owner: Tank Details: | 16818 - BRIDGESTONE-FIRESTONE INC, 120 AKRON, OH, 44317 No Tanks Reported | 00 FIRESTONE PKWY, | |
| Tank Details. | 140 Taliks Reported | | |
| | | | |
| BRIDGESTONE-FIRE | STONE INC | Map # ▶ | 40 |
| | STONE INC /E, LAKEWOOD, 80226 | Map # ► ~0.00 mile | 13 |
| 7200 W ALAMEDA A\ | VE, LAKEWOOD, 80226 | • | 13 TANKLEAK |
| 7200 W ALAMEDA AV | VE, LAKEWOOD, 80226 00140-0000132 | ~0.00 mile | |
| Satisfi ID: | 00140-0000132 139 | ~0.00 mile | |
| Satisfi ID: Event ID: Date Reported: | 00140-0000132 139 10/8/92 | ~0.00 mile | |
| Satisfi ID: Event ID: Date Reported: | 00140-0000132 139 | ~0.00 mile | |
| Satisfi ID: Event ID: Date Reported: File Status: | 00140-0000132 139 10/8/92 Closed | ~0.00 mile Tank Leak - Source 140/ Tank Leaks Map # ▶ | TANKLEAK |
| Satisfi ID: Event ID: Date Reported: File Status: | 00140-0000132 139 10/8/92 Closed | ~0.00 mile Tank Leak - Source 140/ Tank Leaks | |
| Satisfi ID: Event ID: Date Reported: File Status: VILLA ITALIA SHOPP 7200 W ALAMEDA AV | 00140-0000132 139 10/8/92 Closed | ~0.00 mile Tank Leak - Source 140/ Tank Leaks Map # ▶ | TANKLEAK |
| Satisfi ID: Event ID: Date Reported: File Status: VILLA ITALIA SHOPP 7200 W ALAMEDA AV | 00140-0000132 139 10/8/92 Closed PING CENTER VE, LAKEWOOD, 80226 | ~0.00 mile Tank Leak - Source 140/ Tank Leaks Map # ▶ ~0.00 mile | TANKLEAK |
| Satisfi ID: Event ID: Date Reported: File Status: VILLA ITALIA SHOPP 7200 W ALAMEDA AV Satisfi ID: Event ID: | 00140-0000132 139 10/8/92 Closed PING CENTER VE, LAKEWOOD, 80226 00140-0002205 2379 | ~0.00 mile Tank Leak - Source 140/ Tank Leaks Map # ▶ ~0.00 mile | TANKLEAK |
| Satisfi ID: Event ID: Date Reported: File Status: VILLA ITALIA SHOPP 7200 W ALAMEDA AV Satisfi ID: Event ID: | 00140-0000132 139 10/8/92 Closed PING CENTER VE, LAKEWOOD, 80226 | ~0.00 mile Tank Leak - Source 140/ Tank Leaks Map # ▶ ~0.00 mile | TANKLEAK |
| Satisfi ID: Event ID: Date Reported: File Status: VILLA ITALIA SHOPP 7200 W ALAMEDA AV Satisfi ID: Event ID: Date Reported: | 00140-0000132 139 10/8/92 Closed PING CENTER VE, LAKEWOOD, 80226 00140-0002205 2379 | ~0.00 mile Tank Leak - Source 140/ Tank Leaks Map # ▶ ~0.00 mile | TANKLEAK |
| Satisfi ID: Event ID: Date Reported: File Status: | 00140-0000132 139 10/8/92 Closed PING CENTER VE, LAKEWOOD, 80226 00140-0002205 2379 4/10/90 | ~0.00 mile Tank Leak - Source 140/ Tank Leaks Map # ▶ ~0.00 mile | TANKLEAK |

Detailed Findings - Mapped Sites (Cont.) (Cont.) 13 Tank Leak - Source 140/ Tank Leaks TANKLEAK Satisfi ID: 00140-0003398 Event ID: 3646 Date Reported: 12/30/91 File Status: Open MONTGOMERY WARD AUTO Map # ▶ 13 ~0.00 mile 7200 W ALAMEDA AVE, LAKEWOOD, 80226 Tank Leak - Source 140/ Tank Leaks TANKLEAK Satisfi ID: 00140-0004569 Event ID: 4893 Date Reported: 12/3/93 File Status: Closed VILLA CLEANERS Map # ▶ 13 ~0 00 mile 7200 W ALAMEDA AVE, BLDG #405, LAKEWOOD, CO 80226 CORRACT Subject to Corrective Action - Source 145/ RCRIS 00145-0000305 Satisfi ID: RCRA Handler ID: CO0000912139 IN KIM 7200 W ALAMEDA AVE, BLDG #405, LAKEWOOD, CO 80226 Contact: 3039355433 Owner: IN SUK KIM 23-FEB-2000 - NOTICE OF CONTAMINATION **CORRACT Event:** CORRACT Event: 25-MAR-2003 - NO EVENT DESCRIPTION AVAILABLE 03-APR-2003 - RFI IMPOSITION CORRACT Event: **CORRACT Event:** 03-APR-2003 - HUMAN EXPOSURES CONTROLLED DETERMINATION-YES, APPLICABLE AS OF THIS DATE **CORRACT Event:** 03-APR-2003 - RFI APPROVED CORRACT Event: 03-APR-2003 - RELEASE TO GW CONTROLLED DETERMINATION-YES, APPLICABLE AS OF THIS DATE 03-APR-2003 - CA PROCESS IS TERMINATED-NO FURTHER ACTION **CORRACT Event: CORRACT Area: ENTIRE FACILITY** RCRIS Activity: 28-OCT-1994 - Conditionally Exempt Generator Activity RCRIS Activity: 14-AUG-2002 - Not a Generator **RCRIS Violations: COLORADO LACE CLEANERS** Map # ▶ 13 7200 W ALAMEDA AVE, DENVER, CO 80226 ~0.00 mile See RCRIS Activity below - Source 145/ RCRIS Other Satisfi ID: 00145-0002769 RCRA Handler ID: COD980956841 TED FONK 200 E SEVENTH AVE, DENVER, CO 80203 3038371336 Contact: Owner: COLORADO LACE & DRY CLEANING CO., INC. RCRIS Activity: 24-JAN-1994 - Not a Generator RCRIS Violations: None

Detailed Findings - Mapped Sites (Cont.) MONTGOMERY WARD #1748 AUTO CTR 13 7200 WEST ALAMEDA, LAKEWOOD, CO 80226 ~0.00 mile See RCRIS Activity below - Source 145/ RCRIS Other Satisfi ID: 00145-0005678 RCRA Handler ID: COD983792086 Contact: JIM ALLEN 7200 WEST ALAMEDA, LAKEWOOD, CO 80226 3039376456 Owner: MONTGOMERY WARD & COMPANY RCRIS Activity: 27-APR-1992 - Conditionally Exempt Generator Activity RCRIS Activity: 14-AUG-2002 - Not a Generator RCRIS Violations: None BRIDGESTONE FIRSTONE INC Map # ▶ 13 7200 WEST ALEMEDA AVENUE, LAKEWOOD, CO 80226 ~0.00 mile See RCRIS Activity below - Source 145/ RCRIS Other Satisfi ID: 00145-0006284 RCRA Handler ID: COD983798182 KATHLEEN SCHEUTZOW 7200 WEST ALEMEDA AVENUE, LAKEWOOD, Contact: CO 80226 2163796386 **EQUITABLE LIFE ASSURANCE SOCIER** Owner: RCRIS Activity: 20-NOV-1992 - Not a Generator RCRIS Violations: None AGFA/VILLA ITALIA UNIT H-22 Map # ▶ 13 7200 WEST ALAMEDA UNIT H-22, LAKEWOOD, CO 80226 ~0.00 mile See RCRIS Activity below - Source 145/ RCRIS Other 00145-0007800 Satisfi ID: RCRA Handler ID: COR000014530 Contact: DENNIS HALLEY 7200 WEST ALAMEDA UNIT H-22, LAKEWOOD, CO 80226 3039342777 Owner: **EQUITABLE LIFE ASSURANCE** RCRIS Activity: 20-OCT-1999 - Not a Generator RCRIS Violations: None **BELMAR** Map # ▶ 13 7200 W ALAMEDA AVE SUITE 410, LAKEWOOD, CO 80226 ~0.00 mile Conditionally Exempt Small Quantity Generator - Source 145/ RCRIS Generator Satisfi ID: 00145-0008156 RCRA Handler ID: COR000204032 EPA Facility ID: Contact: THOMAS GOUGEON 1430 WYNKOOP ST SUITE 100, DENVER, CO 80202 3035730050 Owner: CONTINUUM LAKEWOOD DEV CO LLC RCRIS Activity: 14-AUG-2002 - Conditionally Exempt Generator Activity RCRIS Violations: None

| | Database S | ources | |
|----------|--|--|--|
| Category | 1 mile search | radius | |
| CORRACT | | overy Act (RCRA), ary, cleaning up release a subset of the la Protection Agency, total facility.htm and by Agency: | the owners or operators of these eases. Nationwide, there are EPA's Resource Conservation & Office of Solid Waste |
| | Last Requested: 04/06/07 | y Contact: | Tony Selle |
| NPL/= | Source: 138 / CERCLIS The National Priority List (NPL) are either proposed to be or are in the process of being of Superfund Program. Nationwide, there are approximatel the EPA's Comprehensive Environmental Response, Col | leaned up under the y 1,600 Superfund supensation & Liabil Protection Agency, | e direction of the US EPA sites. NPL sites are a subset of ity Information System |
| | | , , , | Monthly None |
| NPL/= | Source: 116 / SPL There is no State Priority List (SPL) the state seems to place in the same category as NPL si Tailing Remedial Action) sites, one is a NRDS site (Natural Cleanup Site (Non-Superfund). Thousands of UMTRA "will tailings were used as sand in concrete, roadbase, tre remediated in Durango, Grand Junction, Fruita, Palisade unidentified tailings may still remain in and around these not publicly available and was not searched for this report the CDPHE Grand Junction office. See www.cdphe.state Agency Name: CDPHE - CO Dept of Public Health & E | es. Eighteen of the ral Resource Damay ricinity properties" h nches, bricks, etc. Gunnison, Maybel communities. CDP t. Property-specifice.co.us/hm/rptailng. | em are UMTRA (Uranium Mill ges Site), and one is a Private ave also been identified where Such properties have been I, Naturita and Rifle, but some IHE's list of vicinity properties is information is available through html. |
| | Agency Website: www.cdphe.state.co.us/hm/rp_gen.a | • | |
| | Agency Updated: 06/30/06 Update | ed by Agency: | No set schedule None |
| NPL/= | Source: 11 / Denver Radium Although the Denver Radincludes 68 locations grouped into 11 Operable Units sprumber of scattered locations, Satisfi treats this NPL site visit the Denver Radium web site at: www.cdphe.state.cc Agency Name: US EPA - United States Environmental Agency Website: www.epa.gov/region08/sf/shtk/index.http://www.cdphe.state.co.us/hm/rpd | ead throughout met as a separate sour .us/hm/rpdenrad.as Protection Agency, html AND | tro Denver. Because of the large ce. For more information, please sp |
| | | | Monthly None |

| Database Sources (Cont.) | | | |
|--------------------------|--|--|--|
| Category | 1 mile search radius (Cont.) | | |
| SOLIDWASTE | , , | | |
| | Agency Updated: 02/06/03 Updated by Agency: Never Satisfi Obtained: 02/06/03 Agency Contact: Varies Last Requested: 02/06/03 | | |
| SOLIDWASTE | Source: 144 / CO CDPHE Landfills These solid waste facilities have received permits from the state. The facilities may be open or closed. Agency Name: CDPHE - CO Dept of Public Health & Environment, Hazardous Materials & Waste Mgmt Div Agency Website: www.cdphe.state.co.us/hm/cp_gen.asp#cp_swu | | |
| | Agency Updated: 06/01/07 Updated by Agency: No set schedule Satisfi Obtained: 06/01/07 Agency Contact: Mira Neumiller Last Requested: 06/01/07 | | |
| Category | 1/2 mile search radius | | |
| TSD | Source: 145 / RCRIS Facilities that Treat, Store or Dispose of hazardous waste (TSD sites) are regulated under the Resource Conservation & RecoveryAct (RCRA). Nationwide, there are approximately 2,000 TSD facilities. TSD sites are a subset of the Resource Conservation & Recovery Information System (RCRIS). Agency Name: US EPA - United States Environmental Protection Agency, Office of Solid Waste Agency Website: www.epa.gov/epaoswer/hazwaste/ca/facility.htm Agency Updated: 06/06/07 Updated by Agency: Monthly Satisfi Obtained: 06/06/07 Agency Contact: Tony Selle Last Requested: 04/06/07 | | |
| CERCLIS/= | Source: 138 / CERCLIS The Comprehensive Environmental Response, Compensation, & Liability Information System (CERCLIS) identifies potential and confirmed hazardous waste sites that are being assessed by EPA for possible inclusion on the National Priority List (NPL). If a site does not qualify for the NPL, it is removed from CERCLIS and archived on the No Further Remedial Action Planned (NFRAP) list. There are over 11,000 CERCLIS sites nationwide. Agency Name: US EPA - United States Environmental Protection Agency, Superfund Program Agency Website: http://www.epa.gov/superfund/sites/cursites/index.htm Agency Updated: 04/27/07 Updated by Agency: Monthly Satisfi Obtained: 04/27/07 Agency Contact: None | | |
| CERCLIS/= | Last Requested: 01/10/07 Source: 141 / NFRAP The No Further Remedial Action Planned (NFRAP) database identifies sites where assessment has been completed and EPA has determined that no further steps will be taken to list the site on the National Priority List (NPL). This may mean that: a) no contamination was found: b) contamination was removed; or c) contamination was not serious enough to qualify for the NPL. Nationwide, there are over 33,000 NFRAP sites. NFRAP sites are synonymous with Archived CERCLIS sites. Agency Name: US EPA - United States Environmental Protection Agency, Superfund Program Agency Website: http://www.epa.gov/superfund/sites/arcsites/index.htm Agency Updated: 05/07/07 Updated by Agency: Monthly Satisfi Obtained: 05/07/07 Agency Contact: None Last Requested: 05/07/07 | | |

| Database Sources (Cont.) | | | | |
|--------------------------|--|--|--|--|
| Category | y 1/2 mile search radius (Cont.) | | | |
| TANKLEAK | Source: 23 / LUST Trust Tanks Suspected tank leaks have been discovered at these sites, but the facility responsible for the leak has not been identified. The state's investigation and search for responsible parties is paid for out of the state's Leaking Underground Storage Tank (LUST) Trust fund. Agency Name: Colorado Dept of Labor & Employment, Division of Oil & Public Safety, State Fund Section Agency Website: http://oil.cdle.state.co.us/OIL/Fund/fund_home.asp Agency Updated: 01/01/00 Updated by Agency: Database Closed | | | |
| | Satisfi Obtained: 11/16/02 Agency Contact: Wendy Shoup Last Requested: 11/15/02 | | | |
| TANKLEAK | Source: 140 / Tank Leaks These are above-ground and underground storage tank leaks that have been reported to the state. Agency Name: Colorado Dept of Labor & Employment, Division of Oil & Public Safety, Oil Inspectors Section Agency Website: http://costis.cdle.state.co.us/home.asp Agency Updated: 05/01/07 Updated by Agency: Frequently Satisfi Obtained: 05/01/07 Agency Contact: Wendy Shoup | | | |
| VCL/= | Last Requested: 05/01/07 Source: 134 / CO VCL VCUP Colorado's Voluntary Cleanup List (VCL) identifies sites where owners have submitted for state approval either a Voluntary Cleanup Plan (VCUP) or a request for a No Action Determination (NAD). The state's cleanup decisions are based on existing standards and the proposed use of the property. Owners are responsible for the cleanup and verification. Agency Name: CDPHE - CO Dept of Public Health & Environment, Hazardous Materials & Waste Mgmt Div | | | |
| | Agency Website: www.cdphe.state.co.us/hm/rpvoluntarycleanup.asp Agency Updated: 04/18/07 Updated by Agency: No set schedule Satisfi Obtained: 04/18/07 Agency Contact: Mark Walker Last Requested: 04/18/07 | | | |
| VCL/= | Source: 137 / Federal Brownfields Management System The Brownfields Management System (BMS) is the official EPA database of the Brownfields Program. Property-level information contains basic location data about a physical area being targeted within the overall grant. More detailed information about each property is captured including information about specific tracts within a property, and includes data regarding zoning, former use(s), contaminants, affected media, and assessment, cleanup and redevelopment activities. Although the more detailed information is not available for download, it can be viewed at the web address below. Agency Name: US EPA - United States Environmental Protection Agency, Brownfields Management System | | | |
| | Agency Website: http://www.epa.gov/enviro/html/bms/index.html Agency Updated: 04/26/07 Updated by Agency: No set schedule | | | |
| | Agency Updated: 04/26/07 Updated by Agency: No set schedule Satisfi Obtained: 04/26/07 Agency Contact: None Last Requested: 04/26/07 | | | |
| Category | 1/4 mile search radius | | | |
| TANK | Source: 139 / TANKS These are above-ground and underground storage tanks that have been registered with the state. Agency Name: Colorado Dept of Labor & Employment, Division of Oil & Public Safety, Oil Inspectors Section Agency Website: http://costis.cdle.state.co.us/home.asp | | | |
| | Agency Updated: 05/01/07 Updated by Agency: Frequently Satisfi Obtained: 05/01/07 Agency Contact: Wendy Shoup Last Requested: 05/01/07 | | | |
| SPILL | Source: 135 / ERNS The Emergency Response Notification System (ERNS) contains data on all releases of oil and hazardous substances reported to the National Response Center (NRC) and to the EPA since 1986. The information is usually called in by a person associated with the facility or vehicle that had the release, although government agencies and the public at large may also call. All calls are recorded without regard for their significance or accuracy, and information is often sketchy. Nationwide, approximately 30-35,000 reports are recorded every year. Agency Name: US EPA - United States Environmental Protection Agency, National Response Center (NRC) Agency Website: www.nrc.uscg.mil/wdbcgi/wdbcgi.exe/WWWUSER/WEBDB.foia_query.show_parms | | | |
| | Agency Updated: 04/20/07 Updated by Agency: Annually Satisfi Obtained: 04/20/07 Agency Contact: None Last Requested: 04/20/07 | | | |

| Database Sources (Cont.) | | | | |
|---|---|---|------------------------------------|--|
| Category 1/4 mile search radius (Cont.) | | | | |
| GENERATOR | Source: 145 / RCRIS These facilities generate hazardous waste and are regulated under the Resource Conservation & Recovery Act (RCRA). Generators are a subset of the Resource Conservation & Recovery Information System (RCRIS). Agency Name: US EPA - United States Environmental Protection Agency, Office of Solid Waste Agency Website: www.epa.gov/epaoswer/hazwaste/ca/facility.htm | | | |
| | Agency Updated: 06/06/07 Satisfi Obtained: 06/06/07 Last Requested: 04/06/07 | Updated by Agency: Agency Contact: | Monthly Tony Selle | |
| AUL/= | Source: 136 / CO Environmental Real Covenants List CDPHE has the authority to approve requests to restrict the future use of a property using an enforceable agreement called an environmental real covenant. When a contaminated site is not cleaned up completely, land use restrictions may be used to ensure that the selected cleanup remedy is adequately protective of human health and the environment. Environmental covenants are available for review under the Colorado Open Records Act in the Hazardous Materials and Waste Management Division Records Center. Agency Name: CDPHE - CO Dept of Public Health & Environment, Hazardous Materials & Waste Mgmt Div Agency Website: http://www.cdphe.state.co.us/hm/envcovenants.asp | | | |
| | Agency Updated: 04/25/07 Satisfi Obtained: 04/25/07 Last Requested: 04/25/07 | Updated by Agency: Agency Contact: | No set schedule None | |
| AUL/= | Source: 142 / Federal Institutional Control Tracking System The EPA's Institutional Control Tracking System (ICTS) is currently limited to controls that are in place at Superfund sites. Institutional controls are typically administrative measures, such as groundwater use restrictions and property use restrictions, intended to prevent exposure to contamination that is not going to be removed from a site. Deed restrictions are normally recorded to document the controls. Agency Name: US EPA - United States Environmental Protection Agency, Institution Control Tracking System Agency Website: No website available | | | |
| | Agency Updated: 05/02/07 Satisfi Obtained: 05/02/07 Last Requested: 05/02/07 | Updated by Agency: Agency Contact: | No set schedule Michael Bellott | |
| AUL/= | Source: 143 / Federal Engineering Controls The EPA's Institutional Control Tracking System (ICTS) also tracks engineering controls at Superfund sites. Engineering controls are typically engineered systems, such as caps, liners, and slurry walls, intended to prevent exposure to contamination that is not going to be removed from a site. Agency Name: US EPA - United States Environmental Protection Agency, Institution Control Tracking System Agency Website: No website available | | | |
| | Agency Updated: 05/02/07 Satisfi Obtained: 05/02/07 Last Requested: 05/02/07 | Updated by Agency: Agency Contact: | No set schedule Michael Bellott | |
| OTHER | Source: 145 / RCRIS These facilites are listed on the Resource Conservation & Recovery Information System (RCRIS) but don't fit into the category of CORRACTS, TSDs, or Generators. Many of these facilities are on the list simply because they notified EPA that they did NOT generate hazardous waste. Others are hazardous waste Transporters, Non-Notifiers (facilities suspected of handling hazardous waste without proper authorization), former Generators, etc. Agency Name: US EPA - United States Environmental Protection Agency, Office of Solid Waste | | | |
| | Agency Website: www.epa.gov/epaoswer. Agency Updated: 06/06/07 Satisfi Obtained: 06/06/07 Last Requested: 04/06/07 | /hazwaste/ca/facility.htm Updated by Agency: Agency Contact: | Monthly Tony Selle | |