

### US 6 and Wadsworth Boulevard Environmental Assessment

Public Hearing July 22, 2009





### Welcome

The mission of the Colorado Department of Transportation (CDOT) is to provide the best multi modal transportation system for Colorado that most effectively moves people, goods, and information.







### **Presentation Outline**

- Project Background
- National Environmental Policy Act (NEPA)
  Process and Schedule
- CDOT's Proposed Action (Build Alternative)
- Environmental Resources, Impacts, and Mitigation
- Next Steps





# **Project Background**





## **Project Participants**

### **Sponsoring Agencies**



**Colorado Department of Transportation** 



**Federal Highway Administration** 

### **Cooperating Agency**



### **Partnering Agency**



#### **Consultant Team**







### **Project Purpose**




Improve safety and operational efficiency, meet current and future traffic demands, and support multi-modal connections at the US 6 and Wadsworth interchange and along Wadsworth between 4th and 14th Avenues.









# National Environmental Policy Act (NEPA) Process and Schedule





# Essential Elements of National Environmental Policy Act (NEPA)

- Scoping
- Purpose and Need
- Alternatives Analysis
- Identify Impacts
- Determine Mitigation
- Document Findings
- Make Decision End of Study





## **Study Schedule**



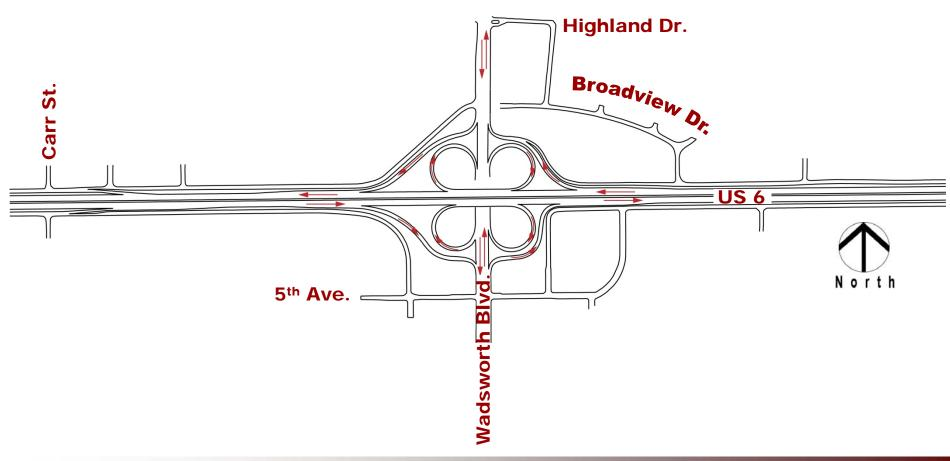


# CDOT's Proposed Action (Build Alternative)





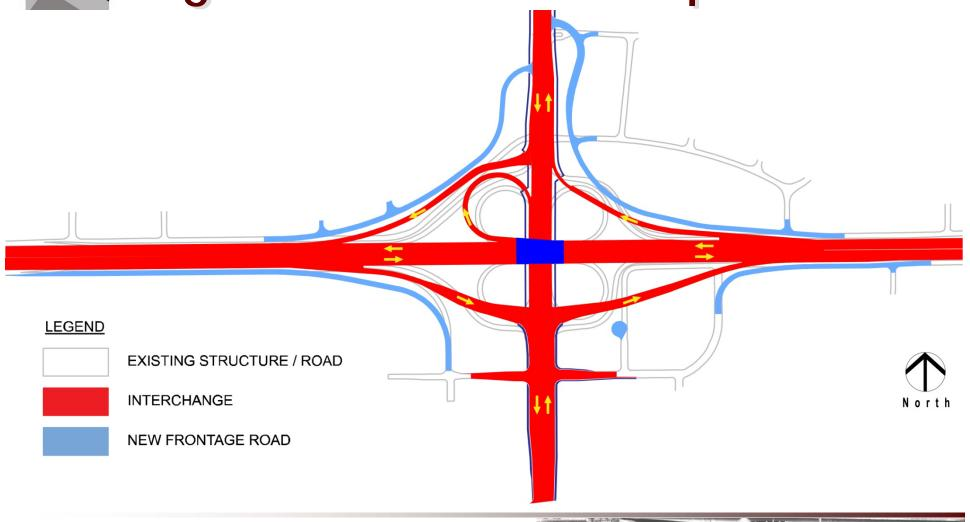
# **Existing Interchange**







**Tight Diamond with Loop** 

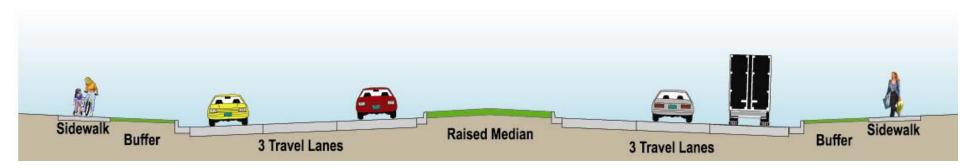






### Wadsworth Boulevard

- Six through travel lanes from 4th to 14th Avenues
  - Three northbound
  - Three southbound
- Raised median
- Detached sidewalk







### **Transportation Improvements**

#### Reduced congestion

- Significant congestion reduction on Wadsworth
- Interchange expected to improve recognized "choke point" on US 6 traffic flow

### Improved safety and driver comfort

- Access management on Wadsworth
- No weaving conflicts; longer on and off ramps at interchange





### Transportation Improvements (cont'd)

- Improved bicycle and pedestrian safety and mobility
  - Sidewalks along Wadsworth and through interchange area
- Improved frontage road system
  - Reduces neighborhood cut-through traffic
- Improved transit connections and operations







# **Environmental Resources** and Impacts





# Environmental Resources Analyzed in Detail in the EA Document

- Transportation
- Pedestrians and Bicyclists
- Noise
- Relocations/Right-of-Way
- Socioeconomics
- Environmental Justice (Minority and Low-Income Populations)

- Land Use
- Historic Properties
- Hazardous Materials
- Floodplains
- Water Quality / Water Resources
- Wetlands

Most effects of the Build Alternative would be beneficial, especially after consideration of mitigation measures.



### Noise

- Severe existing and projected future noise levels (75+ decibels)
  - Existing noise levels measured
  - FHWA's Traffic Noise Model (TNM) used to predict future noise levels with and without the project
- Noise levels warrant mitigation
- Variety of measures considered
- Noise walls determined to be appropriate control measure
- Proposed noise walls will benefit ~380 residences at an estimated cost of \$4.8 million





# **Proposed Noise Wall Locations**







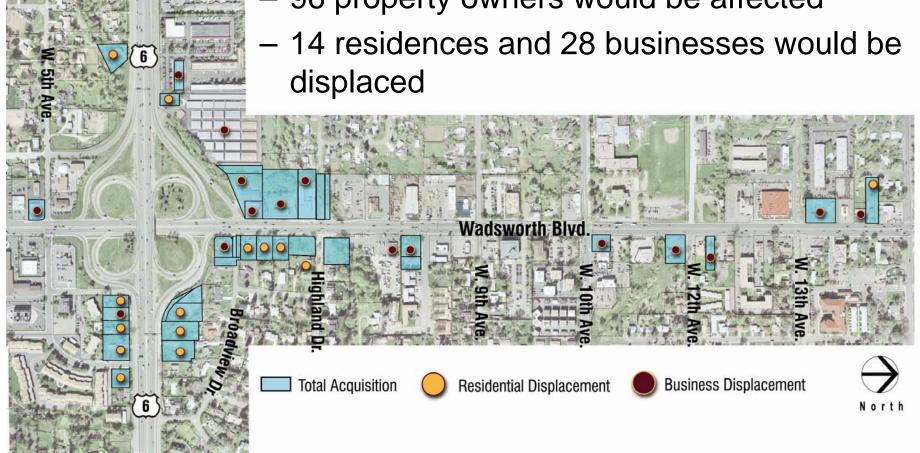
## **Noise Wall Aesthetics**





# Right-of-Way and Relocations

- Build Alternative would require property acquisition adjacent to US 6 and Wadsworth
  - 96 property owners would be affected





### Right-of-Way and Relocations (cont'd)

- The extent of right-of-way acquisitions is subject to final design
- All acquisitions and relocations will comply fully with the Uniform Relocation Assistance and Real Property Acquisition Policy Act of 1970
- Right-of-way acquisition schedule unknown





### **Historic Properties**

- Properties eligible for National Register of Historic Places
  - Nine commercial and residential properties
- Three historic districts identified
  - Jefferson County Open School campus
  - Green Acres neighborhood
  - Meadowlark Hills neighborhood






# Historic Properties Include Homes and Businesses







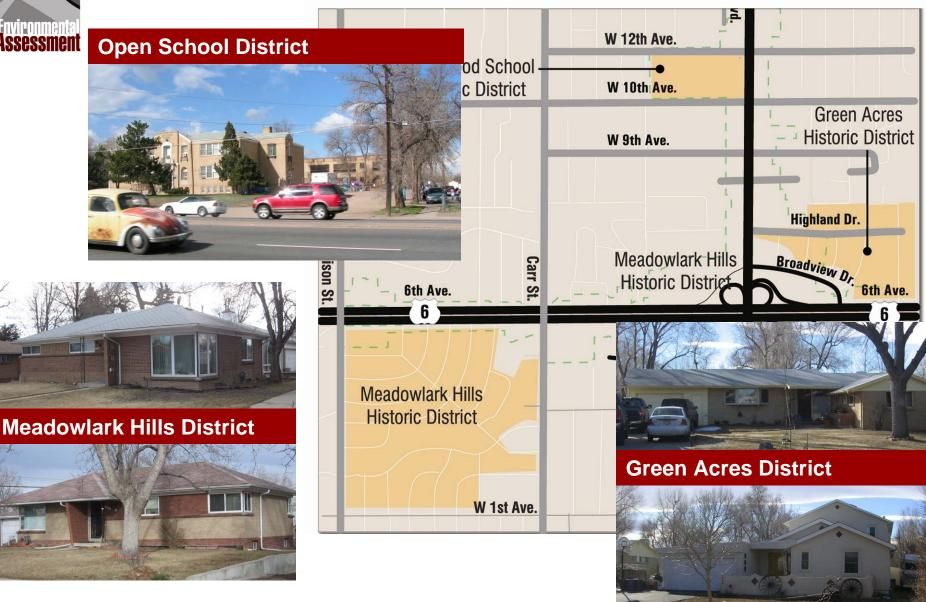








### **Historic Districts**





### Effects to Historic Properties

- Adverse impacts to four historic properties
  - Four historic homes northeast of interchange would be acquired
- Significant impacts to other historic properties avoided through design modification
- Mitigation of adverse impacts
  - Memorandum of Agreement with the Colorado State Historic Preservation Office and local historic preservation interests

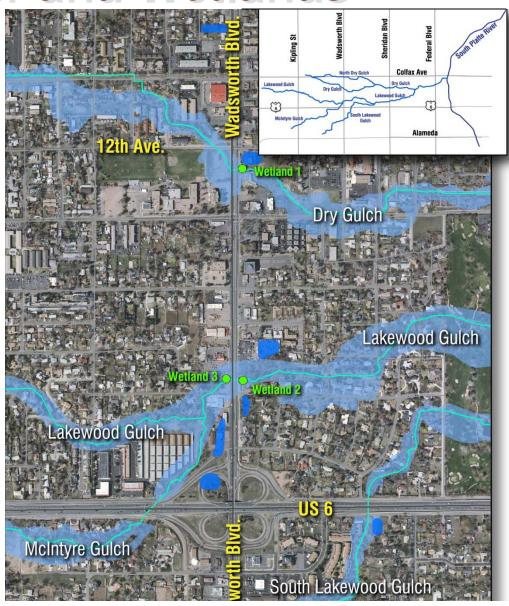




### **Surface Water and Wetlands**









# **Next Steps**





### **Next Steps**

- Consider public and agency comments
  - Comment period ends August 26, 2009
- Environmental Assessment Decision Document (Fall 2009) – End of Study
- Final Design, Right-of-Way Acquisition, and Construction
  - Anticipated costs exceed amount budgeted for the project
  - State and Federal revenues are down
  - Schedules dependent on funding





### How to Review & Comment on the EA

- Many ways to comment
- Welcome comments tonight but comment period extends through August 26, 2009
- Commenting tonight
  - Court Reporter in the Open House area
  - Comment Cards
  - Come up to the microphone after the break
- Other options after tonight's meeting





### **Comments and Questions**

- EA and Draft Section 4(f) Evaluation available
  - At the Reference Station in the Open House area
  - Electronically at www.US6Wadsworth.com
  - Hard copy at 6 locations
- Submit comments through August 26, 2009
  - Website www.US6Wadsworth.com
  - Mail to address on comment cards





# Providing Comments at the Microphone in the Council Chambers

- Speaker sign-up at the entrance
- Will call speakers in order of sign up
  - If you no longer wish to speak, let the Speaker
    Sign Up table know
  - If you haven't signed up, please do so during the break
- Each speaker will have up to 3 minutes to speak
- Provide your name and address
- Court reporter will record your comments; comments will also be videotaped





# Contact Information for Viewers at Home

- Visit the project website www.US6Wadsworth.com
- Contact Colleen Kirby Roberts,
  Public Involvement Manager

(720) 286-0914

Colleen.Roberts@CH2M.com





## Thank You for Coming

# We welcome your comments after a 5 minute break

