### 4<sup>th</sup> Street Bridge Project Public Information Meeting

February 20th, 2008

4:00 to 5:30 PM

#### Proposed Structure Information

**■ Twin Structures** 

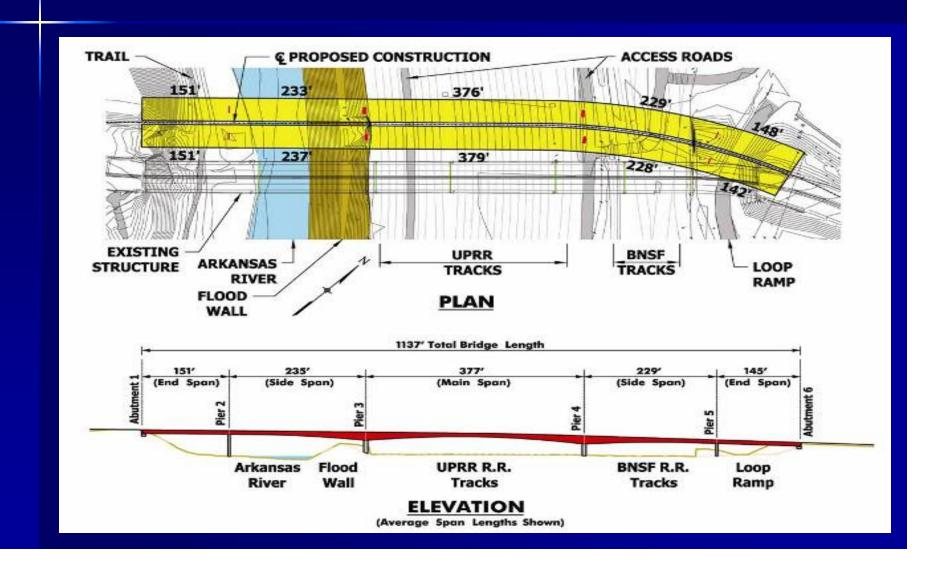
6-ft Separation

- Average Length: 1,137 feet
- 5 Spans

(151', 235', 378', 228', 145')

- Clear Spans:
  - Arkansas River & Levee
  - River Trail
  - UPRR & BNSF Yards (w/ pier between)
  - Loop Ramp Road

#### **Proposed Alignment**



# Proposed Alignment Aerial View



### **Existing 4th Bridge**



#### **Construction Signs**

- Obey ConstructionSigns
- Do NOT Stop on Pedestrian Path to Watch Construction
- Stay in Designated Areas



#### **Pedestrian Path Access**



#### **Pedestrian Path Access**

Pedestrian Path is delineated by orange construction fence



# Pedestrian Path Access at Kayak Park



# Construction Lay Down Area Next to Kayak Park



## Construction Traffic West End



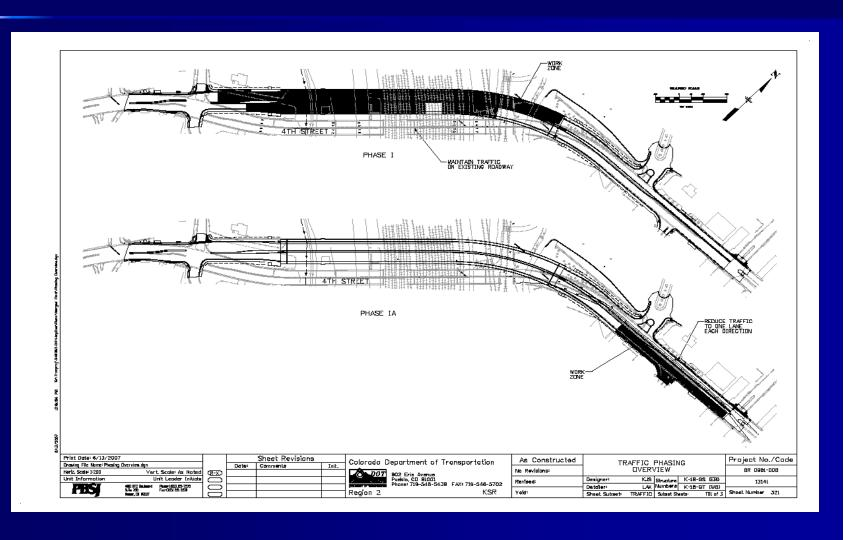
## Construction Traffic East End



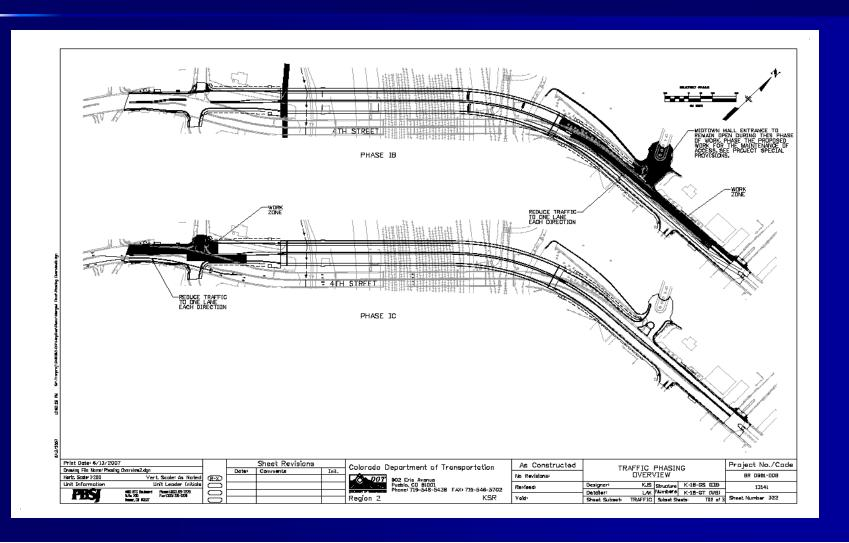
#### **Construction Traffic**



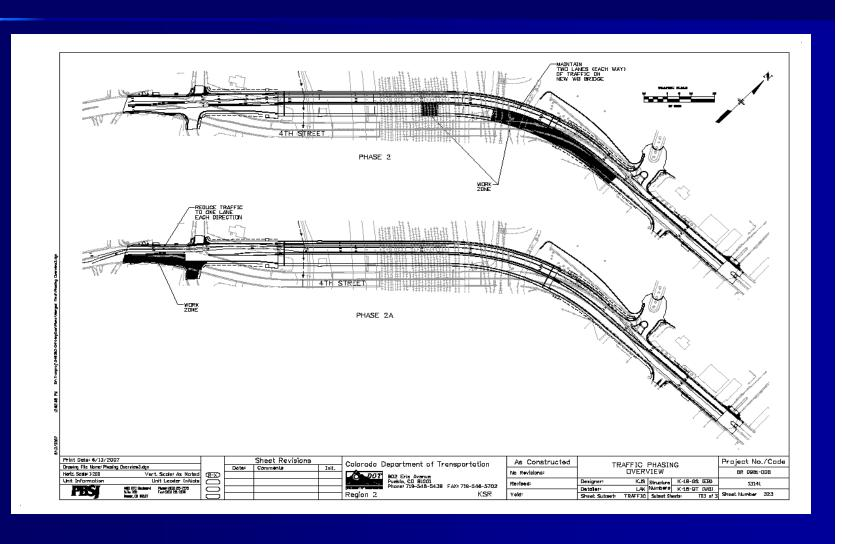
## Construction Traffic Phasing Phase I



# Construction Traffic Phasing I B&C



## Construction Traffic Phasing Phase II



# Demolition of old bridge pier foundation



# Installing sheet pile at the new WB bridge pier 2



# Earthwork activities along west side of 4th Street




# Demolition of house on Elmhurst Pl.



### House demolition complete



### 4<sup>th</sup> Street Bridge Monument Option A



### 4<sup>th</sup> Street Bridge Monument Option B



### 4<sup>th</sup> Street Bridge Monument Option C

