

Public Open House

May 26, 2015

City Auditorium



Speakers

- **Karen Rowe, CDOT Region 2 Transportation Director**
- Sallie Clark, El Paso County Commissioner
- Kathleen Krager, City of Colorado Springs
- □ Dave Watt, CDOT Project Director
- Mark Olsen, Kraemer North America



Executive Oversight Committee

- Randy Jenson Federal Highway Administration

- Richard Zamora CDOT Headquarters



I-25/Cimarron Interchange DESIGN-BUILD PROJECT COLORADO DEPARIMENT OF TRANSPORTATION

Project Management Team

- Nabil Haddad − CDOT Innovative Contracting
- Rob MacDonald Pikes Peak Area Council of Government
- Dahir Egal, George Jones Federal Highway Administration
- Andre Brackin El Paso County
- 🔈 Mark Scholfield Consultant PM
- 😡 Dave Poling Corridor Manager
- & Scott Asher Design Development Manager
- Lisa Streisfeld CDOT Environmental
- Robert Frei CDOT Environmental
- 🔈 Lisa Bachman Public Involvement



I-25/Cimarron Interchange DESIGN-BUILD PROJECT COLORADO DEPARTMENT OF TRANSPORTATION

Working Team Stakeholders (WTS)

- **Dave Watt CDOT Resident Engineer**
- & Lesley Mace CDOT Project Manager
- 🟿 Susan Edmondson Downtown Partnership, Mayor's Downtown Leadership Team
- k Keith King City of Colorado Springs City Council
- k Jim Rees Southwest Downtown Urban Renewal Authority
- & Gary Bradley Business Stakeholder
- Larry Small Fountain Creek Watershed, Flood Control & Greenway District
- David Lord Greenway Fund
- Welling Clark Organization of Westside Neighbors (OWN)
- & Les Gruen Transportation Commissioner
- & Craig Casper Pikes Peak Area Council of Government



I-25/Cimarron Interchange DESIGN-BUILD PROJECT COLORADO DEPARIMENT OF TRANSPORTATION

Aesthetics/Landscaping/Trails Technical Team

- Allen Beauchamp, Al Brody, Dave Van DerWege Bicycle Community
- ∀ictoria Chavez, Jennifer Irvine El Paso County Traffic
- Brett Iverson Colorado Springs Police Dept. Homeless Outreach Team
- k Chris Lieber City of Colorado Springs
- Dave Munger Council of Neighbors and Organizations
- 🗽 Elena Nunez Colorado Springs Utilities

- Nolan Schriner Land Planner / Architect
- Jon Severson Urban Single Track Project
- Larry Small Fountain Creek Watershed Flood Control & Greenway District
- 🗴 Kevin Shanks THK





Project Goals

- 1. Maximize overall safety, capacity and operation of the interchange and the surrounding transportation network within the Project budget.
- 2. Complete project construction to be fully operational by fall 2017.
- 3. Minimize impacts and inconvenience to the community, motorists, businesses, downtown and the public during construction.
- 4. Achieve an aesthetically-pleasing design compatible with current and future amenities and enhancements in and around the interchange.

Purpose and Benefits

- Provide six lanes on I-25
- k Improve Interchange Traffic Flow
- Improve Trail Connectivity



Project Overview

- The \$113 million project involves rebuilding the I-25 interchange between Colorado Avenue on the north and South Nevada Avenue to the south, 8th Street on the west and the Cimarron Street bridge over Fountain Creek to the east.
- Reproject will improve operations, correct existing safety and design deficiencies, and serve the anticipated short- and long-term travel demands in this area.
- When complete, this will be a high-functioning interchange that safely handles more vehicles and enhances multi-modal travel for those using I-25, US 24/Cimarron Street and the trail system along Monument and Fountain creeks.



Project Overview

- - ø Improved interstate and interchange operations and safety
 - ø Improved highway alignment, ramps, acceleration/deceleration lanes
 - ø New I-25 and US 24/Cimarron Street bridge structures
 - g Improved trail connectivity and aesthetic treatment
 - New connection between 8th Street and Cimarron Street to improve operations
- ₹ Trail, stream and offline work will begin summer 2015 with roadway construction scheduled to begin spring 2016.
- & Operational completion is planned by fall 2017.



I-25/Cimarron Interchange DESIGN-BUILD PROJECT COLORADO DEPARTMENT OF TRANSPORTATION

Mark Olsen, Kraemer North America



Meet the Contractor Team

k Kraemer North America:

- g Tim Maloney, Executive Management Team
- ø Mark Olsen, Project Manager
- ø Kassie Watson, Construction Manager
- g Stefan Hennig, Quality Manager
- Brent Bergin, Project Engineer
- ø Ben Garey, Project Engineer
- ল Rick Liburdi, Safety Manager

▼ Tsiouvaras Simmons Holderness (TSH)

- প্ল George Tsiouvaras, Executive Management Team
- ø Jeff Simmons, Design Project Manager, Structures Lead
- ø David Woolfall, Deputy Project Manager
- ø George Cotton, Stream / Waterway Restoration Manager
- g Brendan Carroll, Drainage and Water Quality Manager
- ន Alan Ross, Roadway Design Lead
- g Dan Logsdon, Traffic Design Lead

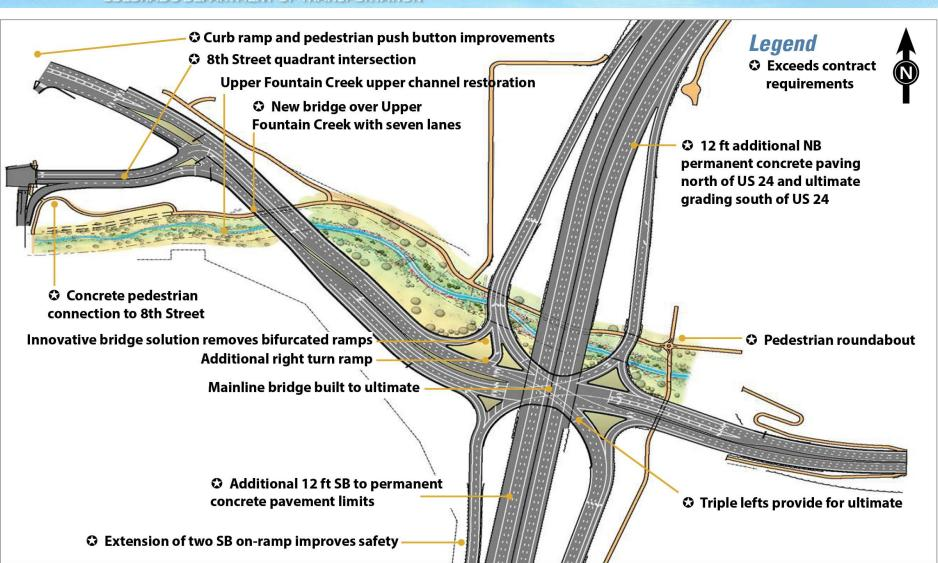






I-25/Cimarron Interchange DESIGN-BUILD PROJECT

COLORADO DEPARTMENT OF TRANSPORTATION






I-25/Cimarron Interchange DESIGN-BUILD PROJECT

COLORADO DEPARTMENT OF TRANSPORTATION



I-25/Cimarron Interchange DESIGN-BUILD PROJECT

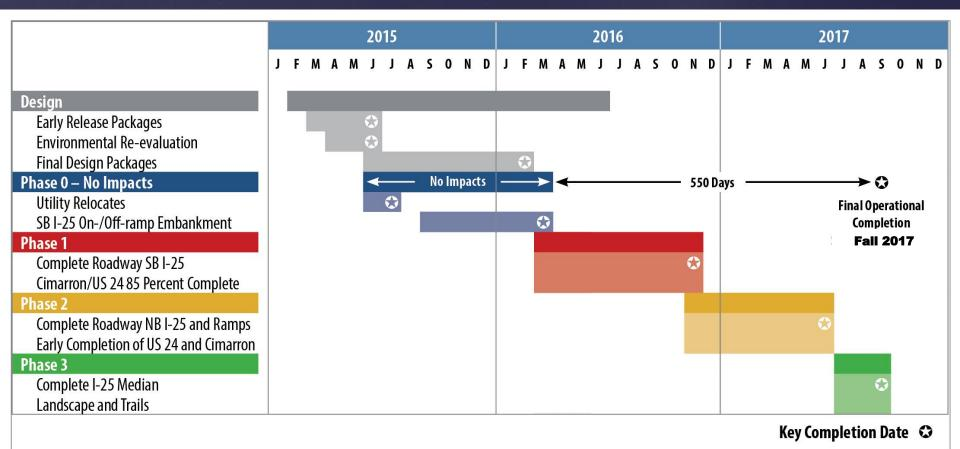
COLORADO DEPARTMENT OF TRANSPORTATION



1-25/Cimarron Interchange ESIGN-BUILD PROJECT

COLORADO DEPARTMENT OF TRANSPORTATION

Project Schedule




I-25/Cimarron Interchange DESIGN-BUILD PROJECT COLORADO DEPARTMENT DE TRANSPORTATION

Stream and Trail Enhancements

- Reconstruction of approximately 2,100 feet of Upper Fountain Creek, enhancing stream habitat
- Bicycle roundabout where Fountain and Monument creeks meet, improving safety, connectivity and aesthetics







I-25/Cimarron Interchange DESIGN-BUILD PROJECT COLORADO DEPARTMENT OF TRANSPORTATION

Schedule of Trail Impacts

- Midland Trail/I-25 Underpass
 - Closes permanently this summer
 - New alignment re-opens in Phase 3 of the project approximately June 2017
- Bear Creek Trail
 - Closes for approximately three months beginning late summer 2015
- Pikes Peak Greenway Trail
 - Timeframe of potential closures is to be determined
 - Either the east or west side of the trail will remain open throughout construction there will never be any extended full closures of both directions of this trail

We will provide clearly marked detours for any trail closures.





Proposed Trail Detours

Midland Trail Detour:

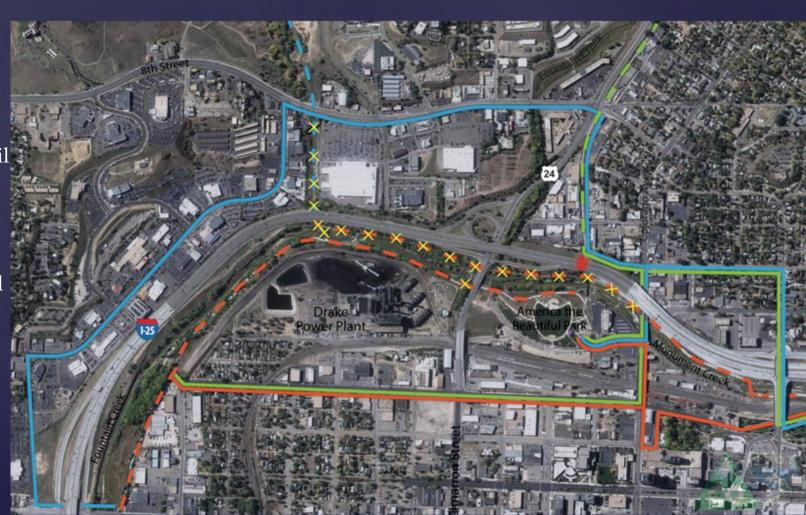
Green

Bear Creek Trail Detour:

• Blue

Pikes Peak Greenway Trail Detour:

Orange




I-25/Cimarron Interchange DESIGN-BUILD PROJECT COLORADO DEPARTMENTO OF TRANSPORTATION

Aesthetics

• Project stakeholders spent tremendous time and effort preparing the detailed architecture requirements for this project, which will be incorporated.









I-25/Cimarron Interchange DESIGN-BUILD PROJECT COLORADO DEPARIMENT OF TRANSPORTATION

8th Street and Cimarron Street Connection



https://www.youtube.com/watch?v=6ZNtV3Aflr



Information Stations

- Station 1: Project Overview
- Station 2: Aesthetics
- Station 3: Traffic Management
- Station 4: Trails/Creeks
- Station 5: 8th and Cimarron Connection

