# Twin Tunnels Design/Construction Technical Team Meeting #3

June 14, 2012 9:00AM – 12:00PM Elks Lodge 1600 Colorado Blvd. Idaho Springs, Colorado

FINAL





## **Agenda**

Step 1
Define Desired Outcomes
and Actions

- Introductions and Overview
- 2. Other Corridor Projects
- 3. Responses to Technical Team Issues
- 4. Outcomes from June 7 ALIVE/SWEEP meeting
- 5. Review proposed solutions for:
  - I-70 Retaining wall aesthetics
  - Rockfall mitigation
  - Enhancement identification process
- 6. Develop criteria for:
  - Impacts to recreational users
  - Infrastructure required in median
  - Coatings
  - Lighting
  - Signing
- Next Steps



Step 3 Establish Criteria

Step 4
Develop Alternatives and Options

Step 5
Evaluate, Select, and Refine
Alternatives and Options

Step 6
Finalize Documentation and Evaluation Process





# **Other Corridor Projects**

- Frontage Road
- Twin Tunnels EA
- Westbound Tunnel Repairs
- Rockfall Mitigation
- Expansion Joint Work
- Geotechnical Investigations





#### **Core Values**

- Safety
- Mobility
- Gateway
- Wildlife
- The Creek

- Destination
- History
- Constructability
- Inclusivity
- Schedule





# **Tentative Project Schedule**

- Package 1A
  - »Field Inspection Review Meeting July, 2012
  - »Final Office Review Meeting September, 2012
  - »Construction Notice to Proceed November, 2012
- Package 1B
  - »Field Inspection Review Meeting July/August, 2012
  - »Final Office Review Meeting October, 2012
  - »Construction Notice to Proceed November, 2012





# **Tentative Project Schedule**

- Package 2
  - »Field Inspection Review Meeting September, 2012
  - »Final Office Review Meeting December, 2012
  - »Construction Notice to Proceed March, 2013
- Package 3
  - »Field Inspection Review Meeting April, 2013
  - »Final Office Review Meeting May, 2013
  - »Construction Notice to Proceed August, 2013





# Responses to Technical Team Issues

- » Issues Affecting C.R. 314 Alignment and Walls near Hidden Valley
- » CSS Compliance documentation Appendix B
  - Project Team will provide quarterly updates
- » Proposed Twin Tunnels Technical Team (T4) meeting schedule
  - Plan to present aesthetic "packages" at key points

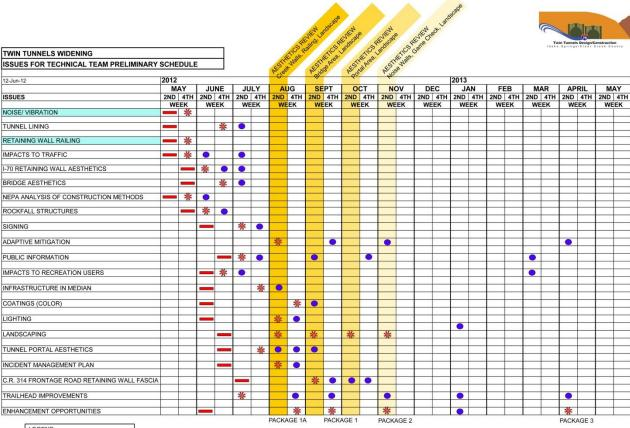




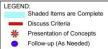
# **CSS Compliance – example new column**

Design Criteria	Was this Design Criterion met on this project?	Results of the Environmental Phase	Results of the Design Construction Phase
Corridor Design Character	Yes	The engineering of the road reflects the creek and the median.	Design refinements are remaining out of the 100 yr flood plain, maintaining the median and minimizing cut walls.
		The Aesthetic Guidelines must be considered.	Adherence to Aesthetic Guidelines is a key criteria of each design decision.
		The design of the portal should be simple and integrated	The portal design will be designed in accordance with the 106 Task Force and the "simple and integrated" criteria will be considered as part of the overall portal criteria.

#### **Issues Timeline**









#### Outcomes from June 7th ALIVE/SWEEP Meeting

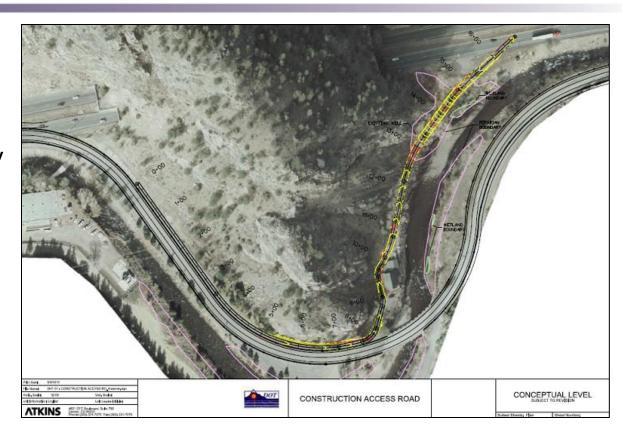
- SWEEP and ALIVE members support the approval process and the concept of the access road and the restoration mitigation
- SWEEP and ALIVE members support the permitting process for the stream crossing and the details of rockfall mitigation





## Portal Access Road: Proposal

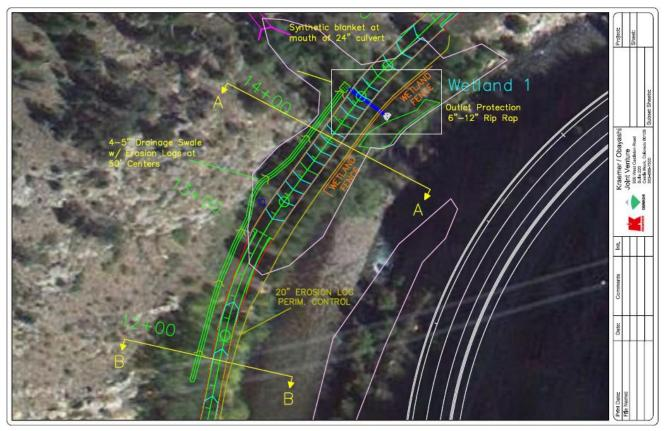
- Proposal: Construct access road beginning at the current West Portal, running through the Clear Creek property and up the embankment to the East Portal.
  - Construction beginning February 2013
  - » Restoration beginning in September 2013







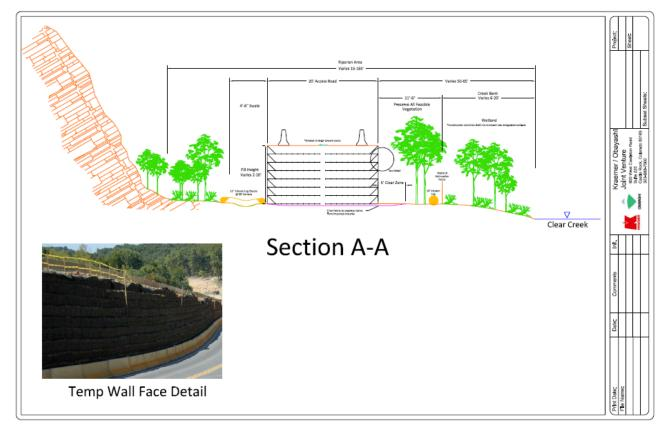
# Portal Access Road: Proposal







#### **Portal Access Road: Cross Section**







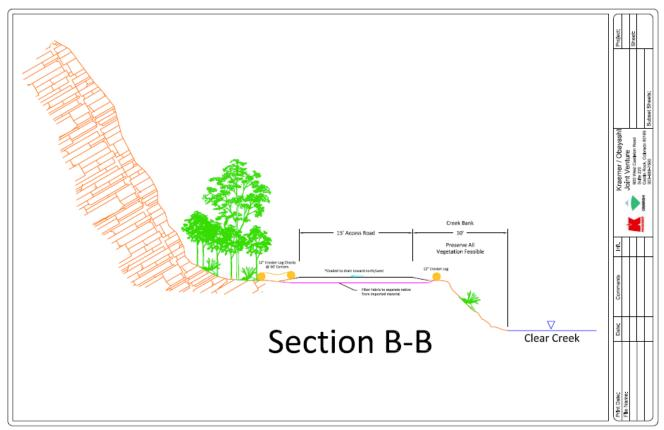
#### **Portal Access Road: Cross Section**







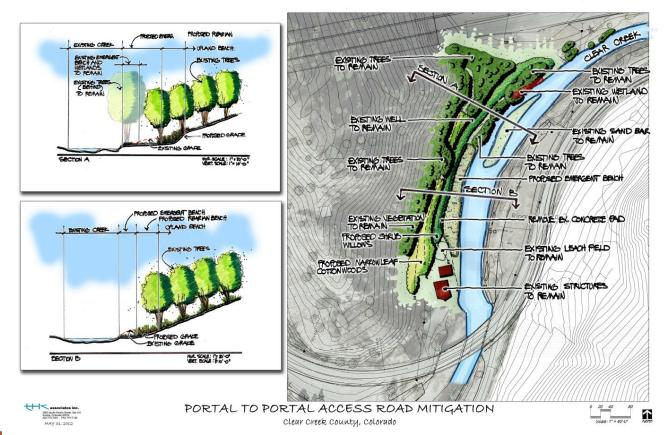
#### **Portal Access Road: Cross Section**







# **Portal Access Road: Mitigation Proposal**

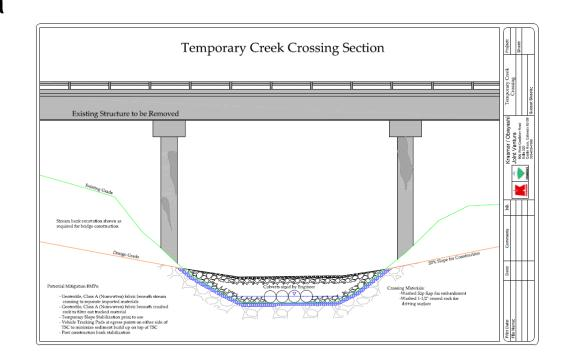






# **Creek Crossing: Proposal**

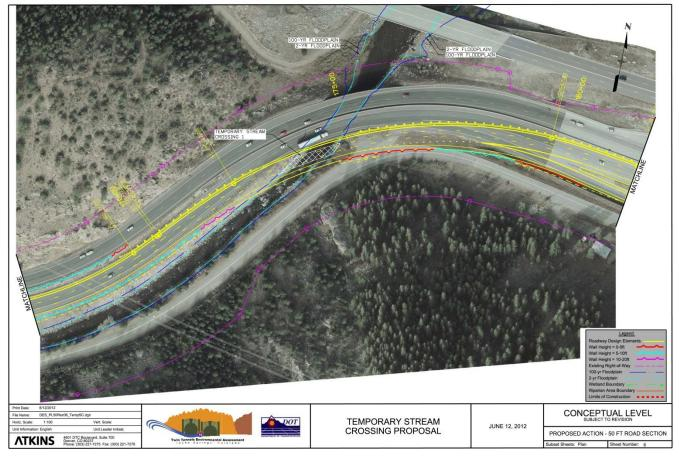
- Proposal: Provide a temporary creek crossing to assist with bridge construction and demolition
  - » Minimize schedule risk
  - » Minimize other potential impacts to natural resources







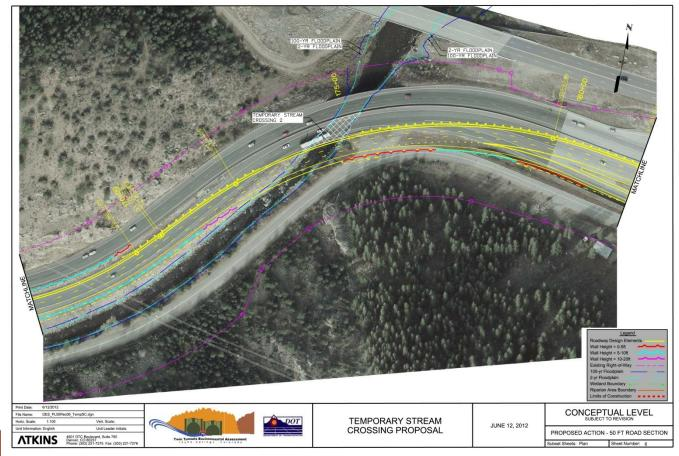
# **Creek Crossing: Phase 1**







# **Creek Crossing: Phase 2**







# Process and Measures for Applying Design Criteria

Fair / Better / Best Rating System

Fair Better Best

- Proposed by Project Team
- 2. Augmented by the Technical Team
- 3. Utilized by the Project Team to develop solutions
- Results presented to Technical Team
- 5. Technical Team offers feedback
- 6. As necessary, Project Team incorporates refinements





# Refinements: Impacts to Traffic

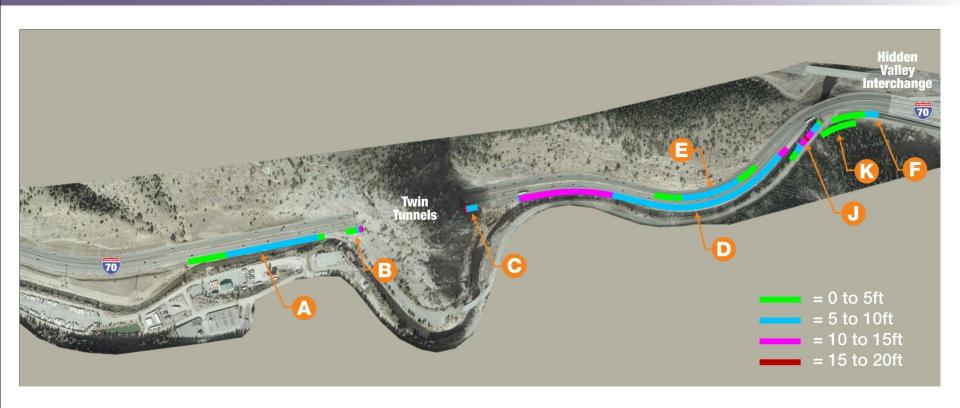
Beginning work on several traffic elements:

- » Maintenance of Traffic (MOT)
- » Incident Management Plan (IMP)
- » Intelligent Transportation Systems
- Developing MOT plan to minimize diversion onto frontage road and Idaho Springs
- Will test MOT strategies with rockfall investigations in July





# Twin Tunnels West Wall Locations







# Twin Tunnels East Wall Locations



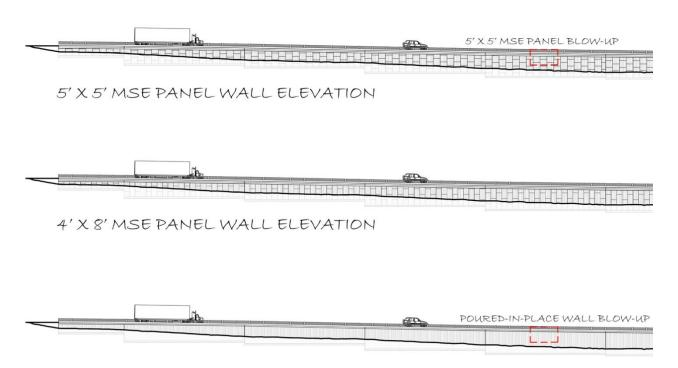




# **Proposed Solutions: I-70 Retaining Wall**



# **Proposed Solutions: Wall Elevations**

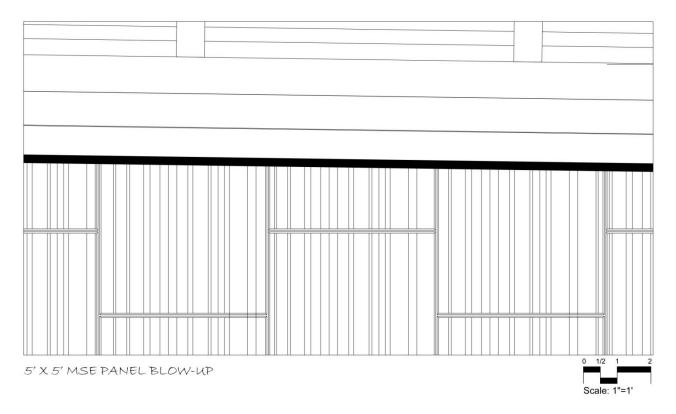








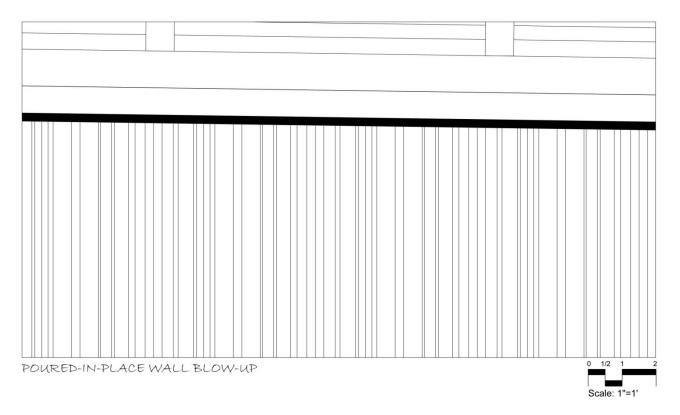
# **Proposed Solutions: Wall Elevations**








# **Proposed Solutions: Wall Elevations**







# **Proposed Solutions: Rock Fall Mitigation**



#### **Proposed Solutions: Enhancement Process**

- Construction elements required components of the transportation improvement project
- Mitigation elements required components to reduce impacts and restore areas impacted by the transportation project
- Enhancement(s) opportunities for the project partners to realize their vision by providing additional elements in the project area not required for construction or mitigation
  - Technical Team will be asked to develop a list of possible enhancement opportunities
  - » Technical Team will develop a prioritization process beginning with core value criteria plus custom criteria
  - Project Team will attempt to a) not preclude and b) incorporate into design where possible and cost neutral
    - Each enhancement will need to consider NEPA compliance requirements





# Criteria: Impacts to Recreational Users

- How well are impacts to recreational users minimized?
- How well is the duration of impacts to recreational users minimized?
- How well can local recreational destinations be accessed?





#### Criteria: Infrastructure in Median

- How well do the guardrail, revegetation, drainage structures and signing in the median meet the PEIS, CSS and EA commitments and blend with the visual conditions of the corridor?
- How well does it meet the requirements of the SCAP?








# **Criteria: Signage**

 How well does the signage blend with the visual condition of the corridor?

How well does this signing plan minimize the number of

sign structures?







# **Criteria: Lighting**

- How well does the lighting blend with the safety and wildlife condition of the corridor?
- How does lighting affect the visual condition of the corridor?







# **Criteria: Coatings (Color)**

- How easily are structure surfaces maintained?
- How compatible are the colors from the Frontage Road and I-70 project elements?





# **Next Steps**

#### Agenda for June 28th Technical Team Meeting

- Develop initial performance measures for:
  - » Landscaping
  - » Tunnel Portal Aesthetics
  - » Public Information
  - » Incident Management Plan
- Present proposed solutions that meet criteria for:
  - » I-70 Retaining Wall Aesthetics
  - » Tunnel Lining
  - » Bridge Aesthetics
  - » Impacts to Recreation Users
- Follow-up on previous solutions that meet criteria:
  - » Rockfall Mitigation





# **END OF PRESENTATION**



