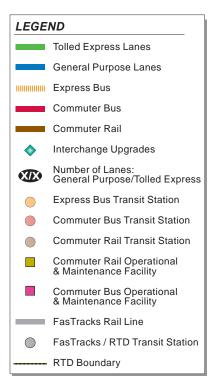
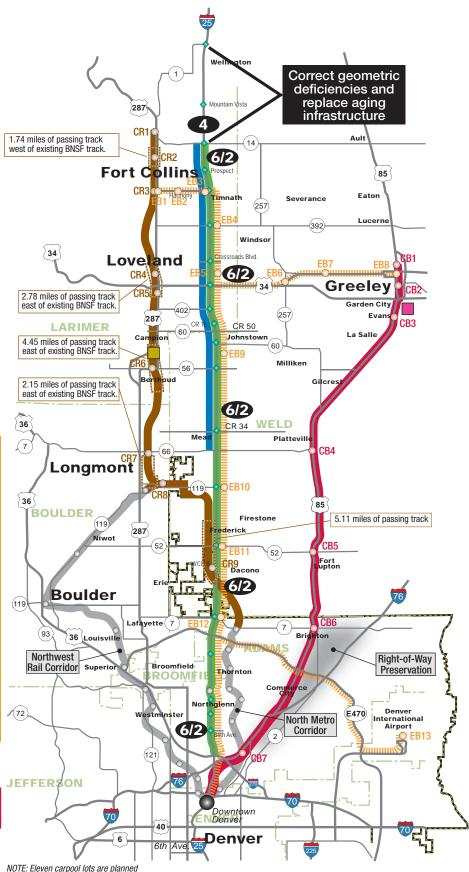
# Recommended Preferred Alternative





### TRANSIT STATION LOCATIONS

#### Commuter Rail Express Bus CR1 Fort Collins Downtown South Fort Collins Transit Transit Center - BNSF and Maple St. Center - US 287 and Harmony Rd. CSU - BNSF between Timberline - Harmony Rd. University Ave. and W. Pitkin and Timberline East Fort Collins - I-25 and South Fort Collins Transit Center - US 287 and Harmony Rd. Windsor - I-25 and SH 392 Harmony Rd. EB5 Crossroads - Loveland CR4 North Loveland - BNSF and between Crossroads Blvd. and US 34 Downtown Loveland -West Greeley - US 34 and BNSF and approximately 6th St. SH 257 Greeley - US 34 and 83rd CR6 Berthoud - BNSF and SH 56 Ave. Greeley Downtown Transfer CR7 North Longmont - BNSF and SH 66 Center - 8th Ave. and 8th St. Longmont - Sugar Mill, CR8 Berthoud - I-25 and SH 56 north of alignment, south of Firestone - I-25 and Rogers Rd. **EB10** SH 119 CR9 Erie - I-25 and CR 8 Frederick/Dacono - I-25 and SH 52 Commuter Bus Broomfield - I-25 and SH 7 EB13 DIA Greeley - US 85 and D St. CB<sub>2</sub> South Greeley - 8th Ave. and CB3 Evans - US 85 and 42nd St.



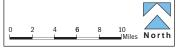


CR 14.5

CB<sub>5</sub>

Platteville - US 85 and Grand

Fort Lupton - US 85 and



Brighton - US 85 and SH 7

Commerce City - 69th and

along the corridor. Some will be

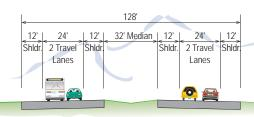
combined with Express Bus stations.

# Recommended Preferred Alternative

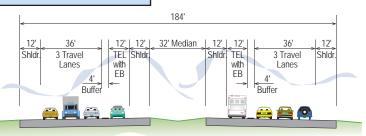
Existing Interchange Location	No-Action Configuration	Recommended Preferred Alternative
SH 1	Substandard Diamond	Reconstructed Diamond
Mountain Vista	Substandard Diamond	Reconstructed Diamond
SH 14	Substandard Partial Cloverleaf	Reconstructed Diamond
Prospect Road	Substandard Diamond	Reconstructed Diamond
Harmony Road	Standard Diamond	Reconstructed Diamond
SH 392	Substandard Diamond	Reconstructed Tight Diamond
Crossroads Boulevard	Substandard Diamond	Reconstructed Diamond
US 34	Substandard Partial Cloverleaf	Dual Directional / Diamond
SH 402	Substandard Diamond	Reconstructed Diamond
LCR 16	Substandard Off Ramps	Reconstructed Diamond
SH 60	Substandard Diamond	Reconstructed Diamond
SH 56	Substandard Diamond	Reconstructed Diamond
WCR 34	Substandard Diamond	Reconstructed Diamond
SH 66	Standard Diamond	No Improvement
SH 119	Standard Diamond	Bridge Widening
SH 52	Standard Diamond	Bridge Widening
WCR 8	Standard Diamond	Reconstructed Diamond
SH 7	Standard Diamond	Reconstructed Diamond
E-470	Fully Directional	No Improvement
144th Avenue	Standard Diamond	No Improvement
136th Avenue	Standard Diamond	No Improvement
120th Avenue	Standard Diamond	No Improvement
104th Avenue	Substandard Diamond	Structure Rehabilitation
Thornton Parkway	Substandard Diamond	Structure Rehabilitation
84th Avenue	Substandard Diamond	Structure Rehabilitation

### Congestion Management Elements

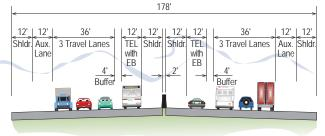
- Local Transit Service
- Carpool/Vanpool
- Incident Management Program
- Signal Coordination and Prioritization
- Ramp Metering
- Real-time Transportation Information
- Bicycle/Pedestrian Facilities
- Travel Demand Measures



SH 1 to SH 14 (4 General Purpose Lanes)



SH 14 to SH 7 (Tolled Express Lanes - Buffer Separated)



SH 7 to US 36 (Tolled Expess Lanes -Buffer Separatedwith Auxiliary Lanes)