# **Record of Decision 4: Appendix I**

## Environmental Data Resources (EDR) Regulatory Report

April 2017



I-25 NROD Loveland, CO 80538

Inquiry Number: 4708388.8s August 26, 2016

## EDR DataMap<sup>™</sup> Corridor Study



6 Armstrong Road, 4th floor Shelton, CT 06484 Toll Free: 800.352.0050 www.edrnet.com *Thank you for your business.* Please contact EDR at 1-800-352-0050 with any questions or comments.

#### **Disclaimer - Copyright and Trademark Notice**

This Report contains certain information obtained from a variety of public and other sources reasonably available to Environmental Data Resources, Inc. It cannot be concluded from this Report that coverage information for the target and surrounding properties does not exist from other sources. NO WARRANTY EXPRESSED OR IMPLIED, IS MADE WHATSOEVER IN CONNECTION WITH THIS REPORT. ENVIRONMENTAL DATA RESOURCES, INC. SPECIFICALLY DISCLAIMS THE MAKING OF ANY SUCH WARRANTIES, INCLUDING WITHOUT LIMITATION, MERCHANTABILITY OR FITNESS FOR A PARTICULAR USE OR PURPOSE. ALL RISK IS ASSUMED BY THE USER. IN NO EVENT SHALL ENVIRONMENTAL DATA RESOURCES, INC. BE LIABLE TO ANYONE, WHETHER ARISING OUT OF ERRORS OR OMISSIONS, NEGLIGENCE, ACCIDENT OR ANY OTHER CAUSE, FOR ANY LOSS OF DAMAGE, INCLUDING, WITHOUT LIMITATION, SPECIAL, INCIDENTAL, CONSEQUENTIAL, OR EXEMPLARY DAMAGES. ANY LIABILITY ON THE PART OF ENVIRONMENTAL DATA RESOURCES, INC. IS STRICTLY LIMITED TO A REFUND OF THE AMOUNT PAID FOR THIS REPORT. Purchaser accepts this Report "AS IS". Any analyses, estimates, raings, environmental risk levels or risk codes provided in this Report are provided for illustrative purposes only, and are not intended to provide, nor should they be interpreted as providing any facts regarding, or prediction or forecast of, any environmental risk for any property. Only a Phase I Environmental Site Assessment performed by an environmental professional can provide information regarding the environmental risk for any property. Additionally, the information provided in this Report is not to be construed as legal advice.

Copyright 2016 by Environmental Data Resources, Inc. All rights reserved. Reproduction in any media or format, in whole or in part, of any report or map of Environmental Data Resources, Inc., or its affiliates, is prohibited without prior written permission.

EDR and its logos (including Sanborn and Sanborn Map) are trademarks of Environmental Data Resources, Inc. or its affiliates. All other trademarks used herein are the property of their respective owners.

### TARGET PROPERTY INFORMATION

### ADDRESS

LOVELAND, CO 80538 LOVELAND, CO 80538

### DATABASES WITH NO MAPPED SITES

No mapped sites were found in EDR's search of available ("reasonably ascertainable ") government records within the requested search area for the following databases:

### FEDERAL RECORDS

Proposed NPL         Proposed National Priority List Sites           Delisted NPL         National Priority List Deletions           NPL LIENS         Federal Superfund Liens           SEMS         Superfund Enterprise Management System           LIENS 2         CERCLA Lien Information           RCRA-LQG         RCRA - Large Quantity Generators           US ENG CONTROLS         Engineering Controls Sites List           US INST CONTROL         Sites with Institutional Controls           ERNS         Emergency Response Notification System           HMIRS         Hazardous Materials Information Reporting System           DOT OPS         Incident and Accident Data           US CDL         National Clandestine Laboratory Register           US BROWNFIELDS         A Listing of Brownfields Sites           DOD         Department of Defense Sites           LUCIS         Land Use Control Information System           CONSENT         Superfund (CERCLA) Consent Decrees           ROD         Records Of Decision           UMTRA         Uranium Mill Tailings Sites           DEBRIS REGION 9         Torres Martinez Reservation Illegal Dump Site Locations           ODI         Open Dump Inventory           US MINES         Material Licensing System - FIFRA (Federal Insecticide, Fungicide, & Rodenticide     <	NPL	- National Priority List
NPL LIENS.       Federal Superfund Liens         SEMS.       Superfund Enterprise Management System         LIENS 2.       CERCLA Lien Information         RCRA-LQG       RCRA - Large Quantity Generators         US ENG CONTROLS.       Engineering Controls Sites List         US INST CONTROL       Sites with Institutional Controls         ERNS.       Emergency Response Notification System         HMIRS.       Hazardous Materials Information Reporting System         DOT OPS.       Incident and Accident Data         US CDL       National Clandestine Laboratory Register         US BROWNFIELDS.       A Listing of Brownfields Sites         DOD.       Department of Defense Sites         FUDS.       Formerly Used Defense Sites         LUCIS.       Land Use Control Information System         CONSENT.       Superfund (CERCLA) Consent Decrees         ROD.       Records Of Decision         UMTRA       Uranium Mill Tailings Sites         DEBRIS REGION 9.       Torres Martinez Reservation Illegal Dump Site Locations         ODI.       Open Dump Inventory         US MINES.       Mines Master Index File         TRIS.       Toxic Chemical Release Inventory System         TSCA       Toxic Substances Control Act         FITRA/TSCA Tracking System	Proposed NPL	Proposed National Priority List Sites
SEMS       Superfund Enterprise Management System         LIENS 2.       CERCLA Lien Information         RCRA-LOG       RCRA - Large Quantity Generators         US ENG CONTROLS       Engineering Controls Sites List         US INST CONTROL       Sites with Institutional Controls         ERNS       Emergency Response Notification System         HMIRS       Hazardous Materials Information Reporting System         DOT OPS       Incident and Accident Data         US CDL       National Clandestine Laboratory Register         US BROWNFIELDS       A Listing of Brownfields Sites         DOD       Department of Defense Sites         FUDS       Lund Use Control Information System         CONSENT       Superfund (CERCLA) Consent Decrees         ROD       Records Of Decision         UMTRA       Uranium Mill Tailings Sites         DEBRIS REGION 9       Torres Martinez Reservation Illegal Dump Site Locations         ODI       Open Dump Inventory         US MINES       Mines Master Index File         TRIS       Toxic Chemical Release Inventory System         TSCA	Delisted NPL	National Priority List Deletions
SEMS       Superfund Enterprise Management System         LIENS 2.       CERCLA Lien Information         RCRA-LOG       RCRA - Large Quantity Generators         US ENG CONTROLS       Engineering Controls Sites List         US INST CONTROL       Sites with Institutional Controls         ERNS       Emergency Response Notification System         HMIRS       Hazardous Materials Information Reporting System         DOT OPS       Incident and Accident Data         US CDL       National Clandestine Laboratory Register         US BROWNFIELDS       A Listing of Brownfields Sites         DOD       Department of Defense Sites         FUDS       Land Use Control Information System         CONSENT       Superfund (CERCLA) Consent Decrees         ROD       Records Of Decision         UMTRA       Uranium Mill Tailings Sites         DEBRIS REGION 9       Torres Martinez Reservation Illegal Dump Site Locations         ODI       Open Dump Inventory         US MINES       Mines Master Index File         TRIS       Toxic Chemical Release Inventory System         TSCA	NPL LIENS	- Federal Superfund Liens
RCRA-LQG       RCRA - Large Quantity Generators         US ENG CONTROLS       Engineering Controls Sites List         US INST CONTROL       Sites with Institutional Controls         ERNS       Emergency Response Notification System         HMIRS       Hazardous Materials Information Reporting System         DOT OPS       Incident and Accident Data         US CDL       National Clandestine Laboratory Register         US BROWNFIELDS       A Listing of Brownfields Sites         DOD       Department of Defense Sites         FUDS       Formerly Used Defense Sites         LUCIS       Land Use Control Information System         CONSENT       Superfund (CERCLA) Consent Decrees         ROD       Records Of Decision         UMTRA       Uranium Mill Tailings Sites         DEBRIS REGION 9       Torres Martinez Reservation Illegal Dump Site Locations         ODI       Open Dump Inventory         US MINES       Toxic Chemical Release Inventory System         TSCA       Toxic Substances Control Act         FTTS       FIFRA/TSCA Tracking System Administrative Case Listing         SSTS       Section 7 Tracking System         MLTS       Material Licensing Tracking System         RADINFO       Radiation Information Database         RAATS		
US ENG CONTROLS       Engineering Controls Šites List         US INST CONTROL       Sites with Institutional Controls         ERNS       Emergency Response Notification System         HMIRS       Hazardous Materials Information Reporting System         DOT OPS       Incident and Accident Data         US CDL       National Clandestine Laboratory Register         US BROWNFIELDS       A Listing of Brownfields Sites         DOD       Department of Defense Sites         FUDS       Formerly Used Defense Sites         LUCIS       Land Use Control Information System         CONSENT       Superfund (CERCLA) Consent Decrees         ROD       Records Of Decision         UMTRA       Uranium Mill Tailings Sites         DEBRIS REGION 9       Torres Martinez Reservation Illegal Dump Site Locations         ODL       Open Dump Inventory         US MINES       Mines Master Index File         TRIS       Toxic Chemical Release Inventory System         TSCA       Toxic Substances Control Act         FIFRA/T SCA Tracking System Administrative Case Listing         SSTS       Section 7 Tracking Systems         MLTS       Material Licensing Tracking System         RADINFO       Radiation Information Database         RAATS       RCRA Administrative Ac	LIENS 2	_ CERCLA Lien Information
US ENG CONTROLS       Engineering Controls Šites List         US INST CONTROL       Sites with Institutional Controls         ERNS       Emergency Response Notification System         HMIRS       Hazardous Materials Information Reporting System         DOT OPS       Incident and Accident Data         US CDL       National Clandestine Laboratory Register         US BROWNFIELDS       A Listing of Brownfields Sites         DOD       Department of Defense Sites         FUDS       Formerly Used Defense Sites         LUCIS       Land Use Control Information System         CONSENT       Superfund (CERCLA) Consent Decrees         ROD       Records Of Decision         UMTRA       Uranium Mill Tailings Sites         DEBRIS REGION 9       Torres Martinez Reservation Illegal Dump Site Locations         ODL       Open Dump Inventory         US MINES       Mines Master Index File         TRIS       Toxic Chemical Release Inventory System         TSCA       Toxic Substances Control Act         FIFRA/T SCA Tracking System Administrative Case Listing         SSTS       Section 7 Tracking Systems         MLTS       Material Licensing Tracking System         RADINFO       Radiation Information Database         RAATS       RCRA Administrative Ac	RCRA-LQG	RCRA - Large Quantity Generators
US INST CONTROLSites with Institutional Controls ERNSEmergency Response Notification System HMIRS	US ENG CONTROLS	Engineering Controls Sites List
HMIRS	US INST CONTROL	_ Sites with Institutional Controls
HMIRS	ERNS	Emergency Response Notification System
US CDL	HMIRS	Hazardous Materials Information Reporting System
US CDL	DOT OPS	Incident and Accident Data
DOD.       Department of Defense Sites         FUDS.       Formerly Used Defense Sites         LUCIS.       Land Use Control Information System         CONSENT.       Superfund (CERCLA) Consent Decrees         ROD.       Records Of Decision         UMTRA.       Uranium Mill Tailings Sites         DEBRIS REGION 9.       Torres Martinez Reservation Illegal Dump Site Locations         ODI.       Open Dump Inventory         US MINES.       Mines Master Index File         TRIS.       Toxic Chemical Release Inventory System         TSCA.       Toxic Substances Control Act         FTTS.       FIFRA/TSCA Tracking System - FIFRA (Federal Insecticide, Fungicide, & Rodenticide Act)/TSCA (Toxic Substances Control Act)         HIST FTTS.       Section 7 Tracking System Administrative Case Listing SSTS.         SSTS.       Section 7 Tracking System         RADINFO.       Radiation Information Database         RAATS.       RCRA Administrative Action Tracking System         RMP.       Risk Management Plans         COAL ASH EPA.       Coal Combustion Residues Surface Impoundments List	US CDL	- National Clandestine Laboratory Register
DOD.       Department of Defense Sites         FUDS.       Formerly Used Defense Sites         LUCIS.       Land Use Control Information System         CONSENT.       Superfund (CERCLA) Consent Decrees         ROD.       Records Of Decision         UMTRA.       Uranium Mill Tailings Sites         DEBRIS REGION 9.       Torres Martinez Reservation Illegal Dump Site Locations         ODI.       Open Dump Inventory         US MINES.       Mines Master Index File         TRIS.       Toxic Chemical Release Inventory System         TSCA.       Toxic Substances Control Act         FTTS.       FIFRA/TSCA Tracking System - FIFRA (Federal Insecticide, Fungicide, & Rodenticide Act)/TSCA (Toxic Substances Control Act)         HIST FTTS.       Section 7 Tracking System Administrative Case Listing SSTS.         SSTS.       Section 7 Tracking System         RADINFO.       Radiation Information Database         RAATS.       RCRA Administrative Action Tracking System         RMP.       Risk Management Plans         COAL ASH EPA.       Coal Combustion Residues Surface Impoundments List	US BROWNFIELDS	A Listing of Brownfields Sites
LUCIS       Land Use Control Information System         CONSENT       Superfund (CERCLA) Consent Decrees         ROD       Records Of Decision         UMTRA       Uranium Mill Tailings Sites         DEBRIS REGION 9       Torres Martinez Reservation Illegal Dump Site Locations         ODL       Open Dump Inventory         US MINES       Mines Master Index File         TRIS       Toxic Chemical Release Inventory System         TSCA       Toxic Substances Control Act         FTTS       FIFRA/ TSCA Tracking System - FIFRA (Federal Insecticide, Fungicide, & Rodenticide Act)/TSCA (Toxic Substances Control Act)         HIST FTTS       FIFRA/TSCA Tracking System Administrative Case Listing         SSTS       Section 7 Tracking Systems         MLTS       Material Licensing Tracking System         RADINFO       Radiation Information Database         RAATS       RCRA Administrative Action Tracking System         RMP       Risk Management Plans         COAL ASH EPA       Coal Combustion Residues Surface Impoundments List	DOD	Department of Defense Sites
LUCIS       Land Use Control Information System         CONSENT       Superfund (CERCLA) Consent Decrees         ROD       Records Of Decision         UMTRA       Uranium Mill Tailings Sites         DEBRIS REGION 9       Torres Martinez Reservation Illegal Dump Site Locations         ODL       Open Dump Inventory         US MINES       Mines Master Index File         TRIS       Toxic Chemical Release Inventory System         TSCA       Toxic Substances Control Act         FTTS       FIFRA/ TSCA Tracking System - FIFRA (Federal Insecticide, Fungicide, & Rodenticide Act)/TSCA (Toxic Substances Control Act)         HIST FTTS       FIFRA/TSCA Tracking System Administrative Case Listing         SSTS       Section 7 Tracking Systems         MLTS       Material Licensing Tracking System         RADINFO       Radiation Information Database         RAATS       RCRA Administrative Action Tracking System         RMP       Risk Management Plans         COAL ASH EPA       Coal Combustion Residues Surface Impoundments List	FUDS	Formerly Used Defense Sites
ROD	LUCIS	Land Use Control Information System
UMTRA.       Uranium Mill Tailings Sites         DEBRIS REGION 9.       Torres Martinez Reservation Illegal Dump Site Locations         ODI.       Open Dump Inventory         US MINES.       Mines Master Index File         TRIS.       Toxic Chemical Release Inventory System         TSCA.       Toxic Substances Control Act         FTTS.       FIFRA/ TSCA Tracking System - FIFRA (Federal Insecticide, Fungicide, & Rodenticide Act)/TSCA (Toxic Substances Control Act)         HIST FTTS.       FIFRA/TSCA Tracking System Administrative Case Listing         SSTS.       Section 7 Tracking Systems         MLTS.       Material Licensing Tracking System         RADINFO.       Radiation Information Database         RAATS.       RCRA Administrative Action Tracking System         RMP.       Risk Management Plans         COAL ASH EPA.       Coal Combustion Residues Surface Impoundments List		
DEBRIS REGION 9.       Torres Martinez Reservation Illegal Dump Site Locations         ODI.       Open Dump Inventory         US MINES.       Mines Master Index File         TRIS.       Toxic Chemical Release Inventory System         TSCA.       Toxic Substances Control Act         FTTS.       FIFRA/ TSCA Tracking System - FIFRA (Federal Insecticide, Fungicide, & Rodenticide Act)/TSCA (Toxic Substances Control Act)         HIST FTTS.       FIFRA/TSCA Tracking System Administrative Case Listing         SSTS.       Section 7 Tracking Systems         MLTS.       Material Licensing Tracking System         RADINFO.       Radiation Information Database         RAATS.       RCRA Administrative Action Tracking System         RMP.       Risk Management Plans         COAL ASH EPA.       Coal Combustion Residues Surface Impoundments List		
ODI       Open Dump Inventory         US MINES       Mines Master Index File         TRIS       Toxic Chemical Release Inventory System         TSCA       Toxic Substances Control Act         FTTS       FIFRA/ TSCA Tracking System - FIFRA (Federal Insecticide, Fungicide, & Rodenticide Act)/TSCA (Toxic Substances Control Act)         HIST FTTS       FIFRA/TSCA Tracking System Administrative Case Listing         SSTS       Section 7 Tracking Systems         MLTS       Material Licensing Tracking System         RADINFO       Radiation Information Database         RAATS       RCRA Administrative Action Tracking System         RMP       Risk Management Plans         COAL ASH EPA       Coal Combustion Residues Surface Impoundments List		
US MINES		
TRIS       Toxic Chemical Release Inventory System         TSCA       Toxic Substances Control Act         FTTS       FIFRA/ TSCA Tracking System - FIFRA (Federal Insecticide, Fungicide, & Rodenticide Act)/TSCA (Toxic Substances Control Act)         HIST FTTS       FIFRA/TSCA Tracking System Administrative Case Listing SSTS         SSTS       Section 7 Tracking Systems         MLTS       Material Licensing Tracking System         RADINFO       Radiation Information Database         RAATS       RCRA Administrative Action Tracking System         RMP       Risk Management Plans         COAL ASH EPA       Coal Combustion Residues Surface Impoundments List	ODI	_ Open Dump Inventory
TSCA.       Toxic Substances Control Act         FTTS.       FIFRA/ TSCA Tracking System - FIFRA (Federal Insecticide, Fungicide, & Rodenticide Act)/TSCA (Toxic Substances Control Act)         HIST FTTS.       FIFRA/TSCA Tracking System Administrative Case Listing SSTS.         SSTS.       Section 7 Tracking Systems         MLTS.       Material Licensing Tracking System         RADINFO.       Radiation Information Database         RAATS.       RCRA Administrative Action Tracking System         RMP.       Risk Management Plans         COAL ASH EPA.       Coal Combustion Residues Surface Impoundments List		
FTTS		
Act)/TSCA (Toxic Substances Control Act)         HIST FTTS.       FIFRA/TSCA Tracking System Administrative Case Listing         SSTS.       Section 7 Tracking Systems         MLTS.       Material Licensing Tracking System         RADINFO.       Radiation Information Database         RAATS.       RCRA Administrative Action Tracking System         RMP.       Risk Management Plans         COAL ASH EPA.       Coal Combustion Residues Surface Impoundments List	TSCA	_ Toxic Substances Control Act
SSTS       Section 7 Tracking Systems         MLTS       Material Licensing Tracking System         RADINFO       Radiation Information Database         RAATS       RCRA Administrative Action Tracking System         RMP       Risk Management Plans         COAL ASH EPA       Coal Combustion Residues Surface Impoundments List	FTTS	FIFRA/ TSCA Tracking System - FIFRA (Federal Insecticide, Fungicide, & Rodenticide
SSTS       Section 7 Tracking Systems         MLTS       Material Licensing Tracking System         RADINFO       Radiation Information Database         RAATS       RCRA Administrative Action Tracking System         RMP       Risk Management Plans         COAL ASH EPA       Coal Combustion Residues Surface Impoundments List		Act)/TSCA (Toxic Substances Control Act)
SSTS       Section 7 Tracking Systems         MLTS       Material Licensing Tracking System         RADINFO       Radiation Information Database         RAATS       RCRA Administrative Action Tracking System         RMP       Risk Management Plans         COAL ASH EPA       Coal Combustion Residues Surface Impoundments List	HIST FTTS	- FIFRA/TSCA Tracking System Administrative Case Listing
RADINFO	SSTS	Section 7 Tracking Systems
RAATSRCRA Administrative Action Tracking System RMPRisk Management Plans COAL ASH EPACoal Combustion Residues Surface Impoundments List		
RMP Risk Management Plans COAL ASH EPA Coal Combustion Residues Surface Impoundments List		
COAL ASH EPA Coal Combustion Residues Surface Impoundments List		
COAL ASH EPA Coal Combustion Residues Surface Impoundments List SCRD DRYCLEANERS State Coalition for Remediation of Drycleaners Listing	RMP	Risk Management Plans
SCRD DRYCLEANERS State Coalition for Remediation of Drycleaners Listing	COAL ASH EPA	Coal Combustion Residues Surface Impoundments List
	SCRD DRYCLEANERS	. State Coalition for Remediation of Drycleaners Listing

### STATE AND LOCAL RECORDS

CO SHWS	. This state does not maintain a SHWS list. See the Federal CERCLIS list and Federal NPL list.
	. Methane Site Investigations - Jefferson County 1980 Solid Waste Sites & Facilities
	Methane Gas & Swamp Findings
	Registered Recyclers Listing
CO HIST LF	Historical Landfill List
CO LAST	. Leaking Aboveground Storage Tank Listing
	Environmental Covenants and Environmental Use Restrictions List
	Voluntary Cleanup & Redevelopment Act Application Tracking Report
CO BROWNFIELDS	
CO CDL	_ Meth Lab Locations
CO UMTRA	Uranium Mill Tailings Sites
	Asbestos Abatement & Demolition Projects

### TRIBAL RECORDS

INDIAN RESERV	Indian Reservations
INDIAN ODI	Report on the Status of Open Dumps on Indian Lands
INDIAN LUST	Leaking Underground Storage Tanks on Indian Land
INDIAN UST	. Underground Storage Tanks on Indian Land
INDIAN VCP	Voluntary Cleanup Priority Listing

#### EDR PROPRIETARY RECORDS

EDR MGP	EDR Proprietary Manufactured Gas Plants
EDR Hist Cleaner	EDR Exclusive Historic Dry Cleaners
CO RGA LF	Recovered Government Archive Solid Waste Facilities List

### SURROUNDING SITES: SEARCH RESULTS

Surrounding sites were identified.

Page numbers and map identification numbers refer to the EDR Radius Map report where detailed data on individual sites can be reviewed.

Sites listed in *bold italics* are in multiple databases.

Unmappable (orphan) sites are not considered in the foregoing analysis.

### FEDERAL RECORDS

SEMS-ARCHIVE: SEMS-ARCHIVE (Superfund Enterprise Management System Archive) tracks sites that have no further interest under the Federal Superfund Program based on available information. The list was formerly known as the CERCLIS-NFRAP, renamed to SEMS ARCHIVE by the EPA in 2015. EPA may perform a minimal level of assessment work at a site while it is archived if site conditions change and/or new information becomes available. Archived sites have been removed and archived from the inventory of SEMS sites. Archived status indicates that, to the best of EPA's knowledge, assessment at a site has been completed and that EPA has determined no further steps will be taken to list the site on the National Priorities List (NPL), unless information indicates this decision was not appropriate or other considerations require a recommendation for listing at a later time. The decision does not necessarily mean that there is no hazard associated with a given site; it only means that. based upon available information, the location is not judged to be potential NPL site.

A review of the SEMS-ARCHIVE list, as provided by EDR, and dated 03/07/2016 has revealed that there are 2 SEMS-ARCHIVE sites within the searched area.

Site	Address	Map ID	Page
HACH COMPANY	<b>5300 LINDBERGH DR</b>	<b>10</b>	<b>53</b>
NO RESPECT DRUMS	6503 E. HIGHWAY 60	35	152

CORRACTS: CORRACTS is a list of handlers with RCRA Corrective Action Activity. This report shows which nationally-defined corrective action core events have occurred for every handler that has had corrective action activity.

A review of the CORRACTS list, as provided by EDR, and dated 12/09/2015 has revealed that there are 4 CORRACTS sites within the searched area.

Site	Address	Map ID	Page
BURKE CLEANERS	5635 BOEING DR	8	21
HACH COMPANY	5300 LINDBERGH DR	10	53
CITY OF LOVELAND AIR	4824 EARHART RD	12	71
DESCO ACQUISITION LL	230 COMMERCE DR	39	157

RCRA-TSDF: RCRAInfo is EPA's comprehensive information system, providing access to data supporting the Resource Conservation and Recovery Act (RCRA) of 1976 and the Hazardous and Solid Waste Amendments (HSWA) of 1984. The database includes selective information on sites which generate, transport, store, treat and/or dispose of hazardous waste as defined by the Resource Conservation and Recovery Act (RCRA). Transporters are individuals or entities that move hazardous waste from the generator offsite to a facility that can recycle, treat, store, or dispose of the waste. TSDFs treat, store, or dispose of the waste.

A review of the RCRA-TSDF list, as provided by EDR, and dated 12/09/2015 has revealed that there is 1 RCRA-TSDF site within the searched area.

Site	Address	Map ID	Page
HACH COMPANY	5300 LINDBERGH DR	10	53

RCRA-SQG: RCRAInfo is EPA's comprehensive information system, providing access to data supporting the Resource Conservation and Recovery Act (RCRA) of 1976 and the Hazardous and Solid Waste Amendments (HSWA) of 1984. The database includes selective information on sites which generate, transport, store, treat and/or dispose of hazardous waste as defined by the Resource Conservation and Recovery Act (RCRA). Small quantity generators (SQGs) generate between 100 kg and 1,000 kg of hazardous waste per month.

A review of the RCRA-SQG list, as provided by EDR, and dated 12/09/2015 has revealed that there are 2 RCRA-SQG sites within the searched area.

Site	Address	Map ID	Page
HACH COMPANY	5300 LINDBERGH DR	10	53
TARGET STORE #T1178	1725 ROCKY MTN AVE	18	102

RCRA-CESQG: RCRAInfo is EPA's comprehensive information system, providing access to data supporting the Resource Conservation and Recovery Act (RCRA) of 1976 and the Hazardous and Solid Waste Amendments (HSWA) of 1984. The database includes selective information on sites which generate, transport, store, treat and/or dispose of hazardous waste as defined by the Resource Conservation and Recovery Act (RCRA). Conditionally exempt small quantity generators (CESQGs) generate less than 100 kg of hazardous waste, or less than 1 kg of acutely hazardous waste per month.

A review of the RCRA-CESQG list, as provided by EDR, and dated 12/09/2015 has revealed that there are 14 RCRA-CESQG sites within the searched area.

Site	Address	Map ID	Page
VISION GRAPHICS	5610 BOEING DR.	8	15
COLLINS COLLISION PR	5726 BYRD DR	9	36
BW CONTAINER SYSTEMS	5605 GOLDCO DR	11	66
CITY OF LOVELAND AIR	4824 EARHART RD	12	71
WESTERN AREA PWR ADM	5555 E CROSSROADS BL	13	88
NICK DAVIDSON INC (G	3880 TEST CIR	15	93
MACYS WEST #17221	5995 SKYPOND DR	17	97
PORTRAIT INNOVATIONS	5943 SKY POND DR STE	17	100
LOVELAND DENTAL GROU	1569 FALL RIVER DR S	19	111
NORTHERN COLORADO RE	4401 UNION ST	24	124
ADVANCED CARE HOSPIT	4401A UNION ST	24	126
RV AMERICA	4777 MARKETPLACE DR	32	149
GE OIL AND GAS - PRE	321 BASHER DR	37	154
DESCO ACQUISITION LL	230 COMMERCE DR	39	157

RCRA NonGen / NLR: RCRAInfo is EPA's comprehensive information system, providing access to data supporting the Resource Conservation and Recovery Act (RCRA) of 1976 and the Hazardous and Solid Waste Amendments (HSWA) of 1984. The database includes selective information on sites which generate, transport, store, treat and/or dispose of hazardous waste as defined by the Resource Conservation and Recovery Act (RCRA). Non-Generators do not presently generate hazardous waste.

A review of the RCRA NonGen / NLR list, as provided by EDR, and dated 12/09/2015 has revealed that there are 10 RCRA NonGen / NLR sites within the searched area.

Site	Address	Map ID	Page
TRANSPRO/BURGENER	7301 SW FRONTAGE RD	1	6
GARDNER SIGNS INC	8101 SOUTHWEST FRONT	5	10
BURKE CLEANERS	5635 BOEING DR	8	21

Site	Address	Map ID	Page
FERRERO I-25 CHRYSLE	4040 BYRD DR	14	92
BEST BUY STORE #693	6075 SKYPOND DR	17	96
TOTAL STATION #2743	6150 E HWY 34	20	113
MJR INVESTMENTS INC	5505 W EISENHOWER	22	120
CLOVERLEAF KENNEL CL	2527 SE FRONTAGE RD	29	130
COLORADO BOAT CENTER	3850 SE FRONTAGE RD	34	150
EPA CLEANUP	6503 HWY 60	35	152

ICIS: The Integrated Compliance Information System (ICIS) supports the information needs of the national enforcement and compliance program as well as the unique needs of the National Pollutant Discharge Elimination System (NPDES) program.

A review of the ICIS list, as provided by EDR, and dated 01/23/2015 has revealed that there is 1 ICIS site within the searched area.

Site	Address	Map ID	Page
CITY OF LOVELAND AIR	4824 EARHART RD	12	71

PADS: The PCB Activity Database identifies generators, transporters, commercial storers and/or brokers and disposers of PCBs who are required to notify the United States Environmental Protection Agency of such activities. The source of this database is the U.S. EPA.

A review of the PADS list, as provided by EDR, and dated 07/01/2014 has revealed that there is 1 PADS site within the searched area.

Site	Address	Map ID	Page
WESTERN AREA PWR ADM	5555 E CROSSROADS BL	13	88

FINDS: The Facility Index System contains both facility information and "pointers" to other sources of information that contain more detail. These include: RCRIS; Permit Compliance System (PCS); Aerometric Information Retrieval System (AIRS); FATES (FIFRA [Federal Insecticide Fungicide Rodenticide Act] and TSCA Enforcement System, FTTS [FIFRA/TSCA Tracking System]; CERCLIS; DOCKET (Enforcement Docket used to manage and track information on civil judicial enforcement cases for all environmental statutes); Federal Underground Injection Control (FURS); Federal Reporting Data System (FRDS); Surface Impoundments (SIA); TSCA Chemicals in Commerce Information System (CICS); PADS; RCRA-J (medical waste transporters/disposers); TRIS; and TSCA. The source of this database is the U.S. EPA/NTIS.

A review of the FINDS list, as provided by EDR, and dated 07/20/2015 has revealed that there are 12 FINDS sites within the searched area.

Site	Address	Map ID	Page
GARDNER SIGNS INC	8101 SOUTHWEST FRONT	5	10
VISION GRAPHICS	5610 BOEING DR.	8	15
BURKE CLEANERS	5635 BOEING DR	8	21
BW CONTAINER SYSTEMS	5605 GOLDCO DR	11	66
CITY OF LOVELAND AIR	4824 EARHART RD	12	71
WESTERN AREA PWR ADM	5555 E CROSSROADS BL	13	88

Site	Address	Map ID	Page
TOTAL STATION #2743	6150 E HWY 34	20	113
MJR INVESTMENTS INC	5505 W EISENHOWER	22	120
NORTHERN COLORADO RE	4401 UNION ST	24	124
ADVANCED CARE HOSPIT	4401A UNION ST	24	126
CLOVERLEAF KENNEL CL	2527 SE FRONTAGE RD	29	130
COLORADO BOAT CENTER	3850 SE FRONTAGE RD	34	150

ECHO: ECHO provides integrated compliance and enforcement information for about 800,000 regulated facilities nationwide.

A review of the ECHO list, as provided by EDR, and dated 09/20/2015 has revealed that there are 12 ECHO sites within the searched area.

Site	Address	Map ID	Page
GARDNER SIGNS INC	8101 SOUTHWEST FRONT	5	10
VISION GRAPHICS	5610 BOEING DR.	8	15
BURKE CLEANERS	5635 BOEING DR	8	21
BW CONTAINER SYSTEMS	5605 GOLDCO DR	11	66
CITY OF LOVELAND AIR	4824 EARHART RD	12	71
WESTERN AREA PWR ADM	5555 E CROSSROADS BL	13	88
TOTAL STATION #2743	6150 E HWY 34	20	113
MJR INVESTMENTS INC	5505 W EISENHOWER	22	120
NORTHERN COLORADO RE	4401 UNION ST	24	124
ADVANCED CARE HOSPIT	4401A UNION ST	24	126
CLOVERLEAF KENNEL CL	2527 SE FRONTAGE RD	29	130
COLORADO BOAT CENTER	3850 SE FRONTAGE RD	34	150

US AIRS: The database is a sub-system of Aerometric Information Retrieval System (AIRS). AFS contains compliance data on air pollution point sources regulated by the U.S. EPA and/or state and local air regulatory agencies. This information comes from source reports by various stationary sources of air pollution, such as electric power plants, steel mills, factories, and universities, and provides information about the air pollutants they produce. Action, air program, air program pollutant, and general level plant data. It is used to track emissions and compliance data from industrial plants.

A review of the US AIRS list, as provided by EDR, has revealed that there are 4 US AIRS sites within the searched area.

Site	Address	Map ID	Page
VISION GRAPHICS Database: US AIRS MINOR, Date	5610 BOEING DR. of Government Version: 10/20/2015	8	15
BURKE CLEANERS Database: US AIRS MINOR, Date	5635 BOEING DR of Government Version: 10/20/2015	8	21
COLLINS COLLISION PR Database: US AIRS MINOR, Date	5726 BYRD DR of Government Version: 10/20/2015	9	36
BW CONTAINER SYSTEMS Database: US AIRS MINOR, Date	5605 GOLDCO DR of Government Version: 10/20/2015	11	66

### STATE AND LOCAL RECORDS

CO LUST: The Leaking Underground Storage Tank Incident Reports contain an inventory of reported leaking underground storage tank incidents. The data come from the Department of Health's Leaking Underground Storage Tank List.

A review of the CO LUST list, as provided by EDR, and dated 06/21/2016 has revealed that there are 8 CO LUST sites within the searched area.

Site	Address	Map ID	Page
HARRIS MARINE CENTER Facility Id: 6733 Status: Closed	7301 S W FRONTAGE RD	1	4
OTTER AVIATION LLC Facility Id: 18275 Status: Closed	5833 LANGLEY AVE	7	14
<b>BOHEMIAN AIR</b> Facility Id: 9400 Status: Closed	5207 EARHART RD	10	65
<b>POWER MARKETING OPER</b> Facility Id: 3467 Status: Closed	5555 E CROSSROADS BL	13	91
<b>7-ELEVEN #34316</b> Facility Id: 9188 Status: Closed	6150 E HWY 34	20	114
VJ'S DELI Facility Id: 6011 Status: Closed	6163 E CR 16	30	132
JOHNSONS CORNER Facility Id: 9880 Status: State Lead Status: Closed	2842 SE FRONTAGE RD	31	147
LOAF'N JUG #12 Facility Id: 17296 Status: Closed	67 GATEWAY DR	40	168

CO LUST TRUST: Reimbursement application package. The 1989 Colorado General Assembly established Colorado's Petroleum Storage Tank Fund. The Fund reimburses eligible applicants for allowable costs incurred in cleaning up petroleum contamination from underground and aboveground petroleum storage tanks, as well as for third-party liability expenses. Remediation of contamination caused by railroad or aircraft fuel is not eligible for reimbursement. The Fund satisfies federal Environmental Protection Agency financial assurance requirements. Monies in the Fund come from various sources, predominantly the state environmental surcharge imposed on all petroleum products except railroad or aircraft fuel.

A review of the CO LUST TRUST list, as provided by EDR, and dated 07/07/2016 has revealed that there are 3 CO LUST TRUST sites within the searched area.

Site	Address	Map ID	Page
HARRIS MARINE CENTER	7301 S W FRONTAGE RD	1	4

Facility Id: 6733			
7-ELEVEN #34316 Facility Id: 9188	6150 E HWY 34	20	116
<b>TA OPERATING - JOHNS</b> Facility Id: 9880	2842 SE FRONTAGE RD	31	133

CO UST: The Underground Storage Tank database contains registered USTs. USTs are regulated under Subtitle I of the Resource Conservation and Recovery Act (RCRA). The source is the State Oil Inspector's Office's Tank List.

A review of the CO UST list, as provided by EDR, and dated 06/21/2016 has revealed that there are 13 CO UST sites within the searched area.

Site	Address	Map ID	Page
HARRIS MARINE CENTER Tank Status: Permanently Closed Facility Id: 6733	7301 S W FRONTAGE RD	1	4
WINDSOR 7-11 Tank Status: Currently In Use Facility Id: 15425	7486 WESTGATE DR	2	7
PROPOSED PTARMIGAN B Tank Status: Permanently Closed Facility Id: 14575	NE CORNER OF HWY 392	2	7
SCHRADERS COUNTRY ST Tank Status: Currently In Use Facility Id: 14948	7600 WESTGATE DR	3	8
OTTER AVIATION LLC Tank Status: Permanently Closed Tank Status: Currently In Use Facility Id: 18275	5833 LANGLEY AVE	7	14
<b>BOHEMIAN AIR</b> Tank Status: Currently In Use Facility Id: 9400	5207 EARHART RD	10	65
<b>POWER MARKETING OPER</b> Tank Status: Permanently Closed Tank Status: Currently In Use Facility Id: 3467	5555 E CROSSROADS BL	13	91
CARMAX #7258 Tank Status: Currently In Use Facility Id: 19662	3655 BYRD DR	16	96
7-ELEVEN #34316 Tank Status: Permanently Closed Tank Status: Currently In Use Facility Id: 9188	6150 E HWY 34	20	114
THOMPSON RANCH CONVE Tank Status: Currently In Use Facility Id: 19044	4810 LARIMER PKWY	25	128
VJ'S DELI	6163 E CR 16	30	132

Tank Status: Permanently Closed Facility Id: 6011			
<b>PETRO #399</b> Tank Status: Currently In Use Facility Id: 9880	2842 SE FRONTAGE RD	31	144
LOAF'N JUG #12 Tank Status: Currently In Use Facility Id: 17296	67 GATEWAY DR	40	168

CO AST: The Aboveground Storage Tank database contains registered ASTs. The source is the State Oil Inspector's Office's Tank List.

A review of the CO AST list, as provided by EDR, and dated 06/21/2016 has revealed that there are 7 CO AST sites within the searched area.

Site	Address	Map ID	Page
HARRIS MARINE CENTER Tank Status: Permanently Closed Facility Id: 6733	7301 S W FRONTAGE RD	1	4
TRANSPRO INC Tank Status: Currently In Use Facility Id: 18163	7301 SW FRONTAGE RD	1	5
SCHRADERS COUNTRY ST Tank Status: Currently In Use Facility Id: 14948	7600 WESTGATE DR	3	8
CARMAX #7258 Tank Status: Currently In Use Tank Status: Not Regulated Facility Id: 19662	3655 BYRD DR	16	95
LOVELAND RV RESORT Tank Status: Permanently Closed Tank Status: Currently In Use Facility Id: 17035	4421 E EISENHOWER BL	21	120
<b>PETRO #399</b> Tank Status: Permanently Closed Tank Status: Currently In Use Facility Id: 9880	2842 SE FRONTAGE RD	31	144
SOUTHWEST CONCRETE P Tank Status: Temporarily Out Of Use Tank Status: Currently In Use Facility Id: 15495	475 BASHER DR	36	153

NY MANIFEST: Manifest is a document that lists and tracks hazardous waste from the generator through transporters to a TSD facility.

A review of the NY MANIFEST list, as provided by EDR, and dated 05/01/2016 has revealed that there is 1 NY MANIFEST site within the searched area.

Site	Address	Map ID	Page
HACH COMPANY	5300 LINDBERGH DR	10	53
EPA ID: COD005286679			

### CO ERNS: State reported spills.

A review of the CO ERNS list, as provided by EDR, and dated 06/30/2016 has revealed that there are 2 CO ERNS sites within the searched area.

Site	Address	Map ID	Page
Not reported Facility ID: CO99-579	INTERSTATE 25 AT US	23	123
JOHNSONS CORNER Facility ID: 2013-0786	2842 SE FRONTAGE RD	31	147

### CO DRYCLEANERS: A list of drycleaner facilities.

A review of the CO DRYCLEANERS list, as provided by EDR, and dated 06/06/2016 has revealed that there is 1 CO DRYCLEANERS site within the searched area.

Site	Address	Map ID	Page
BURKE CLEANERS Facility Id: 069-0311	5635 BOEING DR	8	21

CA HAZNET: The data is extracted from the copies of hazardous waste manifests received each year by the DTSC. The annual volume of manifests is typically 700,000-1,000,000 annually, representing approximately 350,000-500,000 shipments. Data from non-California manifests & continuation sheets are not included at the present time. Data are from the manifests submitted without correction, and therefore many contain some invalid values for data elements such as generator ID, TSD ID, waste category, & disposal method. The source is the Department of Toxic Substance Control is the agency. This database begins with calendar year 1993.

A review of the CA HAZNET list, as provided by EDR, and dated 12/31/2014 has revealed that there is 1 CA HAZNET site within the searched area.

Site	Address	Map ID	Page
MACYS WEST #17221	5995 SKYPOND DR	17	97
GEPAID: COR000214890			

CO NPDES: A listing of permitted facilities from the Water Quality Control Division.

A review of the CO NPDES list, as provided by EDR, and dated 04/29/2016 has revealed that there is 1 CO NPDES site within the searched area.

Site	Address	Map ID	Page
I 25 RUBBLIZATION HA	MP 260 THROUGH MP 26	4	9
Permit Number: COR03M083			

### CO AIRS: A listing of Air Pollution Control Division permits and emissions data.

A review of the CO AIRS list, as provided by EDR, and dated 06/06/2016 has revealed that there are 2 CO AIRS sites within the searched area.

Site	Address	Map ID	Page
BURKE CLEANERS County/Plant ID: 069-0311	5635 BOEING DR	8	21
TA OPERATING - JOHNS County/Plant ID: 069-0410	2842 SE FRONTAGE RD	31	133

### CO MINES: This dataset represents permitted mines in the State of Colorado

A review of the CO MINES list, as provided by EDR, and dated 07/27/2015 has revealed that there are 5 CO MINES sites within the searched area.

Site	Address	<u>Map ID</u>	Page
BONSER PIT Facility Id: M2000156		26	128
FLYING W PIT Facility Id: M2005004		27	129
LOVELAND PIT Facility Id: M1974021SG		28	130
JOHNSTOWN FARMS PIT Facility Id: M1984092		38	156
JOHNSTOWN FARMS PIT Facility Id: M1984092R		38	157

#### EDR PROPRIETARY RECORDS

EDR Hist Auto: EDR has searched selected national collections of business directories and has collected listings of potential gas station/filling station/service station sites that were available to EDR researchers. EDR's review was limited to those categories of sources that might, in EDR's opinion, include gas station/filling station/service station establishments. The categories reviewed included, but were not

limited to gas, gas station, gasoline station, filling station, auto, automobile repair, auto service station, service station, etc. This database falls within a category of information EDR classifies as "High Risk Historical Records", or HRHR. EDR's HRHR effort presents unique and sometimes proprietary data about past sites and operations that typically create environmental concerns, but may not show up in current government records searches.

A review of the EDR Hist Auto list, as provided by EDR, has revealed that there are 4 EDR Hist Auto sites within the searched area.

Site	Address	Map ID	Page
Not reported	8117 MUMMY RANGE DR	6	14
Not reported	5717 BYRD DR	9	36
Not reported	3818 S COUNTY ROAD 5	33	150
Not reported	208 GATEWAY DR	40	169

CO RGA LUST: The EDR Recovered Government Archive Leaking Underground Storage Tank database provides a list of LUST incidents derived from historical databases and includes many records that no longer appear in current government lists. Compiled from Records formerly available from the Department of Labor and Employment, Oil Inspection Section in Colorado.

A review of the CO RGA LUST list, as provided by EDR, has revealed that there is 1 CO RGA LUST site within the searched area.

Site	Address	Map ID	Page
ARVIDSON PROPERTY	5641 EISENHOWER	20	119

Please refer to the end of the findings report for unmapped orphan sites due to poor or inadequate address information.

### MAP FINDINGS SUMMARY

	Database	Total Plotted
FEDERAL RECORDS		
	NPL Proposed NPL Delisted NPL NPL LIENS SEMS SEMS-ARCHIVE LIENS 2 CORRACTS RCRA-TSDF RCRA-LQG RCRA-SQG RCRA-CESQG RCRA-CESQG RCRA-CESQG RCRA-CESQG RCRA-CESQG RCRA-CESQG RCRA-CESQG US INST CONTROL ERNS HMIRS DOT OPS US CDL US BROWNFIELDS DOD FUDS LUCIS CONSENT ROD UMTRA DEBRIS REGION 9 ODI US MINES TRIS TSCA FTTS HIST FTTS STS ICIS PADS MLTS RADINFO FINDS RAATS RMP COAL ASH EPA SCRD DRYCLEANERS US HIST COL PCB TRANSFORMER US FIN ASSUR EPA WATCH LIST PRP	

### MAP FINDINGS SUMMARY

	Database	Total Plotted
	2020 COR ACTION COAL ASH DOE FUSRAP UXO DOCKET HWC FUELS PROGRAM ECHO FEMA UST FEDERAL FACILITY LEAD SMELTERS US AIRS	0 0 0 0 0 0 12 0 0 0 4
STATE AND LOCAL RECOR	DS	
	CO SHWS CO METHANE SITE CO SWF/LF CO Methane Investigation CO SWRCY CO HIST LF CO LUST CO LUST TRUST CO LUST TRUST CO LAST CO LAST CO AST NY MANIFEST CO ERNS CO AUL CO VCP CO DRYCLEANERS CO BROWNFIELDS CO CDL CA HAZNET CO NPDES CO AIRS CO UMTRA CO ASBESTOS CO MINES	N/A 0 0 0 8 3 13 0 7 1 2 0 0 1 0 0 1 1 2 0 0 5
TRIBAL RECORDS		
	INDIAN RESERV INDIAN ODI INDIAN LUST INDIAN UST INDIAN VCP	0 0 0 0
EDR PROPRIETARY RECOR	DS	
	EDR MGP EDR Hist Auto	0 4

#### MAP FINDINGS SUMMARY

Database	Total Plotted
EDR Hist Cleaner	0
CO RGA LF	0
CO RGA LUST	1

### NOTES:

Sites may be listed in more than one database

N/A = This State does not maintain a SHWS list. See the Federal CERCLIS list.

1

#### Database(s) **EPA ID Number** HARRIS MARINE CENTER CO LUST U003196287 7301 S W FRONTAGE RD CO LUST TRUST N/A FORT COLLINS, CO 80525 CO UST CO AST LUST: 6733 Facility Id: Status: Closed Event ID: 2493 Confirmed Release: 09/15/1992 09/15/1992 Log Date: Click here for COSTIS: CO LUST TRUST: 6733 Facility ID: Payee Name: Union Colony Bank Event ID: 2493 RAP ID: 424 Commissioned Date: 04/21/1995 Cap Status: Not reported Eligibility Type Description: Lender Total Percent Reduction: 0.0 Total Reimbursement for Event: \$80,121.86 RAP Type Description: Original **RAP Status:** Approved RAP Filed Date: 08/17/1993 Total Reimbursement: \$38,762.86 Net Reimbursement: \$38.440.86 FPR Date: 10/30/1995

Click here for COSTIS:

Pay Voucher Date:

Technical Reviewer:

Fund Analyst Phone:

Technical Reviewer Phone:

Protest Number: Special Conditions:

Fund Analyst:

Category:

### CO UST: Facility ID: Owner: Owner Id: Owner Name:

### Owner Name: Owner Address: Owner City/State/Zip: Owner County:

Tank Tag: Tank Status: Date Tank Installed: Tank Age: Tank Chemical: Tank Type:

### 6733

#### 1765 Haiston Oil Co 1417 S Summit View Dr Fort Collins, CO 80524 Larimer

11/06/1995 Not reported

Not reported

Edgar Ethington No Listing

303-692-3438

Unknown LPG Only

6733-1 Permanently Closed 05/09/1975 Not reported Gasoline UST EDR ID Number

TC4708388.8s Page 4 of 169

Map ID Direction Distance Distance (ft.)Site

1

Owner City/State/Zip:

Owner County:

### EDR ID Number

Database(s) EPA ID Number

U003196287

6733-2	
Permanently Closed	
Gasoline	
UST	
6733-3	
•	
UST	
6733-4	
Permanently Closed	
05/09/1975	
•	
051	
6733	
1765	
Larimer	
6733-5	
Permanently Closed	
03/14/1990	
•	
LPG	
	05/09/1975 Not reported Gasoline UST 6733-3 Permanently Closed 05/09/1975 Not reported Gasoline UST 6733-4 Permanently Closed 05/09/1975 Not reported Gasoline UST 6733 1765 Haiston Oil Co 1417 S Summit View Dr Fort Collins, CO 80524 Larimer 6733-5 Permanently Closed

Fort Collins, CO 80528

Larimer

		MAP FINDINGS		
Map ID Direction Distance	Ч			EDR ID Number
Distance (ft	.)Site		Database(s)	EPA ID Number
	TRANSPRO INC (Continued	)		A100301303
	Tank Tag: Tank Status: Date Tank Installed: Tank Age: Tank Contents: Tank Type:	18163-1 Currently In Use 12/13/2006 9.65379496448504 Diesel AST		
	Click here for COSTIS:			
1	TRANSPRO/BURGENER 7301 SW FRONTAGE RD #3 FORT COLLINS, CO 80528	R	CRA NonGen / NLR	1012176495 COR000220715
	FORT COLLINS, CO 80528 RCRA NonGen / NLR: Date form received by ag Facility name: Facility address: EPA ID: Contact: Contact address: Contact country: Contact country: Contact telephone: Contact telephone: Contact email: EPA Region: Land type: Classification: Description: Handler Activities Summary U.S. importer of hazardous Mixed waste (haz. and ra Recycler of hazardous Treater, storer or dispose Underground injection ac On-site burner exemption: Used oil fuel burner:	TRANSPRO/BURGENER 7301 SW FRONTAGE RD #3 FORT COLLINS, CO 80528 COR000220715 Not reported Not reported US Not reported US Not reported 08 Facility is not located on Indian land. Additional infor Non-Generator Handler: Non-Generators do not presently generate : us waste: No adioactive): No aste: No s waste: No tivity: No		
	Used oil processor: User oil refiner: Used oil fuel marketer to Used oil Specification ma Used oil transfer facility: Used oil transporter:			
	Violation Status:	No violations found		
	Evaluation Action Summary Evaluation date: Evaluation: Area of violation: Date achieved compliand Evaluation lead agency:	02/04/2009 COMPLIANCE EVALUATION INSPECTION ON-SI <sup>-</sup> Not reported	ΓE	

Distance				
Distance	(ft.)Site		Database(s)	EPA ID Number
2	WINDSOR 7-11 7486 WESTGATE DR FORT COLLINS, CO 80528		CO UST	U003806238 N/A
	CO UST: Facility ID:	15425		
	Owner:			
	Owner Id: Owner Name: Owner Address: Owner City/State/Zip: Owner County:	22047 J.D. Carpenter Companies 9645 W 69th Ave Centennial, CO 80112 Arapahoe		
	Tank Tag: Tank Status: Date Tank Installed: Tank Age: Tank Chemical: Tank Type:	15425-1 Currently In Use 07/01/2001 15.108589485033 Gasoline - Unleaded Regular (RUL) UST		
	Tank Tag:	15425-2		
	Tank Status: Date Tank Installed: Tank Age: Tank Chemical: Tank Type:	Currently In Use 07/01/2001 15.108589485033 Gasoline - Premium (PUL) UST		
	Tank Tag: Tank Status: Date Tank Installed: Tank Age: Tank Chemical: Tank Type:	15425-3 Currently In Use 07/01/2001 15.108589485033 Diesel UST		
	Click here for COSTIS:			
2	PROPOSED PTARMIGAN BUS NE CORNER OF HWY 392 & I-2 WINDSOR, CO 80550		CO UST	U003364426 N/A
	CO UST: Facility ID:	14575		
	Owner: Owner Id: Owner Name: Owner Address: Owner City/State/Zip: Owner County:	17702 Unknown #2 Unknown #2 Greeley, CO 80631 Weld		
	Tank Tag: Tank Status: Date Tank Installed: Tank Age: Tank Chemical: Tank Type:	14575-1 Permanently Closed Not reported Gasoline UST		

EDR ID Number

		MAP FINDINGS		
Map ID Direction	l			EDR ID Number
Distance Distance (f	t.)Site		Database(s)	EPA ID Number
	PROPOSED PTARMIGAN BU	JSINESS PARK (Continued)		U003364426
	Tank Tag: Tank Status: Date Tank Installed: Tank Age: Tank Chemical: Tank Type: Tank Tag: Tank Status: Date Tank Installed: Tank Age: Tank Chemical: Tank Type:	14575-2 Permanently Closed Not reported Gasoline UST 14575-3 Permanently Closed Not reported Not reported Gasoline UST		
	Click here for COSTIS:			
3	SCHRADERS COUNTRY ST 7600 WESTGATE DR FORT COLLINS, CO 80528	ORE #240	CO UST CO AST	U003663139 N/A
	CO UST: Facility ID:	14948		
	Owner: Owner Id: Owner Name: Owner Address: Owner City/State/Zip: Owner County:	4743 Schrader Oil Co PO Box 495 Fort Collins, CO 80524 Larimer		
	Tank Tag: Tank Status: Date Tank Installed: Tank Age: Tank Chemical: Tank Type:	14948-1 Currently In Use 11/01/1997 18.7743429096905 Gasoline - Unleaded Regular (RUL) UST		
	Tank Tag: Tank Status: Date Tank Installed: Tank Age: Tank Chemical: Tank Type:	14948-2 Currently In Use 11/01/1997 18.7743429096905 Gasoline - Mid-Grade (MUL) UST		
	Tank Tag: Tank Status: Date Tank Installed: Tank Age: Tank Chemical: Tank Type:	14948-3 Currently In Use 11/01/1997 18.7743429096905 Gasoline - Premium (PUL) UST		

14948-4 Currently In Use

Tank Tag: Tank Status:

TC4708388.8s Page 8 of 169

EDR ID Number

Database(s) **EPA ID Number** 

U003663139

### SCHRADERS COUNTRY STORE #240 (Continued)

Date Tank Installed:	11/01/1997
Tank Age:	18.7743429096905
Tank Chemical:	Diesel
Tank Type:	UST

Click here for COSTIS:

#### AST:

Facility ID:	14948
Owner:	
Owner Id:	4743
Owner Name:	Schrad
Owner Address:	PO Bo
Owner City/State/Zip:	Fort Co
Owner County:	Larime
Tank Tag:	14948-

Tank Status: Date Tank Installed: Tank Age: Tank Contents: Tank Type:

rader Oil Co Box 495 Collins, CO 80524 mer 48-5 Currently In Use Not reported

Cache la Poudre River

Not reported

LPG

LPG

Click here for COSTIS:

Receiving Water:

#### I 25 RUBBLIZATION HARMONY S IM 0253-214 MP 260 THROUGH MP 264.5 UNINC, CO 80525

NPDES:

4

IPDES:	
Primary Permit SIC Code:	1629
Permit Number:	COR03M083
Permit Name:	CDOT
Termination Date:	Not reported
Permit Status Desc:	Effective
Receiving Water:	Cache la Poudre River
Issued:	04/22/2014
Effective:	04/22/2014
Expires:	06/30/2017
Permit Type Desc:	General Permit Covered Facility
Permittee Street Address:	10601 W 10 St
Addr City/State/Zip:	Greeley, CO 80634
Contact Name:	Miles
Contact Office Phone Num:	Not reported
Contact Office Phone Ext:	Not reported
Facility Type Desc:	Not reported
Latitude:	Not reported
Longitude:	Not reported
Immediate Water:	Not reported
SW Construction Activity:	Not reported
Primary Permit SIC Code:	1611
Permit Number:	COR03M083
Permit Name:	Aggregate Industries WCR Inc
Termination Date:	Not reported
Permit Status Desc:	Not reported

#### CO NPDES S117971159 N/A

		MAP FINDINGS		
Map ID Direction	۲			EDR ID Number
Distance Distance (ft	.)Site		Database(s)	EPA ID Number
	I 25 RUBBLIZATION HARMONY	S IM 0253-214 (Continued)		S117971159
	Issued:	Not reported		
	Effective:	04/22/2014		
	Expires:	Not reported		
	Permit Type Desc:	COR030000-Stormwater discharge associa	ated with construction ac	tivities
	Permittee Street Address:	Not reported		
	Addr City/State/Zip:	Not reported		
	Contact Name:	Not reported		
	Contact Office Phone Num:	Not reported		
	Contact Office Phone Ext:	Not reported		
	Facility Type Desc:	Not reported		
	Latitude:	40.474528		
	Longitude:	-104.992		
	Immediate Water:	Not reported		
	SW Construction Activity:	Highway/road development		
5	GARDNER SIGNS INC		RCRA NonGen / NLR	1000455019
	8101 SOUTHWEST FRONTAGE F FORT COLLINS, CO 80528	RD	FINDS ECHO	COD983767286
	RCRA NonGen / NLR:			
	Date form received by agence	y:04/16/2015		
	Facility name:	GARDNER SIGNS INC		
	Facility address:	8101 SW FRONTAGE RD		
	,	FORT COLLINS, CO 80525		
	EPA ID:	COD983767286		
	Mailing address:	SW FRONTAGE RD		
	-	FORT COLLINS, CO 80525		
	Contact:	KENT CAMPBELL		
	Contact address:	8101 SW FRONTAGE RD		
		FORT COLLINS, CO 80525		
	Contact country:	US		
	Contact telephone:	(303) 225-1000		
	Contact email:	Not reported		
	EPA Region:	08		
	Land type:	Other land type		
	Classification:	Non-Generator		
	Description:	Handler: Non-Generators do not presently genera	ate hazardous waste	
	Owner/Operator Summary:			
	Owner/operator name:	FREDERICK W. GARDNER		
	Owner/operator address:	DATA NOT REQUESTED DATA NOT REQUESTED, 99999		
	Owner/operator country:	US		
	Owner/operator telephone:	(999) 999-9999		
	Legal status:	Private		
	Owner/Operator Type:	Operator		
	Owner/Op start date:	01/01/1800		
	Owner/Op end date:	Not reported		
	Owner/operator name:	FREDERICK W. GARDNER		
	•	DATA NOT REQUESTED		
	Owner/operator address:	DATA NOT REQUESTED DATA NOT REQUESTED, CO 99999		
	•			
	Owner/operator address:	DATA NOT REQUESTED, CO 99999		
	Owner/operator address: Owner/operator country:	DATA NOT REQUESTED, CO 99999 Not reported		
	Owner/operator address: Owner/operator country: Owner/operator telephone:	DATA NOT REQUESTED, CO 99999 Not reported (999) 999-9999		

EDR ID Number

Database(s) E

EPA ID Number

Owner/Op end date:	Not reported	
Handler Activities Summary:		
U.S. importer of hazardou	s waste: No	
Mixed waste (haz. and rac	lioactive): No	
Recycler of hazardous wa		
Transporter of hazardous		
Treater, storer or dispose		
Underground injection act		
On-site burner exemption:		
Furnace exemption:	No	
Used oil fuel burner:	No	
Used oil processor:	No	
User oil refiner:	No	
Used oil fuel marketer to b		
Used oil Specification man		
Used oil transfer facility:	No	
Used oil transporter:	No	
. Waste code:	D001	
. Waste name:	IGNITABLE WASTE	
. Waste code:	F003	
. Waste name:		HALOGENATED SOLVENTS: XYLENE, ACETONE, ET
. Waste hame.		ETHYL ETHER, METHYL ISOBUTYL KETONE, N-BUTY
		E, AND METHANOL; ALL SPENT SOLVENT
		IING, BEFORE USE, ONLY THE ABOVE SPENT
		TS; AND ALL SPENT SOLVENT MIXTURES/BLENDS
		ONE OR MORE OF THE ABOVE NONHALOGENATED
	-	TEN PERCENT OR MORE (BY VOLUME) OF ONE OR
		LISTED IN F001, F002, F004, AND F005; AND STILL
	BOTTOMS FROM THE RECOV	(ERY OF THESE SPENT SOLVENTS AND SPENT SOL
	MIXTURES.	
. Waste code:	F005	
. Waste name:	THE FOLLOWING SPENT NON	HALOGENATED SOLVENTS: TOLUENE, METHYL ET
		E, ISOBUTANOL, PYRIDINE, BENZENE,
	-	IITROPROPANE; ALL SPENT SOLVENT MIXTURES/BI
	-	A TOTAL OF TEN PERCENT OR MORE (BY VOLUME)
		'E NONHALOGENATED SOLVENTS OR THOSE SOLV
		4; AND STILL BOTTOMS FROM THE RECOVERY OF
		ID SPENT SOLVENT MIXTURES.
Historical Generators:		
Date form received by age	5	
Site name:	GARDNER SIGNS INC	
Classification:	Conditionally Exempt Small Qua	antity Generator
	D001	
. Waste code:	IGNITABLE WASTE	
. Waste code: . Waste name:		
. Waste name:	E003	
. Waste name: . Waste code:	F003	
. Waste name:	THE FOLLOWING SPENT NON	NHALOGENATED SOLVENTS: XYLENE, ACETONE, ET
. Waste name: . Waste code:	THE FOLLOWING SPENT NON ACETATE, ETHYL BENZENE,	NHALOGENATED SOLVENTS: XYLENE, ACETONE, ET ETHYL ETHER, METHYL ISOBUTYL KETONE, N-BUTY E, AND METHANOL; ALL SPENT SOLVENT

Distance Distance (ft.)Site Database(s) EF	
Distance (ft.)Site Database(s) EF	DR ID Number
	PA ID Number
GARDNER SIGNS INC (Continued) 10	000455019
NONHALOGENATED SOLVENTS; AND ALL SPENT SOLVENT MIXTURES/ CONTAINING, BEFORE USE, ONE OR MORE OF THE ABOVE NONHALOO SOLVENTS, AND A TOTAL OF TEN PERCENT OR MORE (BY VOLUME) O MORE OF THOSE SOLVENTS LISTED IN F001, F002, F004, AND F005; AN BOTTOMS FROM THE RECOVERY OF THESE SPENT SOLVENTS AND SI MIXTURES.	OGENATED OF ONE OR ND STILL
<ul> <li>Waste code:</li> <li>Waste name:</li> <li>Waste name:</li> <li>THE FOLLOWING SPENT NONHALOGENATED SOLVENTS: TOLUENE, MI KETONE, CARBON DISULFIDE, ISOBUTANOL, PYRIDINE, BENZENE, 2-ETHOXYETHANOL, AND 2-NITROPROPANE; ALL SPENT SOLVENT MIX CONTAINING, BEFORE USE, A TOTAL OF TEN PERCENT OR MORE (BY ONE OR MORE OF THE ABOVE NONHALOGENATED SOLVENTS OR THO LISTED IN F001, F002, OR F004; AND STILL BOTTOMS FROM THE RECO THESE SPENT SOLVENTS AND SPENT SOLVENT MIXTURES.</li> </ul>	XTURES/BLENDS VOLUME) OF IOSE SOLVENTS

Date form received by agency	y:11/30/2001
Site name:	GARDNER SIGNS INC
Classification:	Small Quantity Generator

Date form received by agency: 06/01/1990		
Site name:	GARDNER SIGNS INC	
Classification:	Small Quantity Generator	

Facility Has Received Notices of	
Regulation violated:	SR - 261.5
Area of violation:	Listing - General
Date violation determined:	02/15/2005
Date achieved compliance:	02/23/2005
Violation lead agency:	State
Enforcement action:	V3 Conversion Compliance Advisory
Enforcement action date:	02/15/2005
Enf. disposition status:	Not reported
Enf. disp. status date:	Not reported
Enforcement lead agency:	State
Proposed penalty amount:	Not reported
Final penalty amount:	Not reported
Paid penalty amount:	Not reported

Regulation violated:	SR - 262.11
Area of violation:	Generators - General
Date violation determined:	02/15/2005
Date achieved compliance:	02/23/2005
Violation lead agency:	State
Enforcement action:	V3 Conversion Compliance Advisory
Enforcement action date:	02/15/2005
Enf. disposition status:	Not reported
Enf. disp. status date:	Not reported
Enforcement lead agency:	State
Proposed penalty amount:	Not reported
Final penalty amount:	Not reported
Paid penalty amount:	Not reported

Evaluation Action Summary:

Evaluation date: Evaluation:

12/17/2014 FOCUSED COMPLIANCE INSPECTION

EDR ID Number

Database(s) EPA ID Number

### GARDNER SIGNS INC (Continued)

1000455019

Area of violation: Date achieved con Evaluation lead ag		Not reported Not reported State
Evaluation date: Evaluation: Area of violation: Date achieved co Evaluation lead ag		04/13/2006 NON-FINANCIAL RECORD REVIEW Not reported Not reported State
Evaluation date: Evaluation: Area of violation: Date achieved co Evaluation lead ag	•	04/13/2005 NON-FINANCIAL RECORD REVIEW Not reported Not reported State
Evaluation date: Evaluation: Area of violation: Date achieved co Evaluation lead ag	•	02/15/2005 COMPLIANCE EVALUATION INSPECTION ON-SITE Generators - General 02/23/2005 State
Evaluation date: Evaluation: Area of violation: Date achieved con Evaluation lead ag	•	02/15/2005 COMPLIANCE EVALUATION INSPECTION ON-SITE Listing - General 02/23/2005 State
FINDS:		
Registry ID:		110002981907
Environmental Interest/Information System Colorado's Department of Public Health & Environment (CDPHE web-based database that allows environmental program manag their facility locations and allows users to view this information read-only.		Department of Public Health & Environment (CDPHE)'s database that allows environmental program managers to edit
	Conservation events and and treat, so program sta	is a national information system that supports the Resource on and Recovery Act (RCRA) program through the tracking of activities related to facilities that generate, transport, tore, or dispose of hazardous waste. RCRAInfo allows RCRA aff to track the notification, permit, compliance, and action activities required under RCRA.
ECHO:		4000 4550 40

Envid: Registry ID: DFR URL:

1000455019 110002981907 http://echo.epa.gov/detailed\_facility\_report?fid=110002981907

		[		
Map ID		MAP FINDINGS		
Direction				EDR ID Number
Distance Distance (f	t.)Site		Database(s)	EPA ID Number
5			EDR Hist Auto	1015644157
	8117 MUMMY RANGE DR FORT COLLINS, CO 80528			N/A
	EDR Historical Auto Static Name:	DNS: JC TRANSMISSION LLC		
	Year:	2008		
	Address:	8117 MUMMY RANGE DR		
7	OTTER AVIATION LLC 5833 LANGLEY AVE LOVELAND, CO 80538		CO LUST CO UST	U004107320 N/A
	LUST:			
	Facility Id: Status:	18275 Closed		
	Event ID:	11827		
	Confirmed Release: Log Date:	04/01/2013 04/02/2013		
	Click here for COSTIS:			
	CO UST: Facility ID:	18275		
	Owner:			
	Owner Id: Owner Name:	21921 Otter Aviation LLC		
	Owner Address:	401 W Mountain Ave		
	Owner City/State/Zip: Owner County:	Fort Collins, CO 80521 Larimer		
	Tank Tag:	18275-1		
	Tank Status:	Permanently Closed		
	Date Tank Installed: Tank Age:	12/31/1999 Not reported		
	Tank Chemical:	Jet Fuel		
	Tank Type:	UST		
	Tank Tag:	18275-2		
	Tank Status: Date Tank Installed:	Currently In Use 01/28/2013		
	Tank Age:	3.52228811516997		
	Tank Chemical:	Jet Fuel		
	Tank Type:	UST		
	Tank Tag:	18275-3 Correctly la Llag		
	Tank Status: Date Tank Installed:	Currently In Use 01/28/2013		
	Tank Age:	3.52228811516997		
	Tank Chemical: Tank Type:	Jet Fuel		
	танк туре.	UST		
	Click here for COSTIS:			

### EDR ID Number

Database(s)

EPA ID Number

8	VISION GRAPHICS 5610 BOEING DR. LOVELAND, CO 80538	RCRA-CESQG FINDS ECHO	1001486944 COR000013334
		US AIRS	
	RCRA-CESQG:		
	Date form received by agence	sy: 05/13/2004	
	Facility name:	VISION GRAPHICS	
	Facility address:	5610 BOEING DR	
		LOVELAND, CO 80538	
	EPA ID:	COR000013334	
	Mailing address:	BOEING DR	
	Contract	LOVELAND, CO 80538	
	Contact: Contact address:	ALBERT J GRAHAM 5610 BOEING DR	
	Contact address.	LOVELAND, CO 80538	
	Contact country:	US	
	Contact telephone:	(970) 613-0608	
	Telephone ext.:	301	
	Contact email:	ALG@VISIONGRAPHICS-INC.COM	
	EPA Region:	08	
	Land type:	Private	
	Classification:	Conditionally Exempt Small Quantity Generator	
	Description:	Handler: generates 100 kg or less of hazardous waste per calendar	
		month, and accumulates 1000 kg or less of hazardous waste at any time;	
		or generates 1 kg or less of acutely hazardous waste per calendar	
		month, and accumulates at any time: 1 kg or less of acutely hazardous	
		waste; or 100 kg or less of any residue or contaminated soil, waste or	
		other debris resulting from the cleanup of a spill, into or on any land or water, of acutely hazardous waste; or generates 100 kg or less	
		of any residue or contaminated soil, waste or other debris resulting	
		from the cleanup of a spill, into or on any land or water, of acutely	
		hazardous waste during any calendar month, and accumulates at any	
		time: 1 kg or less of acutely hazardous waste; or 100 kg or less of	
		any residue or contaminated soil, waste or other debris resulting from	
		the cleanup of a spill, into or on any land or water, of acutely	
		hazardous waste	
	Owner/Operator Summary:		
	Owner/operator name:	MARK A STEPUTIS	
	Owner/operator address:		
	Owner/operator country:	LOVELAND, CO 80538 US	
	Owner/operator telephone:	Not reported	
	Legal status:	Private	
	Owner/Operator Type:	Owner	
	Owner/Op start date:	05/03/2004	
	Owner/Op end date:	Not reported	
	Owner/operator name:	MARK STEPUTIS	
	Owner/operator address:	451 E BROADWAY DR #107	
		FORT COLLINS, CO 80525	
	Owner/operator country:	Not reported	
	Owner/operator telephone:	(800) 833-4263	
	Legal status:	Private	
	Owner/Operator Type:	Owner	
	Owner/Op start date:	02/02/1800	
	Owner/Op end date:	Not reported	

EDR ID Number

Database(s) EPA ID Number

1001486944

ISION GRAPHICS (Continued)		1001486944	
Owner/operator name:	VISION GRAPHICS INCORPORATED		
Owner/operator address:	BOEING DR		
	LOVELAND, CO 80538		
Owner/operator country:	US		
Owner/operator telephone:	(970) 613-0608		
Legal status:	Private		
Owner/Operator Type:	Operator		
Owner/Op start date:	12/22/2003		
Owner/Op end date:			
Owner/Op end date.	Not reported		
Handler Activities Summary:	unata Ala		
U.S. importer of hazardous v			
Mixed waste (haz. and radio			
Recycler of hazardous waste			
Transporter of hazardous wa			
Treater, storer or disposer of			
Underground injection activit			
On-site burner exemption:	No		
Furnace exemption:	No		
Used oil fuel burner:	No		
Used oil processor:	No		
User oil refiner:	No		
Used oil fuel marketer to bur	ner: No		
Used oil Specification marke	ter: No		
Used oil transfer facility:	Yes		
Used oil transporter:	No		
. Waste code:	D001		
. Waste name:	IGNITABLE WASTE		
. Waste hame.	IGNITABLE WASTE		
Historical Generators:			
	nr: 05/02/2004		
Date form received by agend Site name:	VISION GRAPHICS		
Classification:	Large Quantity Generator		
. Waste code:	D001		
. Waste name:	IGNITABLE WASTE		
Date form received by agend			
Site name:	VISION GRAPHICS INCORPORATED		
Classification:	Large Quantity Generator		
. Waste code:	D001		
. Waste name:	IGNITABLE WASTE		
. Waste code:	F003		
. Waste name:			
. Waste flame.	THE FOLLOWING SPENT NONHALOGENATED SOLVENTS: XYLEI ACETATE, ETHYL BENZENE, ETHYL ETHER, METHYL ISOBUTYL		
	ALCOHOL, CYCLOHEXANONE, AND METHANOL; ALL SPENT SOL		
	MIXTURES/BLENDS CONTAINING, BEFORE USE, ONLY THE ABO		
	NONHALOGENATED SOLVENTS; AND ALL SPENT SOLVENT MIX		
	CONTAINING, BEFORE USE, ONE OR MORE OF THE ABOVE NON		
	SOLVENTS, AND A TOTAL OF TEN PERCENT OR MORE (BY VOLI		

MIXTURES.

MORE OF THOSE SOLVENTS LISTED IN F001, F002, F004, AND F005; AND STILL BOTTOMS FROM THE RECOVERY OF THESE SPENT SOLVENTS AND SPENT SOLVENT

EDR ID Number

Database(s) EPA ID Number

1001486944

VISION GRAPHICS (Continued)	
Date form received by agency	: 12/22/2003
Site name:	VISION GRAPHICS
Classification:	Large Quantity Generator
. Waste code:	D001
. Waste name:	IGNITABLE WASTE
Date form received by agency	:09/16/2002
Site name:	VISION GRAPHICS
Classification:	Large Quantity Generator
. Waste code:	D001
. Waste name:	IGNITABLE WASTE
Date form received by agency	:05/11/1999
Site name:	VISION GRAPHICS
Classification:	Small Quantity Generator
Facility Has Received Notices of	Violations
Regulation violated:	SR - 262.40
Area of violation:	Generators - Records/Reporting
Date violation determined:	01/07/2004
Date achieved compliance:	03/03/2004
Violation lead agency:	State
Enforcement action:	V3 Conversion Compliance Advisory
Enforcement action date:	01/07/2004
Enf. disposition status:	Not reported
Enf. disp. status date: Enforcement lead agency:	Not reported State
Proposed penalty amount:	Not reported
Final penalty amount:	Not reported
Paid penalty amount:	Not reported
Regulation violated:	SR - 262.34.A.4
Area of violation:	Generators - Pre-transport
Date violation determined:	01/07/2004
Date achieved compliance:	03/03/2004
Violation lead agency:	State
Enforcement action:	V3 Conversion Compliance Advisory
Enforcement action date:	01/07/2004
Enf. disposition status:	Not reported
Enf. disp. status date:	Not reported
Enforcement lead agency:	State
Proposed penalty amount:	Not reported
Final penalty amount: Paid penalty amount:	Not reported Not reported
Pogulation violated:	CD DADT 260
Regulation violated: Area of violation:	SR - PART 268 LDR - General
Date violation determined:	01/07/2004
Date achieved compliance:	03/03/2004
Violation lead agency:	State
Enforcement action:	V3 Conversion Compliance Advisory
Enforcement action date:	01/07/2004
Enf. disposition status:	Not reported
Enf. disp. status date:	Not reported
Enforcement lead agency:	State

EDR ID Number

Database(s) EPA ID Number

1001486944

### VISION GRAPHICS (Continued)

Proposed penalty amount:	Not reported
Final penalty amount:	Not reported
Paid penalty amount:	Not reported
Regulation violated: Area of violation: Date violation determined: Date achieved compliance: Violation lead agency: Enforcement action: Enforcement action date: Enf. disposition status: Enf. disp. status date: Enforcement lead agency: Proposed penalty amount: Final penalty amount: Paid penalty amount:	SR - 262.34.A.4 Generators - Pre-transport 08/06/2002 09/08/2003 State V3 Conversion Compliance Advisory 08/06/2002 Not reported Not reported State Not reported Not reported Not reported Not reported Not reported
Regulation violated: Area of violation: Date violation determined: Date achieved compliance: Violation lead agency: Enforcement action: Enf. disposition status: Enf. disp. status date: Enforcement lead agency: Proposed penalty amount: Final penalty amount: Paid penalty amount:	SR - 262.41 Generators - Records/Reporting 08/06/2002 09/08/2003 State V3 Conversion Compliance Advisory 08/06/2002 Not reported Not reported State Not reported Not reported Not reported Not reported
Evaluation Action Summary: Evaluation date: Evaluation: Area of violation: Date achieved compliance: Evaluation lead agency:	09/14/2004 NON-FINANCIAL RECORD REVIEW Not reported Not reported State
Evaluation date:	01/07/2004
Evaluation:	COMPLIANCE EVALUATION INSPECTION ON-SITE
Area of violation:	Generators - Records/Reporting
Date achieved compliance:	03/03/2004
Evaluation lead agency:	State
Evaluation date:	01/07/2004
Evaluation:	COMPLIANCE EVALUATION INSPECTION ON-SITE
Area of violation:	LDR - General
Date achieved compliance:	03/03/2004
Evaluation lead agency:	State
Evaluation date:	01/07/2004
Evaluation:	COMPLIANCE EVALUATION INSPECTION ON-SITE
Area of violation:	Generators - Pre-transport
Date achieved compliance:	03/03/2004
Evaluation lead agency:	State

EDR ID Number

Database(s) EPA ID Number

1001486944

### VISION GRAPHICS (Continued)

ISI	ON GRAPHICS (Continued)	
	Evaluation date: Evaluation: Area of violation: Date achieved compliance: Evaluation lead agency:	09/08/2003 NON-FINANCIAL RECORD REVIEW Not reported Not reported State
	Evaluation date: Evaluation: Area of violation: Date achieved compliance: Evaluation lead agency:	08/06/2002 COMPLIANCE EVALUATION INSPECTION ON-SITE LDR - General 03/03/2004 State
	Evaluation date: Evaluation: Area of violation: Date achieved compliance: Evaluation lead agency:	08/06/2002 COMPLIANCE EVALUATION INSPECTION ON-SITE Generators - Pre-transport 09/08/2003 State
	Evaluation date: Evaluation: Area of violation: Date achieved compliance: Evaluation lead agency:	08/06/2002 COMPLIANCE EVALUATION INSPECTION ON-SITE Generators - Records/Reporting 03/03/2004 State
	Evaluation date: Evaluation: Area of violation: Date achieved compliance: Evaluation lead agency:	08/06/2002 COMPLIANCE EVALUATION INSPECTION ON-SITE Generators - Pre-transport 03/03/2004 State
	Evaluation date: Evaluation: Area of violation: Date achieved compliance: Evaluation lead agency:	08/06/2002 COMPLIANCE EVALUATION INSPECTION ON-SITE Generators - Records/Reporting 09/08/2003 State
F	INDS:	
	Registry ID:	110002356646
	Subsystem	ation System netric Information Retrieval System (AIRS) Facility ) replaces the former Compliance Data System (CDS), the nission Data System (NEDS), and the Storage and Retrieva

Subsystem) replaces the former Compliance Data System (CDS), the National Emission Data System (NEDS), and the Storage and Retrieval of Aerometric Data (SAROAD). AIRS is the national repository for information concerning airborne pollution in the United States. AFS is used to track emissions and compliance data from industrial plants. AFS data are utilized by states to prepare State Implementation Plans to comply with regulatory programs and by EPA as an input for the estimation of total national emissions. AFS is undergoing a major redesign to support facility operating permits required under Title V of the Clean Air Act.

AIR EMISSIONS CLASSIFICATION UNKNOWN

Colorado's Department of Public Health & Environment (CDPHE)'s web-based database that allows environmental program managers to edit their facility locations and allows users to view this information

EDR ID Number

Site		Database(s)	EPA ID Number
VISION GRAPHICS (Continued)			1001486944
read-only.			
Conservation a events and act and treat, store program staff t	national information system that supports the Resource and Recovery Act (RCRA) program through the tracking of ivities related to facilities that generate, transport, a, or dispose of hazardous waste. RCRAInfo allows RCRA o track the notification, permit, compliance, and on activities required under RCRA.		
HAZARDOUS	WASTE BIENNIAL REPORTER		
AIR MINOR			
ECHO:			
Envid:	1001486944		
Registry ID:	110002356646		
DFR URL:	http://echo.epa.gov/detailed_facility_report?fid=110	002356646	
US AIRS MINOR:			
Envid:	1001486944		
Region Code:	08		
Programmatic ID:	AIR CO000000806900344		
Facility Registry ID:	110002356646		
D and B Number:	Not reported		
Primary SIC Code:	2759		
NAICS Code:	323113		
Default Air Classification Code:	MIN		
Facility Type of Ownership Code: Air CMS Category Code:			
HPV Status:	Not reported Not reported		
US AIRS MINOR:			
Region Code:	08		
Programmatic ID:	AIR CO000000806900344		
Facility Registry ID:	110002356646		
Air Operating Status Code:	OPR		
Default Air Classification Code:	MIN		
Air Program:	State Implementation Plan for National Primary and Seco	ndary Ambie	nt Air Quality Standa
Activity Date:	2003-11-25 00:00:00		
Activity Status Date:	Not reported		
Activity Group:	Compliance Monitoring		
Activity Type: Activity Status:	Inspection/Evaluation Not reported		
-			
Region Code: Programmatic ID:	08 AIR CO000000806000344		
Facility Registry ID:	AIR CO000000806900344 110002356646		
Air Operating Status Code:	OPR		
Default Air Classification Code:	MIN		
Air Program:	State Implementation Plan for National Primary and Seco	ndary Ambie	nt Air Quality Standa
Activity Date:	2007-04-20 00:00:00	,	,
Activity Status Date:	Not reported		
Activity Group:	Compliance Monitoring		
Activity Type:	Inspection/Evaluation		
Activity Status:	Not reported		

Map ID
Direction
Distance
Distance (ft.)Site

AIR CO000000806900344

110002356646

Not reported

Not reported

. 2011-06-22 00:00:00

Compliance Monitoring

Inspection/Evaluation

80

OPR

MIN

EDR ID Number

Database(s) **EPA ID Number** 

#### 1001486944

#### **VISION GRAPHICS (Continued)**

Region Code: Programmatic ID: Facility Registry ID: Air Operating Status Code: Default Air Classification Code: Air Program: Activity Date: Activity Status Date: Activity Group: Activity Type: Activity Status:

8

#### **BURKE CLEANERS** 5635 BOEING DR LOVELAND, CO 80538

CORRACTS 1004679990 RCRA NonGen / NLR FINDS CO DRYCLEANERS CO AIRS **US AIRS** ECHO

State Implementation Plan for National Primary and Secondary Ambient Air Quality Standards

COR00003590

CORRACTS:

EPA ID: EPA Region: Area Name: Actual Date: Action: NAICS Code(s): Original schedule date:	COR000003590 08 ENTIRE SITE 20141203 CA834OM 81232 Drycleaning and Laundry Services (except Coin-Operated) Not reported
Schedule end date:	Not reported
EPA ID: EPA Region: Area Name:	COR000003590 08 ENTIRE SITE
Actual Date:	20141105
Action:	CA831OM
NAICS Code(s):	81232
Original schedule date: Schedule end date:	Drycleaning and Laundry Services (except Coin-Operated) Not reported Not reported
EPA ID:	COR000003590
EPA Region:	08
Area Name:	ENTIRE SITE
Actual Date:	20120807
Action:	CA060 - Notice of Contamination
NAICS Code(s):	81232
	Drycleaning and Laundry Services (except Coin-Operated)
Original schedule date:	Not reported
Schedule end date:	Not reported
EPA ID:	COR000003590
EPA Region:	08
Area Name:	ENTIRE SITE
Actual Date:	20120808

EDR ID Number

Database(s) EPA ID Number

1004679990

A ation:	CANTONE REA Determination Of Need For An REL RELie Needers
Action: NAICS Code(s):	CA070YE - RFA Determination Of Need For An RFI, RFI is Necessary 81232
	Drycleaning and Laundry Services (except Coin-Operated)
Original schedule date:	
Schedule end date:	Not reported
EPA ID:	COR000003590
EPA Region:	08
Area Name:	ENTIRE SITE
Actual Date:	20120808
Action:	CA100 - RFI Imposition
NAICS Code(s):	81232 Drycleaning and Laundry Services (except Coin-Operated)
Original schedule date:	
Schedule end date:	Not reported
	Notreported
EPA ID:	COR00003590
EPA Region:	08
Area Name:	ENTIRE SITE
Actual Date:	20130208
Action:	CA811
NAICS Code(s):	81232
<b>.</b>	Drycleaning and Laundry Services (except Coin-Operated)
Original schedule date:	•
Schedule end date:	Not reported
EPA ID:	COR00003590
EPA Region:	08
Area Name:	ENTIRE SITE
Actual Date:	20130208
Action:	CA814
NAICS Code(s):	81232
<b>.</b>	Drycleaning and Laundry Services (except Coin-Operated)
Original schedule date:	
Schedule end date:	Not reported
EPA ID:	COR00003590
EPA Region:	08
Area Name:	ENTIRE SITE
Actual Date:	20131008
Action:	CA834
NAICS Code(s):	81232
<u> </u>	Drycleaning and Laundry Services (except Coin-Operated)
Original schedule date:	
Schedule end date:	Not reported
EPA ID:	COR000003590
EPA Region:	08
Area Name:	ENTIRE SITE
Actual Date:	20120910
Action:	CA060 - Notice of Contamination
NAICS Code(s):	81232
	Drycleaning and Laundry Services (except Coin-Operated)
Original schedule date:	
Schedule end date:	Not reported
	COP00003590
EPA ID:	COR000003590

EDR ID Number

Database(s) EPA ID Number

1004679990

RKE CLEANERS (Contin	nued)
EPA Region: Area Name: Actual Date: Action:	08 ENTIRE SITE 20140311 CA831
NAICS Code(s): Original schedule date:	81232 Drycleaning and Laundry Services (except Coin-Operated)
Schedule end date:	Not reported
EPA ID: EPA Region:	COR000003590 08
Area Name: Actual Date: Action:	ENTIRE SITE 20150312 CA300 - CMS Workplan Approved
NAICS Code(s):	81232 Drycleaning and Laundry Services (except Coin-Operated)
Original schedule date: Schedule end date:	Not reported Not reported
EPA ID: EPA Region:	COR000003590 08
Area Name: Actual Date:	ENTIRE SITE 20140513
Action: NAICS Code(s):	CA834 81232 Drycleaning and Laundry Services (except Coin-Operated)
Original schedule date: Schedule end date:	
EPA ID: EPA Region:	COR000003590 08
Area Name: Actual Date:	ENTIRE SITE
Action:	20140513 CA320 - CMS Supplemental Information Deemed Satisfactory
NAICS Code(s):	81232 Drycleaning and Laundry Services (except Coin-Operated)
Original schedule date: Schedule end date:	
EPA ID:	COR000003590
EPA Region: Area Name:	08 ENTIRE SITE
Actual Date:	20150114
Action: NAICS Code(s):	CA260 - CMS Workplan Received 81232 Drycleaning and Laundry Services (except Coin-Operated)
Original schedule date: Schedule end date:	
Schedule end date: EPA ID:	Not reported Not reported COR000003590
Schedule end date: EPA ID: EPA Region:	Not reported Not reported COR000003590 08
Schedule end date: EPA ID:	Not reported Not reported COR000003590
Schedule end date: EPA ID: EPA Region: Area Name: Actual Date: Action:	Not reported Not reported COR000003590 08 ENTIRE SITE 20130515 CA200 - RFI Approved
Schedule end date: EPA ID: EPA Region: Area Name: Actual Date:	Not reported Not reported COR000003590 08 ENTIRE SITE 20130515

EDR ID Number

Database(s) EPA ID Number

1004679990

Schedule end date:	Not reported
EPA ID: EPA Region:	COR000003590 08
Area Name: Actual Date:	ENTIRE SITE 20130515
Action:	CA400 - Date For Remedy Selection (CM Imposed)
NAICS Code(s):	81232
Original ask shuls data.	Drycleaning and Laundry Services (except Coin-Operated)
Original schedule date: Schedule end date:	Not reported
EPA ID:	COR000003590
EPA Region: Area Name:	08 ENTIRE SITE
Actual Date:	20130819
Action:	CA834
NAICS Code(s):	81232
Original schedule date:	Drycleaning and Laundry Services (except Coin-Operated) Not reported
Schedule end date:	Not reported
EPA ID:	COR000003590
EPA Region: Area Name:	08 ENTIRE SITE
Actual Date:	20130819
Action:	CA831
NAICS Code(s):	81232
Original schedule date:	Drycleaning and Laundry Services (except Coin-Operated)
Schedule end date:	Not reported
EPA ID: EPA Region:	COR000003590 08
Area Name:	ENTIRE SITE
Actual Date:	20151019
Action:	CA834AS
NAICS Code(s):	81232
Original schedule date:	Drycleaning and Laundry Services (except Coin-Operated)
Schedule end date:	Not reported
EPA ID:	COR000003590
EPA Region: Area Name:	08 ENTIRE SITE
Actual Date:	20130919
Action:	CA831
NAICS Code(s):	81232
<b>O</b> · · · · · · · · · · ·	Drycleaning and Laundry Services (except Coin-Operated)
Original schedule date: Schedule end date:	Not reported Not reported
Concure chu date.	
EPA ID:	COR00003590
EPA Region:	08 ENTIDE OFFE
Area Name: Actual Date:	ENTIRE SITE 20150220
Action:	CA260 - CMS Workplan Received

EDR ID Number

Database(s) EPA ID Number

# 1004679990

	nacaj
NAICS Code(s):	81232 Drycleaning and Laundry Services (except Coin-Operated)
Original schedule date: Schedule end date:	
EPA ID:	COR00003590
EPA Region:	08
Area Name:	ENTIRE SITE
Actual Date:	20130422
Action:	CA190 - RFI Report Received
NAICS Code(s):	81232
	Drycleaning and Laundry Services (except Coin-Operated)
Original schedule date:	
Schedule end date:	Not reported
EPA ID:	COR000003590
EPA Region:	08
Area Name:	ENTIRE SITE
Actual Date:	20130422
Action:	CA340 - CMS Report Received
NAICS Code(s):	81232
	Drycleaning and Laundry Services (except Coin-Operated)
Original schedule date:	
Schedule end date:	Not reported
EPA ID:	COR00003590
EPA Region:	08
Area Name:	ENTIRE SITE
Actual Date:	20140424
Action:	CA831
NAICS Code(s):	81232
	Drycleaning and Laundry Services (except Coin-Operated)
Original schedule date:	
Schedule end date:	Not reported
EPA ID:	COR00003590
EPA Region:	08
Area Name:	ENTIRE SITE
Actual Date:	20140424
Action:	CA310 - CMS Supplemental Information Received
NAICS Code(s):	81232
	Drycleaning and Laundry Services (except Coin-Operated)
Original schedule date:	
Schedule end date:	Not reported
	COR000002500
EPA ID: EPA Region:	COR000003590
Area Name:	08 ENTIDE SITE
Actual Date:	ENTIRE SITE
	20120926
Action:	CA075ME - CA Prioritization, Facility or area was assigned a medium corrective action priority
NAICS Code(s):	81232
	Drycleaning and Laundry Services (except Coin-Operated)
Original schedule date:	
Schedule end date:	Not reported
EPA ID:	COR00003590

EDR ID Number

Database(s) EPA ID Number

1004679990

RKE CLEANERS (Co	ontinued)
EPA Region: Area Name: Actual Date: Action: NAICS Code(s):	08 ENTIRE SITE 20120926 CA110 - RFI Workplan Received 81232 Englanding and Leurada: Carriege (support Onio Constant)
Original schedule d Schedule end date:	•
EPA ID: EPA Region: Area Name: Actual Date: Action: NAICS Code(s): Original schedule d Schedule end date:	•
EPA ID: EPA Region: Area Name: Actual Date: Action: NAICS Code(s): Original schedule d Schedule end date:	•
EPA ID: EPA Region: Area Name: Actual Date: Action: NAICS Code(s): Original schedule d Schedule end date:	•
EPA ID: EPA Region: Area Name: Actual Date: Action: NAICS Code(s): Original schedule d Schedule end date:	
EPA ID: EPA Region: Area Name: Actual Date: Action: NAICS Code(s): Original schedule d	COR000003590 08 ENTIRE SITE 20150930 CA831AS 81232 Drycleaning and Laundry Services (except Coin-Operated) ate: Not reported

EDR ID Number

Database(s) EPA ID Number

BURKE CLEANERS (Continued)			
Schedule end date: Not r	reported		
RCRA NonGen / NLR:			
Date form received by agency	y:02/11/2013		
Facility name:	BURKE CLEANERS		
Facility address:	5635 BOEING DR		
·	LOVELAND, CO 805388811		
EPA ID:	COR000003590		
Mailing address:	BOEING DR		
Mailing address.			
Contact:	LOVELAND, CO 805388811 TIM D BURKE		
Contact address:	BOEING DR		
	LOVELAND, CO 805388811		
Contact country:	US		
Contact telephone:	(970) 203-9600		
Telephone ext.:	3		
Contact email:	Not reported		
EPA Region:	08		
Land type:	Private		
Classification:	Non-Generator		
Description:	Handler: Non-Generators do not presently generate hazardous waste		
Owner/Operator Summary:			
Owner/operator name:	TIM BURKE		
Owner/operator address:	BOEING DR		
	LOVELAND, CO 80538		
Owner/operator country:	US		
Owner/operator telephone:	(970) 203-9600		
Legal status:	Private		
Owner/Operator Type:	Owner		
Owner/Op start date:	12/17/2008		
Owner/Op end date:	Not reported		
Owner/operator name:	BURKE CLEANERS		
Owner/operator address:	BOEING DR		
	LOVELAND, CO 80538		
Owner/operator country:	US		
Owner/operator telephone:	(970) 203-9600		
Legal status:	Private		
Owner/Operator Type:	Operator		
Owner/Op start date:	12/17/2008		
Owner/Op end date:	Not reported		
Handler Activities Summary:			
U.S. importer of hazardous w	aste: No		
Mixed waste (haz. and radioa			
Recycler of hazardous waste			
Transporter of hazardous waste			
Treater, storer or disposer of			
Underground injection activity			
On-site burner exemption:	No		
Furnace exemption:	No		
Used oil fuel burner:	No		
	No		
Used oil processor: User oil refiner:	No		
Used oil fuel marketer to burn			
Used on ruel marketer to burn			

		[]		
Map ID		MAP FINDINGS		
Direction Distance				EDR ID Number
Distance (f	t.)Site		Database(s)	EPA ID Number
	BURKE CLEANERS (Conti	nued)		1004679990
	Used oil Specification m			
	Used oil transfer facility: Used oil transporter:	No No		
	. Waste code: . Waste name:	F002 THE FOLLOWING SPENT HALOGENATED SOLVENT METHYLENE CHLORIDE, TRICHLOROETHYLENE, 1 CHLOROBENZENE, 1,1,2-TRICHLORO-1,2,2-TRIFLU ORTHO-DICHLOROBENZENE, TRICHLOROFLUORO TRICHLOROETHANE; ALL SPENT SOLVENT MIXTUF USE, A TOTAL OF TEN PERCENT OR MORE (BY VO ABOVE HALOGENATED SOLVENTS OR THOSE SOL F005; AND STILL BOTTOMS FROM THE RECOVERY SPENT SOLVENT MIXTURES.	,1,1-TRICHLORO OROETHANE, METHANE, AND RES/BLENDS CO LUME) OF ONE ( LVENTS LISTED I	ETHANE, 1,1,2, NTAINING, BEFORE DR MORE OF THE N F001, F004, AND
	Historical Generators:			
	Date form received by a			
	Site name: Classification:	BURKE CLEANERS Conditionally Exempt Small Quantity Generator		
	Olassification.			
	. Waste code: . Waste name:	F002 THE FOLLOWING SPENT HALOGENATED SOLVENT		
		METHYLENE CHLORIDE, TRICHLOROETHYLENE, 1 CHLOROBENZENE, 1,1,2-TRICHLORO-1,2,2-TRIFLU ORTHO-DICHLOROBENZENE, TRICHLOROFLUORO TRICHLOROETHANE; ALL SPENT SOLVENT MIXTUF USE, A TOTAL OF TEN PERCENT OR MORE (BY VO ABOVE HALOGENATED SOLVENTS OR THOSE SOL F005; AND STILL BOTTOMS FROM THE RECOVERY SPENT SOLVENT MIXTURES.	OROETHANE, METHANE, AND RES/BLENDS CO LUME) OF ONE ( LVENTS LISTED I	1,1,2, NTAINING, BEFORE DR MORE OF THE N F001, F004, AND
	Date form received by a	• •		
	Site name: Classification:	BURKE CLEANERS Small Quantity Generator		
	. Waste code: . Waste name:	F002 THE FOLLOWING SPENT HALOGENATED SOLVENT METHYLENE CHLORIDE, TRICHLOROETHYLENE, 1 CHLOROBENZENE, 1,1,2-TRICHLORO-1,2,2-TRIFLU ORTHO-DICHLOROBENZENE, TRICHLOROFLUORO TRICHLOROETHANE; ALL SPENT SOLVENT MIXTUF USE, A TOTAL OF TEN PERCENT OR MORE (BY VO ABOVE HALOGENATED SOLVENTS OR THOSE SOL F005; AND STILL BOTTOMS FROM THE RECOVERY SPENT SOLVENT MIXTURES.	,1,1-TRICHLORO OROETHANE, METHANE, AND RES/BLENDS CO LUME) OF ONE ( LVENTS LISTED I	ETHANE, 1,1,2, NTAINING, BEFORE DR MORE OF THE N F001, F004, AND
	Date form received by a Site name: Classification:	gency:01/22/1996 BURKE CLEANERS Conditionally Exempt Small Quantity Generator		
	. Waste code: . Waste name:	D007 CHROMIUM		
	. Waste code: . Waste name:	D039 TETRACHLOROETHYLENE		
	. Waste code:	D040		

MAP FINDINGS Map ID EDR ID Number Direction Distance Distance (ft.)Site Database(s) **EPA ID Number BURKE CLEANERS (Continued)** 1004679990 . Waste name: TRICHLORETHYLENE F002 Waste code: THE FOLLOWING SPENT HALOGENATED SOLVENTS: TETRACHLOROETHYLENE, Waste name: METHYLENE CHLORIDE, TRICHLOROETHYLENE, 1,1,1-TRICHLOROETHANE, CHLOROBENZENE, 1,1,2-TRICHLORO-1,2,2-TRIFLUOROETHANE, ORTHO-DICHLOROBENZENE, TRICHLOROFLUOROMETHANE, AND 1,1,2, TRICHLOROETHANE; ALL SPENT SOLVENT MIXTURES/BLENDS CONTAINING, BEFORE USE, A TOTAL OF TEN PERCENT OR MORE (BY VOLUME) OF ONE OR MORE OF THE ABOVE HALOGENATED SOLVENTS OR THOSE SOLVENTS LISTED IN F001, F004, AND F005; AND STILL BOTTOMS FROM THE RECOVERY OF THESE SPENT SOLVENTS AND SPENT SOLVENT MIXTURES. Corrective Action Summary: Event date: 08/07/2012 Event: Notice of Contamination Event date: 08/08/2012 Event: **RFI** Imposition Event date: 08/08/2012 Event: RFA Determination Of Need For An RFI, RFI is Necessary; Event date: 09/10/2012 Event: Notice of Contamination Event date: 09/26/2012 Event: CA Prioritization, Facility or area was assigned a medium corrective action priority. Event date: 09/26/2012 Event: RFA Determination Of Need For An RFI, RFI is Necessary; Event date: 09/26/2012 Event: **RFI** Workplan Received Event date: 09/27/2012 Event: **RFI Workplan Approved** 02/08/2013 Event date: Event: CA814 Event date: 02/08/2013 Event: CA811 Event date: 04/22/2013 Event: **RFI** Report Received Event date: 04/22/2013 Event: CMS Report Received Event date: 05/15/2013 Event: **RFI** Approved Event date: 05/15/2013 Event: Date For Remedy Selection (CM Imposed)

EDR ID Number

Database(s) EPA ID Number

BURKE CLEANERS (Continued)	
Event date:	08/19/2013
Event:	CA834
Event date:	08/19/2013
Event:	CA831
Event date:	09/19/2013
Event:	CA831
Event date:	10/08/2013
Event:	CA834
Event date:	03/11/2014
Event:	CA831
Event date:	03/28/2014
Event:	CA834
Event date:	04/24/2014
Event:	CMS Supplemental Information Received
Event date:	04/24/2014
Event:	CA831
Event date:	05/13/2014
Event:	CMS Supplemental Information Deemed Satisfactory
Event date:	05/13/2014
Event:	CA834
Event date:	11/05/2014
Event:	CA831OM
Event date:	12/03/2014
Event:	CA834OM
Event date:	01/14/2015
Event:	CMS Workplan Received
Event date:	01/29/2015
Event:	CMS Workplan Approved
Event date:	02/20/2015
Event:	CMS Workplan Received
Event date:	03/12/2015
Event:	CMS Workplan Approved
Event date:	09/30/2015
Event:	CA831AS
Event date:	10/19/2015
Event:	CA834AS
Facility Has Received Notices of	Violations:
Regulation violated:	Not reported
Area of violation:	Generators - General

Map ID Direction Distance Distance (ft.)Site

#### EDR ID Number

Database(s) EPA ID Number

1004679990

#### **BURKE CLEANERS (Continued)** Date violation determined: 06/22/2010 Date achieved compliance: 07/13/2010 Violation lead agency: State COMPLIANCE ADVISORY Enforcement action: Enforcement action date: 06/22/2010 Enf. disposition status: Not reported Enf. disp. status date: Not reported Enforcement lead agency: State Proposed penalty amount: Not reported Final penalty amount: Not reported Paid penalty amount: Not reported Regulation violated: Not reported Area of violation: Generators - Pre-transport Date violation determined: 06/22/2010 Date achieved compliance: 07/13/2010 Violation lead agency: State COMPLIANCE ADVISORY Enforcement action: Enforcement action date: 06/22/2010 Enf. disposition status: Not reported Enf. disp. status date: Not reported Enforcement lead agency: State Proposed penalty amount: Not reported Final penalty amount: Not reported Paid penalty amount: Not reported **Evaluation Action Summary:** Evaluation date: 05/13/2014 Evaluation: FOCUSED COMPLIANCE INSPECTION Not reported Area of violation: Date achieved compliance: Not reported Evaluation lead agency: State 02/16/2012 Evaluation date: FACILITY SELF DISCLOSURE Evaluation: Area of violation: Not reported Date achieved compliance: Not reported Evaluation lead agency: State Evaluation date: 07/26/2011 COMPLIANCE EVALUATION INSPECTION ON-SITE Evaluation: Area of violation: Not reported Date achieved compliance: Not reported Evaluation lead agency: State Evaluation date: 02/04/2011 Evaluation: FACILITY SELF DISCLOSURE Area of violation: Not reported Date achieved compliance: Not reported Evaluation lead agency: State Evaluation date: 07/22/2010 FOCUSED COMPLIANCE INSPECTION Evaluation: Area of violation: Not reported Not reported Date achieved compliance: Evaluation lead agency: State

EDR ID Number

1004679990

Database(s) EPA ID Number

#### BURKE CLEANERS (Continued)

Evaluation date: 06/22/2010 COMPLIANCE EVALUATION INSPECTION ON-SITE Evaluation: Area of violation: Generators - Pre-transport 07/13/2010 Date achieved compliance: Evaluation lead agency: State Evaluation date: 06/22/2010 Evaluation: COMPLIANCE EVALUATION INSPECTION ON-SITE Area of violation: Generators - General Date achieved compliance: 07/13/2010 Evaluation lead agency: State Evaluation date: 02/02/2010 Evaluation: FACILITY SELF DISCLOSURE Area of violation: Not reported Date achieved compliance: Not reported Evaluation lead agency: State Evaluation date: 04/02/2009 COMPLIANCE EVALUATION INSPECTION ON-SITE Evaluation: Area of violation: Not reported Date achieved compliance: Not reported Evaluation lead agency: State 03/12/2008 Evaluation date: FOCUSED COMPLIANCE INSPECTION Evaluation: Area of violation: Not reported Date achieved compliance: Not reported Evaluation lead agency: State Evaluation date: 01/23/2008 Evaluation: FACILITY SELF DISCLOSURE Area of violation: Not reported Date achieved compliance: Not reported Evaluation lead agency: State FINDS: Registry ID: 110001757947 Environmental Interest/Information System AFS (Aerometric Information Retrieval System (AIRS) Facility Subsystem) replaces the former Compliance Data System (CDS), the National Emission Data System (NEDS), and the Storage and Retrieval of Aerometric Data (SAROAD). AIRS is the national repository for information concerning airborne pollution in the United States. AFS is

Aerometric Data (SAROAD). AIRS is the national repository for information concerning airborne pollution in the United States. AFS is used to track emissions and compliance data from industrial plants. AFS data are utilized by states to prepare State Implementation Plans to comply with regulatory programs and by EPA as an input for the estimation of total national emissions. AFS is undergoing a major redesign to support facility operating permits required under Title V of the Clean Air Act.

AIR EMISSIONS CLASSIFICATION UNKNOWN

RCRAInfo is a national information system that supports the Resource Conservation and Recovery Act (RCRA) program through the tracking of events and activities related to facilities that generate, transport,

EDR ID Number

Database(s) EPA ID Number

## **BURKE CLEANERS (Continued)**

#### 1004679990

and treat, store, or dispose of hazardous waste. RCRAInfo allows RCRA program staff to track the notification, permit, compliance, and corrective action activities required under RCRA.

AIR MINOR

DRYCLEANERS:	202.0211
Facility Id:	069-0311
Contact Person:	TIM BURKE
Site Latitude:	402703.826
Site Longitude:	1045946.7924
Site UTM Zone:	13
Site UTM Horiz:	500.311
Site UTM Vert:	4477.823
Site Owner Name:	TIM BURKE
Site Owner Mail Addr:	5635 BOEING DRIVE
Site Owner Mail City/Zip:	LOVELAND, 08 80538
Site Owner Phone:	(970)203-9600
Construction Permit Num:	96LR781.CN
Emission Process Desc:	PERC USAGE
Annual Throughput:	0
Annual Throughput Units:	GALLONS SOLVENT CONSUMED
Emission Unit Id:	001
Emission Process Id:	01
Emission Unit Desc:	FOUR A'DINA D/D UNITS.CN
Equipment Manufacturer:	ADINA
Equipment Model:	5-55
Serial # Of Equipment:	18610
Facility Id:	069-0311
Contact Person:	TIM BURKE
Site Latitude:	402703.826
Site Longitude:	1045946.7924
Site UTM Zone:	13
Site UTM Horiz:	500.311
Site UTM Vert:	4477.823
Site Owner Name:	TIM BURKE
Site Owner Mail Addr:	5635 BOEING DRIVE
Site Owner Mail City/Zip:	LOVELAND, 08 80538
Site Owner Phone:	(970)203-9600
Construction Permit Num:	96LR781.CN
Emission Process Desc:	PERC USAGE
Annual Throughput:	0
Annual Throughput Units:	GALLONS SOLVENT CONSUMED
Emission Unit Id:	001
Emission Process Id:	01
Emission Unit Desc:	FOUR A'DINA D/D UNITS.CN
Equipment Manufacturer:	ADINA
Equipment Model:	5-55
Serial # Of Equipment:	17864
Facility Id:	069-0311
Contact Person:	TIM BURKE
Site Latitude:	402703.826
Site Longitude:	1045946.7924
Site UTM Zone:	13

Map ID Direction Distance Distance (ft.)Site

EDR ID Number

Database(s) EPA ID Number

## BURKE CLEANERS (Continued)

Site UTM Horiz:	500.311
Site UTM Vert:	4477.823
Site Owner Name:	TIM BURKE
Site Owner Mail Addr:	5635 BOEING DRIVE
Site Owner Mail City/Zip:	LOVELAND, 08 80538
Site Owner Phone:	(970)203-9600
Construction Permit Num:	96LR781.CN
Emission Process Desc:	PERC USAGE
Annual Throughput:	0
Annual Throughput Units:	GALLONS SOLVENT CONSUMED
Emission Unit Id:	001
Emission Unit Id:	01
Emission Unit Desc:	FOUR A'DINA D/D UNITS.CN
Equipment Manufacturer:	ADINA
Equipment Model:	5-75
Serial # Of Equipment:	19363
Facility Id:	069-0311
Contact Person:	TIM BURKE
Site Latitude:	402703.826
Site Longitude:	1045946.7924
Site UTM Zone:	13
Site UTM Horiz:	500.311
Site UTM Vert:	4477.823
Site Owner Name:	TIM BURKE
Site Owner Mail Addr:	5635 BOEING DRIVE
Site Owner Mail City/Zip:	LOVELAND, 08 80538
Site Owner Phone:	(970)203-9600
Construction Permit Num:	96LR781.CN
Emission Process Desc:	PERC USAGE
Annual Throughput:	0
Annual Throughput Units:	GALLONS SOLVENT CONSUMED
Emission Unit Id:	001
Emission Process Id:	01
Emission Unit Desc:	FOUR A'DINA D/D UNITS.CN
Equipment Manufacturer:	ADINA
Equipment Model:	5-55
Serial # Of Equipment:	18029
CO AIRS: County/Plant ID: Contact Person: Contact Phone: Latitude: Longitude: SIC Primary: NAICS Primary: Unique Emmission Unit ID: Construction Permit Number: Emission Unit Description: Full Pollutant Name: Site-wide Estimated Emissions Site-wide Estimated Emissions	
Contact Person:	TIM BURKE
Contact Phone:	(970)203-9600

Map ID Direction Distance Distance (ft.)Site

EDR ID Number

Database(s) EPA ID Number

URKE CLEANERS (Continued)	1004679990
Latitude:	402703.82
Longitude:	1045946.79
SIC Primary:	7216
NAICS Primary:	812320
Unique Emmission Unit ID:	002
Construction Permit Number:	96LR781-2
Emission Unit Description:	UNCLASSIFIED.CN
Full Pollutant Name:	TETRACHLOROETHYLENE (PERC)
Site-wide Estimated Emissions:	0.0000000
Site-wide Estimated Emissions U	
US AIRS MINOR:	4004070000
Envid:	1004679990
Region Code:	08
Programmatic ID:	AIR CO000000806900311
Facility Registry ID:	110001757947
D and B Number:	Not reported
Primary SIC Code:	7216
NAICS Code:	812320
Default Air Classification Code:	MIN
Facility Type of Ownership Code:	
Air CMS Category Code:	Not reported
HPV Status:	Not reported
US AIRS MINOR:	
Region Code:	08
Programmatic ID:	AIR CO000000806900311
Facility Registry ID:	110001757947
Air Operating Status Code:	OPR
Default Air Classification Code:	MIN
Air Program:	MACT Standards (40 CFR Part 63)
Activity Date:	2005-08-31 00:00:00
Activity Status Date:	Not reported
Activity Group:	Compliance Monitoring
Activity Type:	Inspection/Evaluation
Activity Status:	Not reported
Region Code:	08
Programmatic ID:	AIR CO000000806900311
Facility Registry ID:	110001757947
Air Operating Status Code:	OPR
Default Air Classification Code:	MIN
Air Program:	MACT Standards (40 CFR Part 63)
Activity Date:	2010-03-04 00:00:00
Activity Status Date:	Not reported
Activity Group:	Compliance Monitoring
Activity Type:	Inspection/Evaluation
Activity Status:	Not reported
Region Code:	08
Programmatic ID:	AIR CO000000806900311
Facility Registry ID:	110001757947
Air Operating Status Code:	OPR
Default Air Classification Code:	MIN
Air Program:	State Implementation Plan for National Primary and Secondary Ambient Air Quality Standa
Activity Date:	2005-08-31 00:00:00

MAP FINDINGS Map ID Direction EDR ID Number Distance Distance (ft.)Site Database(s) **EPA ID Number BURKE CLEANERS (Continued)** 1004679990 Activity Group: **Compliance Monitoring** Inspection/Evaluation Activity Type: Activity Status: Not reported Region Code: 08 AIR CO000000806900311 Programmatic ID: Facility Registry ID: 110001757947 Air Operating Status Code: OPR Default Air Classification Code: MIN Air Program: State Implementation Plan for National Primary and Secondary Ambient Air Quality Standards Activity Date: 2010-03-04 00:00:00 Activity Status Date: Not reported Activity Group: Compliance Monitoring Activity Type: Inspection/Evaluation Activity Status: Not reported ECHO: Envid: 1004679990 Registry ID: 110001757947 DFR URL: http://echo.epa.gov/detailed\_facility\_report?fid=110001757947 1015557684 9 **EDR Hist Auto 5717 BYRD DR** N/A LOVELAND, CO 80538 EDR Historical Auto Stations: **G & R AUTOMOTIVE INC** Name: Year: 2012 Address: 5717 BYRD DR 9 **COLLINS COLLISION PRODUCTS INC** 

#### 5726 BYRD DR LOVELAND, CO 80538

RCRA-CESQG 1000286218 US AIRS COD981549447

RCRA-CESQG:	
Date form received by ag	gency: 03/03/2014
Facility name:	COLLINS COLLISION PRODUCTS INC
Facility address:	5726 BYRD DR
	LOVELAND, CO 80538
EPA ID:	COD981549447
Mailing address:	BYRD DR
	LOVELAND, CO 80538
Contact:	JAMES H STULTS
Contact address:	BYRD DR
	LOVELAND, CO 80538
Contact country:	Not reported
Contact telephone:	(970) 663-1540
Contact email:	JSTULTS@COLLINSCOLLISION.COM
EPA Region:	08
Land type:	Private
Classification:	Conditionally Exempt Small Quantity Generator
Description:	Handler: generates 100 kg or less of hazardous waste per calendar month, and accumulates 1000 kg or less of hazardous waste at any time; or generates 1 kg or less of acutely hazardous waste per calendar
	month, and accumulates at any time: 1 kg or less of acutely hazardous

Map ID
Direction
Distance
Distance (ft.)Site

EDR ID Number

Database(s) EPA ID Number

waste; or 100 kg or less of any residue or contaminated soil, waste or other debris resulting from the cleanup of a spill, into or on any land or water, of acutely hazardous waste; or generates 100 kg or less of any residue or contaminated soil, waste or other debris resulting from the cleanup of a spill, into or on any land or water, of acutely hazardous waste during any calendar month, and accumulates at any time: 1 kg or less of acutely hazardous waste; or 100 kg or less of any residue or contaminated soil, waste or other debris resulting from the cleanup of a spill, into or on any land or water, of acutely hazardous waste COLLINS COLLISION PRODUCTS INC BYRD DR LOVELAND, CO 80538 Not reported (970) 663-1540 Private Operator 02/24/2014	
hazardous waste during any calendar month, and accumulates at any time: 1 kg or less of acutely hazardous waste; or 100 kg or less of any residue or contaminated soil, waste or other debris resulting from the cleanup of a spill, into or on any land or water, of acutely hazardous waste COLLINS COLLISION PRODUCTS INC BYRD DR LOVELAND, CO 80538 Not reported (970) 663-1540 Private Operator 02/24/2014	
the cleanup of a spill, into or on any land or water, of acutely hazardous waste COLLINS COLLISION PRODUCTS INC BYRD DR LOVELAND, CO 80538 Not reported (970) 663-1540 Private Operator 02/24/2014	
BYRD DR LOVELAND, CO 80538 Not reported (970) 663-1540 Private Operator 02/24/2014	
BYRD DR LOVELAND, CO 80538 Not reported (970) 663-1540 Private Operator 02/24/2014	
LOVELAND, CO 80538 Not reported (970) 663-1540 Private Operator 02/24/2014	
(970) 663-1540 Private Operator 02/24/2014	
Operator 02/24/2014	
02/24/2014	
Not reported	
GREG MOKLER	
5726 BYRD DRIVE LOVELAND, CO 80538	
Not reported	
(303) 663-1540	
Private	
Owner	
01/01/1800 Not reported	
BOB PETTY	
BYRD DR LOVELAND, CO 80538	
Not reported	
(970) 663-1540 Private	
Owner	
02/24/2014 Not reported	
COLLINS COLLISION PRODUCTS INC	
BYRD DR LOVELAND, CO 80538	
Not reported	
(970) 663-1540	
Not reported	
	5726 BYRD DRIVE LOVELAND, CO 80538 Not reported (303) 663-1540 Private Owner 01/01/1800 Not reported BOB PETTY BYRD DR LOVELAND, CO 80538 Not reported (970) 663-1540 Private Owner 02/24/2014 Not reported COLLINS COLLISION PRODUCTS INC BYRD DR LOVELAND, CO 80538 Not reported (970) 663-1540 Private (970) 663-1540 Private Operator 05/22/2003

	Ī		MAP FINDINGS			
Map ID Direction Distance	ч	1				EDR ID Number
Distance (ft	)Site				Database(s)	EPA ID Number
	COLLINS COLLISION PRODU	UCTS II	C (Continued)			1000286218
	Transporter of hazardous	s waste	No			
	Treater, storer or dispose		: No			
	Underground injection ac		No			
	On-site burner exemption	n:	No			
	Furnace exemption:		No			
	Used oil fuel burner:		No			
	Used oil processor:		No			
	User oil refiner:	hurner	No			
	Used oil fuel marketer to Used oil Specification ma		No No			
	Used oil transfer facility:	arketer.	No			
	Used oil transporter:		No			
			110			
	. Waste code:	C	002			
	. Waste name:	C	ORROSIVE WASTE			
	. Waste code:		005			
	. Waste name:	B	ARIUM			
		-				
	. Waste code:					
	. Waste name:	C	ADMIUM			
	. Waste code:	Г	007			
	. Waste name:		HROMIUM			
	. Waste code:	D	008			
	. Waste name:	L	AD			
	. Waste code:					
	. Waste name:		ASTEWATER TREATMENT SLU			,
			ROM THE FOLLOWING PROCES			
			) TIN PLATING ON CARBON STI N CARBON STEEL; (4) ALUMINU			
			TEEL; (5) CLEANING/STRIPPING			
			ATING ON CARBON STEEL; AN			
			LUMINUM.	(-)		
	Historical Generators:					
	Date form received by ag	aencv:0	6/03/2014			
	Site name:		OLLINS COLLISION PRODUCTS	INC		
	Classification:	C	onditionally Exempt Small Quantit	y Generator		
	. Waste code:		002			
	. Waste name:	C	ORROSIVE WASTE			
	. Waste code:	r	005			
	. Waste name:		ARIUM			
	. Waste name.	L				
	. Waste code:	D	006			
	. Waste name:		ADMIUM			
	. Waste code:		007			
	. Waste name:	C	HROMIUM			
		_				
	. Waste code:		008			
	. Waste name:	L	AD			

Map ID		MAP FINDIN	GS		
Direction Distance					EDR ID Number
Distance (ft.)Sit	e			Database(s)	EPA ID Number
C	DLLINS COLLISION PROD	UCTS INC (Continued)			1000286218
	. Waste code:	F006			
	. Waste name:	WASTEWATER TREATM FROM THE FOLLOWING (2) TIN PLATING ON CAF ON CARBON STEEL; (4) STEEL; (5) CLEANING/ST PLATING ON CARBON S ALUMINUM.	PROCESSES: (1) SULF RBON STEEL; (3) ZINC I ALUMINUM OR ZINC-A FRIPPING ASSOCIATED	FURIC ACID ANODIZIN PLATING (SEGREGAT LUMINUM PLATING O D WITH TIN, ZINC, ANI	IG OF ALUMINUM; ED BASIS) N CARBON D ALUMINUM
	Date form received by a	gency: 08/16/2010			
	Site name: Classification:	COLLINS COLLISION PR Small Quantity Generator	ODUCTS INC		
	. Waste code:	D001			
	. Waste name:	IGNITABLE WASTE			
	. Waste code:	D002			
	. Waste name:	CORROSIVE WASTE			
	. Waste code:	D003			
	. Waste name:	REACTIVE WASTE			
	. Waste code:	D005			
	. Waste name:	BARIUM			
	. Waste code:	D006			
	. Waste name:	CADMIUM			
	. Waste code:	D007			
	. Waste name:	CHROMIUM			
	. Waste code:	D008			
	. Waste name:	LEAD			
	. Waste code:	D035			
	. Waste name:	METHYL ETHYL KETONE	-		
	. Waste code: . Waste name:	F006 WASTEWATER TREATM FROM THE FOLLOWING (2) TIN PLATING ON CAF ON CARBON STEEL; (4) STEEL; (5) CLEANING/ST PLATING ON CARBON S ALUMINUM.	PROCESSES: (1) SULF RBON STEEL; (3) ZINC I ALUMINUM OR ZINC-A FRIPPING ASSOCIATED	FURIC ACID ANODIZIN PLATING (SEGREGAT LUMINUM PLATING O D WITH TIN, ZINC, ANI	IG OF ALUMINUM; ED BASIS) N CARBON D ALUMINUM
	Date form received by a	gency: 02/28/2006			
	Site name: Classification:	COLLINS COLLISION PR Small Quantity Generator	ODUCTS INC		
	. Waste code:				
	. Waste name:	IGNITABLE WASTE			
	. Waste code:	D002			
	. Waste name:	CORROSIVE WASTE			
	. Waste code:	D003			

Map ID Direction Distance Distance (ft.)Site MAP FINDINGS

EDR ID Number

Database(s) EPA ID Number

\_\_\_\_\_

LLINS COLLISION PRO	
. Waste name:	REACTIVE WASTE
. Waste code:	D005
. Waste name:	BARIUM
. Waste code:	D006
. Waste name:	CADMIUM
. Waste code:	
. Waste name:	CHROMIUM
. Waste code:	D008
. Waste name:	LEAD
. Waste code:	D035
. Waste name:	METHYL ETHYL KETONE
. Waste code:	
. Waste name:	WASTEWATER TREATMENT SLUDGES FROM ELECTROPLATING OPERATIONS, ELECTROPLATIONS, ELECTROPLATING OPERATIONS, ELECTROPLATING OPERATION
	FROM THE FOLLOWING PROCESSES: (1) SULFURIC ACID ANODIZING OF ALUMIN (2) TIN PLATING ON CARBON STEEL; (3) ZINC PLATING (SEGREGATED BASIS)
	ON CARBON STEEL; (4) ALUMINUM OR ZINC-ALUMINUM PLATING ON CARBON
	STEEL; (5) CLEANING/STRIPPING ASSOCIATED WITH TIN, ZINC, AND ALUMINUM
	PLATING ON CARBON STEEL; AND (6) CHEMICAL ETCHING AND MILLING OF
Date form received by	agency: 02/27/2006
Site name:	agency: 02/27/2006 COLLINS COLLISION PRODUCTS INC
	agency: 02/27/2006
Site name:	agency: 02/27/2006 COLLINS COLLISION PRODUCTS INC
Site name: Classification:	agency: 02/27/2006 COLLINS COLLISION PRODUCTS INC Small Quantity Generator
Site name: Classification: . Waste code:	agency: 02/27/2006 COLLINS COLLISION PRODUCTS INC Small Quantity Generator D001
Site name: Classification: . Waste code: . Waste name:	agency: 02/27/2006 COLLINS COLLISION PRODUCTS INC Small Quantity Generator D001 IGNITABLE WASTE
Site name: Classification: . Waste code: . Waste name: . Waste code: . Waste name:	agency: 02/27/2006 COLLINS COLLISION PRODUCTS INC Small Quantity Generator D001 IGNITABLE WASTE D002 CORROSIVE WASTE
Site name: Classification: . Waste code: . Waste name: . Waste code: . Waste name: . Waste code:	agency: 02/27/2006 COLLINS COLLISION PRODUCTS INC Small Quantity Generator D001 IGNITABLE WASTE D002 CORROSIVE WASTE D003
Site name: Classification: . Waste code: . Waste name: . Waste code: . Waste name:	agency: 02/27/2006 COLLINS COLLISION PRODUCTS INC Small Quantity Generator D001 IGNITABLE WASTE D002 CORROSIVE WASTE
Site name: Classification: . Waste code: . Waste name: . Waste code: . Waste name: . Waste code:	agency: 02/27/2006 COLLINS COLLISION PRODUCTS INC Small Quantity Generator D001 IGNITABLE WASTE D002 CORROSIVE WASTE D003
Site name: Classification: . Waste code: . Waste name: . Waste code: . Waste name: . Waste code: . Waste name:	agency: 02/27/2006 COLLINS COLLISION PRODUCTS INC Small Quantity Generator D001 IGNITABLE WASTE D002 CORROSIVE WASTE D003 REACTIVE WASTE
Site name: Classification: . Waste code: . Waste name: . Waste code: . Waste name: . Waste code: . Waste name: . Waste code: . Waste name:	<ul> <li>agency: 02/27/2006 COLLINS COLLISION PRODUCTS INC Small Quantity Generator</li> <li>D001 IGNITABLE WASTE</li> <li>D002 CORROSIVE WASTE</li> <li>D003 REACTIVE WASTE</li> <li>D005 BARIUM</li> </ul>
Site name: Classification: . Waste code: . Waste name: . Waste code: . Waste name: . Waste code: . Waste name: . Waste code:	agency: 02/27/2006 COLLINS COLLISION PRODUCTS INC Small Quantity Generator D001 IGNITABLE WASTE D002 CORROSIVE WASTE D003 REACTIVE WASTE D005
Site name: Classification: . Waste code: . Waste name: . Waste code: . Waste name: . Waste code: . Waste code: . Waste code: . Waste name: . Waste code: . Waste name: . Waste code: . Waste name:	<ul> <li>agency: 02/27/2006 COLLINS COLLISION PRODUCTS INC Small Quantity Generator</li> <li>D001 IGNITABLE WASTE</li> <li>D002 CORROSIVE WASTE</li> <li>D003 REACTIVE WASTE</li> <li>D005 BARIUM</li> <li>D006 CADMIUM</li> </ul>
Site name: Classification: . Waste code: . Waste name: . Waste code: . Waste name: . Waste code: . Waste code:	<ul> <li>agency: 02/27/2006 COLLINS COLLISION PRODUCTS INC Small Quantity Generator</li> <li>D001 IGNITABLE WASTE</li> <li>D002 CORROSIVE WASTE</li> <li>D003 REACTIVE WASTE</li> <li>D005 BARIUM</li> <li>D006 CADMIUM</li> <li>D007</li> </ul>
Site name: Classification: . Waste code: . Waste name: . Waste code: . Waste name: . Waste code: . Waste code: . Waste code: . Waste name: . Waste code: . Waste name: . Waste code: . Waste name:	<ul> <li>agency: 02/27/2006 COLLINS COLLISION PRODUCTS INC Small Quantity Generator</li> <li>D001 IGNITABLE WASTE</li> <li>D002 CORROSIVE WASTE</li> <li>D003 REACTIVE WASTE</li> <li>D005 BARIUM</li> <li>D006 CADMIUM</li> </ul>
Site name: Classification: . Waste code: . Waste name: . Waste code: . Waste name: . Waste code: . Waste code:	<ul> <li>agency: 02/27/2006 COLLINS COLLISION PRODUCTS INC Small Quantity Generator</li> <li>D001 IGNITABLE WASTE</li> <li>D002 CORROSIVE WASTE</li> <li>D003 REACTIVE WASTE</li> <li>D005 BARIUM</li> <li>D006 CADMIUM</li> <li>D007</li> </ul>
Site name: Classification: . Waste code: . Waste name: . Waste code: . Waste name:	<ul> <li>agency: 02/27/2006 COLLINS COLLISION PRODUCTS INC Small Quantity Generator</li> <li>D001 IGNITABLE WASTE</li> <li>D002 CORROSIVE WASTE</li> <li>D003 REACTIVE WASTE</li> <li>D005 BARIUM</li> <li>D006 CADMIUM</li> <li>D007 CHROMIUM</li> </ul>
Site name: Classification: Waste code: Waste name: Waste code: Waste name:	<ul> <li>agency: 02/27/2006 COLLINS COLLISION PRODUCTS INC Small Quantity Generator</li> <li>D001 IGNITABLE WASTE</li> <li>D002 CORROSIVE WASTE</li> <li>D003 REACTIVE WASTE</li> <li>D005 BARIUM</li> <li>D006 CADMIUM</li> <li>D007 CHROMIUM</li> <li>D008 LEAD</li> </ul>
Site name: Classification: Waste code: Waste name: Waste name: Waste name: Waste name: Waste code: Waste code:	A agency: 02/27/2006 COLLINS COLLISION PRODUCTS INC Small Quantity Generator D001 IGNITABLE WASTE D002 CORROSIVE WASTE D003 REACTIVE WASTE D005 BARIUM D006 CADMIUM D007 CHROMIUM D008 LEAD D038
Site name: Classification: Waste code: Waste name: Waste code: Waste name:	<ul> <li>agency: 02/27/2006 COLLINS COLLISION PRODUCTS INC Small Quantity Generator</li> <li>D001 IGNITABLE WASTE</li> <li>D002 CORROSIVE WASTE</li> <li>D003 REACTIVE WASTE</li> <li>D005 BARIUM</li> <li>D006 CADMIUM</li> <li>D007 CHROMIUM</li> <li>D008 LEAD</li> </ul>
Site name: Classification: Waste code: Waste name: Waste name: Waste name: Waste code: Waste code: Waste code: Waste code:	A agency: 02/27/2006 COLLINS COLLISION PRODUCTS INC Small Quantity Generator D001 IGNITABLE WASTE D002 CORROSIVE WASTE D003 REACTIVE WASTE D005 BARIUM D006 CADMIUM D007 CHROMIUM D008 LEAD D038

Direction EDR ID Num Distance	Map ID	MAP FINDINGS		
				EDR ID Number
Distance (ft.)Site Database(s) EPA ID Num	Distance			
	Distance (ft.)Site		Database(s)	EPA ID Number

## COLLINS COLLISION PRODUCTS INC (Continued)

(2) TIN PLATING ON CARBON STEEL; (3) ZINC PLATING (SEGREGATED BASIS) ON CARBON STEEL; (4) ALUMINUM OR ZINC-ALUMINUM PLATING ON CARBON STEEL; (5) CLEANING/STRIPPING ASSOCIATED WITH TIN, ZINC, AND ALUMINUM PLATING ON CARBON STEEL; AND (6) CHEMICAL ETCHING AND MILLING OF ALUMINUM.

	ALOMINOM.
Date form received by agenc	y: 01/10/2006
Site name:	COLLINS COLLISION PRODUCTS INC
Classification:	Small Quantity Generator
. Waste code:	D001
. Waste name:	IGNITABLE WASTE
. Waste code:	D002
. Waste name:	CORROSIVE WASTE
. Waste code:	D003
. Waste name:	REACTIVE WASTE
. Waste code:	D005
. Waste name:	BARIUM
. Waste code:	D035
. Waste name:	METHYL ETHYL KETONE
. Waste code: . Waste name:	F006 WASTEWATER TREATMENT SLUDGES FROM ELECTROPLATING OPERATIONS, EXCEPT FROM THE FOLLOWING PROCESSES: (1) SULFURIC ACID ANODIZING OF ALUMINUM; (2) TIN PLATING ON CARBON STEEL; (3) ZINC PLATING (SEGREGATED BASIS) ON CARBON STEEL; (4) ALUMINUM OR ZINC-ALUMINUM PLATING ON CARBON STEEL; (5) CLEANING/STRIPPING ASSOCIATED WITH TIN, ZINC, AND ALUMINUM PLATING ON CARBON STEEL; AND (6) CHEMICAL ETCHING AND MILLING OF ALUMINUM.
Date form received by agenc	y: 08/03/2005
Site name:	COLLINS COLLISON PRODUCTS INC
Classification:	Large Quantity Generator
. Waste code:	D001
. Waste name:	IGNITABLE WASTE
. Waste code:	D002
. Waste name:	CORROSIVE WASTE
. Waste code:	D003
. Waste name:	REACTIVE WASTE
. Waste code:	D005
. Waste name:	BARIUM
. Waste code:	D035
. Waste name:	METHYL ETHYL KETONE
. Waste code: . Waste name:	F006 WASTEWATER TREATMENT SLUDGES FROM ELECTROPLATING OPERATIONS, EXCEPT FROM THE FOLLOWING PROCESSES: (1) SULFURIC ACID ANODIZING OF ALUMINUM; (2) TIN PLATING ON CARBON STEEL; (3) ZINC PLATING (SEGREGATED BASIS)

	MAP FINDINGS		
Map ID Direction	۲		EDR ID Number
Distance Distance (ft.)Site		Database(s)	EPA ID Number
COLLINS COLLISIO	N PRODUCTS INC (Continued)		1000286218
	ON CARBON STEEL; (4) ALUMINUM OR	ZINC-ALUMINUM PLATING C	ON CARBON

ALUMINUM.

#### Date form received by agency: 04/02/2004 COLLINS COLLISON PRODUCTS INC Site name: Classification: Small Quantity Generator Waste code: D001 **IGNITABLE WASTE** . Waste name: Waste code: D002 Waste name: CORROSIVE WASTE Waste code: D003 REACTIVE WASTE Waste name: Waste code: D005 BARIUM Waste name: Waste code: D035 Waste name: METHYL ETHYL KETONE Waste code: F006 WASTEWATER TREATMENT SLUDGES FROM ELECTROPLATING OPERATIONS, EXCEPT Waste name: FROM THE FOLLOWING PROCESSES: (1) SULFURIC ACID ANODIZING OF ALUMINUM; (2) TIN PLATING ON CARBON STEEL; (3) ZINC PLATING (SEGREGATED BASIS) ON CARBON STEEL; (4) ALUMINUM OR ZINC-ALUMINUM PLATING ON CARBON STEEL; (5) CLEANING/STRIPPING ASSOCIATED WITH TIN, ZINC, AND ALUMINUM PLATING ON CARBON STEEL; AND (6) CHEMICAL ETCHING AND MILLING OF

STEEL; (5) CLEANING/STRIPPING ASSOCIATED WITH TIN, ZINC, AND ALUMINUM PLATING ON CARBON STEEL; AND (6) CHEMICAL ETCHING AND MILLING OF

	ALUMINUM.
Date form received by agency Site name:	03/31/2004 COLLINS COLLISION PRODUCTS INC
Classification:	Small Quantity Generator
. Waste code: . Waste name:	D005 BARIUM
. Waste code:	D035
. Waste name:	METHYL ETHYL KETONE
. Waste code: . Waste name:	F006 WASTEWATER TREATMENT SLUDGES FROM ELECTROPLATING OPERATIONS, EXCEPT FROM THE FOLLOWING PROCESSES: (1) SULFURIC ACID ANODIZING OF ALUMINUM; (2) TIN PLATING ON CARBON STEEL; (3) ZINC PLATING (SEGREGATED BASIS) ON CARBON STEEL; (4) ALUMINUM OR ZINC-ALUMINUM PLATING ON CARBON STEEL; (5) CLEANING/STRIPPING ASSOCIATED WITH TIN, ZINC, AND ALUMINUM PLATING ON CARBON STEEL; AND (6) CHEMICAL ETCHING AND MILLING OF ALUMINUM.
Date form received by agency	05/22/2003
Site name:	COLLINS COLLISON PRODUCTS INC
Classification	Small Quantity Concreter

One name.	OOLLING OOLLIGON I N
Classification:	Small Quantity Generator

. Waste code: D001

.

.

.

Map ID Direction Distance Distance (ft.)Site MAP FINDINGS

EDR ID Number

Database(s) EPA ID Number

COLLINS COLLISION PRODUC	CTS INC (Continued)	1000286218
. Waste name:	IGNITABLE WASTE	
. Waste code: . Waste name:	D002 CORROSIVE WASTE	
. Waste code: . Waste name:	D006 CADMIUM	
. Waste code: . Waste name:	D007 CHROMIUM	
. Waste code: . Waste name:	D008 LEAD	
. Waste code: . Waste name:	D018 BENZENE	
. Waste code: . Waste name:	D035 METHYL ETHYL KETONE	
. Waste code: . Waste name:	F003 THE FOLLOWING SPENT NONHALOGENATED SOLVENTS: XYLENI ACETATE, ETHYL BENZENE, ETHYL ETHER, METHYL ISOBUTYL K ALCOHOL, CYCLOHEXANONE, AND METHANOL; ALL SPENT SOLV MIXTURES/BLENDS CONTAINING, BEFORE USE, ONLY THE ABOV NONHALOGENATED SOLVENTS; AND ALL SPENT SOLVENT MIXTU CONTAINING, BEFORE USE, ONE OR MORE OF THE ABOVE NONH SOLVENTS, AND A TOTAL OF TEN PERCENT OR MORE (BY VOLUI MORE OF THOSE SOLVENTS LISTED IN F001, F002, F004, AND F00 BOTTOMS FROM THE RECOVERY OF THESE SPENT SOLVENTS A MIXTURES.	ETONE, N-BUTYL /ENT /E SPENT URES/BLENDS HALOGENATED ME) OF ONE OR 05; AND STILL
. Waste code: . Waste name:	F006 WASTEWATER TREATMENT SLUDGES FROM ELECTROPLATING ( FROM THE FOLLOWING PROCESSES: (1) SULFURIC ACID ANODIZ (2) TIN PLATING ON CARBON STEEL; (3) ZINC PLATING (SEGREGA ON CARBON STEEL; (4) ALUMINUM OR ZINC-ALUMINUM PLATING STEEL; (5) CLEANING/STRIPPING ASSOCIATED WITH TIN, ZINC, A PLATING ON CARBON STEEL; AND (6) CHEMICAL ETCHING AND N ALUMINUM.	ZING OF ALUMINUM; ATED BASIS) ON CARBON ND ALUMINUM
Date form received by ager Site name: Classification:	ncy: 02/14/2002 COLLINS COLLISON PRODUCTS, INC. Large Quantity Generator	
. Waste code: . Waste name:	D002 CORROSIVE WASTE	
. Waste code: . Waste name:	D006 CADMIUM	
. Waste code: . Waste name:	D007 CHROMIUM	
. Waste code:		

. Waste name: LEAD

Man ID		MAP FINDINGS	
Map ID Direction Distance			EDR ID Number
Distance (ft.)	Site	Databa	se(s) EPA ID Number
	COLLINS COLLISION PRO	DUCTS INC (Continued)	1000286218
	. Waste code:	F006	
	. Waste name:	WASTEWATER TREATMENT SLUDGES FROM ELECTROPLATI FROM THE FOLLOWING PROCESSES: (1) SULFURIC ACID ANG (2) TIN PLATING ON CARBON STEEL; (3) ZINC PLATING (SEGF ON CARBON STEEL; (4) ALUMINUM OR ZINC-ALUMINUM PLAT STEEL; (5) CLEANING/STRIPPING ASSOCIATED WITH TIN, ZIN PLATING ON CARBON STEEL; AND (6) CHEMICAL ETCHING AN ALUMINUM.	ODIZING OF ALUMINUM; REGATED BASIS) TING ON CARBON IC, AND ALUMINUM
	Date form received by	agency: 01/26/2000	
	Site name: Classification:	COLLINS COLLISON PRODUCTS, INC. Large Quantity Generator	
	Date form received by	agency: 01/21/1998	
	Site name: Classification:	COLLINS COLLISON PRODUCTS Large Quantity Generator	
	Date form received by	agency: 02/01/1995	
	Site name: Classification:	COLLINS COLLISON PRODUCTS, INC. Large Quantity Generator	
	. Waste code:	D001	
	. Waste name:	IGNITABLE WASTE	
	. Waste code: . Waste name:	D002 CORROSIVE WASTE	
	. Waste code: . Waste name:	D006 CADMIUM	
	. Waste code:	D007	
	. Waste name:	CHROMIUM	
	. Waste code:	D008	
	. Waste name:	LEAD	
	. Waste code: . Waste name:	D018 BENZENE	
	. Waste code:	D035	
	. Waste name:	METHYL ETHYL KETONE	
	. Waste code:	D039	
	. Waste name:	TETRACHLOROETHYLENE	
	. Waste code:	D040	
	. Waste name:	TRICHLORETHYLENE	
	. Waste code: . Waste name:	F003 THE FOLLOWING SPENT NONHALOGENATED SOLVENTS: XYI ACETATE, ETHYL BENZENE, ETHYL ETHER, METHYL ISOBUT ALCOHOL, CYCLOHEXANONE, AND METHANOL; ALL SPENT S MIXTURES/BLENDS CONTAINING, BEFORE USE, ONLY THE A NONHALOGENATED SOLVENTS; AND ALL SPENT SOLVENT M CONTAINING, BEFORE USE, ONE OR MORE OF THE ABOVE N SOLVENTS, AND A TOTAL OF TEN PERCENT OR MORE (BY VO MORE OF THOSE SOLVENTS LISTED IN F001, F002, F004, AND	YL KETONE, N-BÜTYL SOLVENT BOVE SPENT 1IXTURES/BLENDS IONHALOGENATED OLUME) OF ONE OR

Map ID		MAP FINDINGS	
Direction Distance			EDR ID Number
Distance (ft	.)Site	Database(s)	EPA ID Number
	COLLINS COLLISION PRODUCT	S INC (Continued)	1000286218
		BOTTOMS FROM THE RECOVERY OF THESE SPENT SOLVENTS AN MIXTURES.	ID SPENT SOLVENT
	. Waste code: . Waste name:	F005 THE FOLLOWING SPENT NONHALOGENATED SOLVENTS: TOLUEN KETONE, CARBON DISULFIDE, ISOBUTANOL, PYRIDINE, BENZENE, 2-ETHOXYETHANOL, AND 2-NITROPROPANE; ALL SPENT SOLVENT CONTAINING, BEFORE USE, A TOTAL OF TEN PERCENT OR MORE ONE OR MORE OF THE ABOVE NONHALOGENATED SOLVENTS OR LISTED IN F001, F002, OR F004; AND STILL BOTTOMS FROM THE RI THESE SPENT SOLVENTS AND SPENT SOLVENT MIXTURES.	MIXTURES/BLENDS (BY VOLUME) OF THOSE SOLVENTS
	. Waste code: . Waste name:	F006 WASTEWATER TREATMENT SLUDGES FROM ELECTROPLATING O FROM THE FOLLOWING PROCESSES: (1) SULFURIC ACID ANODIZII (2) TIN PLATING ON CARBON STEEL; (3) ZINC PLATING (SEGREGAT ON CARBON STEEL; (4) ALUMINUM OR ZINC-ALUMINUM PLATING O STEEL; (5) CLEANING/STRIPPING ASSOCIATED WITH TIN, ZINC, AN PLATING ON CARBON STEEL; AND (6) CHEMICAL ETCHING AND MI ALUMINUM.	NG OF ALUMINUM; FED BASIS) DN CARBON D ALUMINUM
	Facility Has Received Notices of Regulation violated:	f Violations: SR - 262.34.a.4	
	Area of violation:	Generators - Pre-transport	
	Date violation determined:	11/08/2005	
	Date achieved compliance:	12/15/2005	
	Violation lead agency: Enforcement action:	State V3 Conversion Compliance Advisory	
	Enforcement action date:	11/08/2005	
	Enf. disposition status: Enf. disp. status date:	Not reported Not reported	
	Enforcement lead agency:	•	
	Proposed penalty amount:	Not reported	
	Final penalty amount: Paid penalty amount:	Not reported Not reported	
	Regulation violated:	SR - 262.11	
	Area of violation: Date violation determined:	Generators - General 11/08/2005	
	Date achieved compliance:	12/15/2005	
	Violation lead agency:	State	
	Enforcement action: Enforcement action date:	V3 Conversion Compliance Advisory 11/08/2005	
	Enf. disposition status:	Not reported	
	Enf. disp. status date:	Not reported	
	Enforcement lead agency: Proposed penalty amount:		
	Final penalty amount:	Not reported	
	Paid penalty amount:	Not reported	
	Regulation violated:	SR - 262.34.A.4	
	Area of violation: Date violation determined:	Generators - Pre-transport 01/18/2001	
	Date achieved compliance:	02/05/2001	
	Violation lead agency:	State	
	Enforcement action: Enforcement action date:	V3 Conversion Compliance Advisory 01/18/2001	

EDR ID Number

Database(s) EPA ID Number

\_\_\_\_\_

## COLLINS COLLISION PRODUCTS INC (Continued)

Enf. disposition status:	Not reported
Enf. disp. status date:	Not reported
Enforcement lead agency:	State
Proposed penalty amount:	Not reported
Final penalty amount:	Not reported
Paid penalty amount:	Not reported
Regulation violated: Area of violation: Date violation determined: Date achieved compliance: Violation lead agency: Enforcement action: Enforcement action date: Enf. disposition status: Enf. disp. status date: Enforcement lead agency: Proposed penalty amount: Final penalty amount: Paid penalty amount:	SR - 262.34, 265.31, 100.10 Generators - General 02/02/1999 02/02/1999 State FINAL 3008(A) COMPLIANCE ORDER 02/02/1999 Not reported Not reported State Not reported Not reported Not reported Not reported Not reported Not reported
Regulation violated: Area of violation: Date violation determined: Date achieved compliance: Violation lead agency: Enforcement action: Enforcement action date: Enf. disposition status: Enf. disp. status date: Enforcement lead agency: Proposed penalty amount: Final penalty amount: Paid penalty amount:	SR - 262.34(d)(4) 265.171 265.173(a Generators - General 10/24/1994 02/02/1999 State INITIAL 3008(A) COMPLIANCE 11/01/1994 Not reported Not reported State Not reported Not reported Not reported Not reported Not reported Not reported
Evaluation Action Summary: Evaluation date: Evaluation: Area of violation: Date achieved compliance: Evaluation lead agency:	07/12/2013 FACILITY SELF DISCLOSURE Not reported Not reported State
Evaluation date:	06/25/2012
Evaluation:	FACILITY SELF DISCLOSURE
Area of violation:	Not reported
Date achieved compliance:	Not reported
Evaluation lead agency:	State
Evaluation date:	06/28/2011
Evaluation:	FACILITY SELF DISCLOSURE
Area of violation:	Not reported
Date achieved compliance:	Not reported
Evaluation lead agency:	State
Evaluation date:	06/24/2010
Evaluation:	FACILITY SELF DISCLOSURE
Area of violation:	Not reported

EDR ID Number

Database(s) EPA ID Number

1000286218

## COLLINS COLLISION PRODUCTS INC (Continued)

	(••••••••••••••••••••••••••••••••••••••
Date achieved compliance:	Not reported
Evaluation lead agency:	State
Evaluation date:	07/20/2009
Evaluation:	FACILITY SELF DISCLOSURE
Area of violation:	Not reported
Date achieved compliance:	Not reported
Evaluation lead agency:	State
Evaluation date:	08/07/2008
Evaluation:	FACILITY SELF DISCLOSURE
Area of violation:	Not reported
Date achieved compliance:	Not reported
Evaluation lead agency:	State
Evaluation date:	04/22/2008
Evaluation:	FOCUSED COMPLIANCE INSPECTION
Area of violation:	Not reported
Date achieved compliance:	Not reported
Evaluation lead agency:	State
Evaluation date:	11/08/2005
Evaluation:	COMPLIANCE EVALUATION INSPECTION ON-SITE
Area of violation:	Generators - General
Date achieved compliance:	12/15/2005
Evaluation lead agency:	State
Evaluation date:	11/08/2005
Evaluation:	COMPLIANCE EVALUATION INSPECTION ON-SITE
Area of violation:	Generators - Pre-transport
Date achieved compliance:	12/15/2005
Evaluation lead agency:	State
Evaluation date:	09/14/2004
Evaluation:	NON-FINANCIAL RECORD REVIEW
Area of violation:	Not reported
Date achieved compliance:	Not reported
Evaluation lead agency:	State
Evaluation date:	09/17/2002
Evaluation:	COMPLIANCE EVALUATION INSPECTION ON-SITE
Area of violation:	Not reported
Date achieved compliance:	Not reported
Evaluation lead agency:	State
Evaluation date:	02/05/2001
Evaluation:	NON-FINANCIAL RECORD REVIEW
Area of violation:	Not reported
Date achieved compliance:	Not reported
Evaluation lead agency:	State
Evaluation date:	01/18/2001
Evaluation:	COMPLIANCE EVALUATION INSPECTION ON-SITE
Area of violation:	Generators - Pre-transport
Date achieved compliance:	02/05/2001
Evaluation lead agency:	State

Map ID Direction Distance Distance (ft.)Site

EDR ID Number

1000286218

Database(s) EPA ID Number

#### COLLINS COLLISION PRODUCTS INC (Continued)

Evaluation date: 06/14/1993 COMPLIANCE EVALUATION INSPECTION ON-SITE Evaluation: Area of violation: Generators - General Date achieved compliance: 02/02/1999 Evaluation lead agency: State US AIRS MINOR: Envid: 1000286218 Region Code: 08 Programmatic ID: AIR CO000000806900048 Facility Registry ID: 110000786445 D and B Number: Not reported Primary SIC Code: 5093 NAICS Code: 423930 Default Air Classification Code: MIN Facility Type of Ownership Code: NON Air CMS Category Code: Not reported HPV Status: Not reported US AIRS MINOR: 80 Region Code: Programmatic ID: AIR CO000000806900048 Facility Registry ID: 110000786445 Air Operating Status Code: OPR Default Air Classification Code: MIN Air Program: MACT Standards (40 CFR Part 63) Activity Date: 2000-08-30 00:00:00 Activity Status Date: Not reported Activity Group: **Compliance Monitoring** Activity Type: Inspection/Evaluation Activity Status: Not reported Region Code: 08 Programmatic ID: AIR CO000000806900048 Facility Registry ID: 110000786445 Air Operating Status Code: OPR Default Air Classification Code: MIN Air Program: MACT Standards (40 CFR Part 63) Activity Date: 2001-06-28 00:00:00 Activity Status Date: Not reported Activity Group: **Compliance Monitoring** Activity Type: Inspection/Evaluation Activity Status: Not reported Region Code: 08 Programmatic ID: AIR CO000000806900048 Facility Registry ID: 110000786445 Air Operating Status Code: OPR Default Air Classification Code: MIN Air Program: MACT Standards (40 CFR Part 63) Activity Date: 2002-06-21 00:00:00 Activity Status Date: Not reported Activity Group: **Compliance Monitoring** Activity Type: Inspection/Evaluation Activity Status: Not reported Region Code: 08 Programmatic ID: AIR CO000000806900048

110000786445

Not reported

OPR

MIN

Map ID Direction Distance Distance (ft.)Site

EDR ID Number

Database(s) **EPA ID Number** 

1000286218

#### **COLLINS COLLISION PRODUCTS INC (Continued)**

Facility Registry ID:

Activity Status Date:

Air Program: Activity Date:

Activity Group:

Activity Group:

Activity Status:

Activity Type:

Air Operating Status Code: Default Air Classification Code: MACT Standards (40 CFR Part 63) 2003-07-29 00:00:00 **Compliance Monitoring** 

Activity Type: Inspection/Evaluation Activity Status: Not reported Region Code: 08 Programmatic ID: AIR CO000000806900048 Facility Registry ID: 110000786445 Air Operating Status Code: OPR Default Air Classification Code: MIN Air Program: MACT Standards (40 CFR Part 63) Activity Date: 2004-08-24 00:00:00 Activity Status Date: Not reported Activity Group: **Compliance Monitoring** Activity Type: Inspection/Evaluation Activity Status: Not reported Region Code: 08 Programmatic ID: AIR CO000000806900048 Facility Registry ID: 110000786445 Air Operating Status Code: OPR Default Air Classification Code: MIN Air Program: MACT Standards (40 CFR Part 63) Activity Date: 2005-09-01 00:00:00 Activity Status Date: Not reported Activity Group: **Compliance Monitoring** Activity Type: Inspection/Evaluation Activity Status: Not reported Region Code: 80 AIR CO000000806900048 Programmatic ID: Facility Registry ID: 110000786445 Air Operating Status Code: OPR Default Air Classification Code: MIN Air Program: MACT Standards (40 CFR Part 63) Activity Date: 2006-09-26 00:00:00 Activity Status Date: Not reported Activity Group: **Compliance Monitoring** Activity Type: Inspection/Evaluation Activity Status: Not reported Region Code: 80 AIR CO000000806900048 Programmatic ID: Facility Registry ID: 110000786445 Air Operating Status Code: OPR Default Air Classification Code: MIN Air Program: MACT Standards (40 CFR Part 63) Activity Date: 2007-03-20 00:00:00 Activity Status Date: Not reported

**Compliance Monitoring** 

Inspection/Evaluation

Not reported

p ID		MAP FINDINGS		
ection tance				EDR ID Number
tance (ft.)	Site		Database(s)	EPA ID Number
(	COLLINS COLLISION PRODUCTS II	NC (Continued)		1000286218
	Region Code:	08		
	Programmatic ID:	AIR CO000000806900048		
	Facility Registry ID:	110000786445		
	Air Operating Status Code:	OPR		
	Default Air Classification Code:	MIN		
	Air Program:	MACT Standards (40 CFR Part 63)		
	Activity Date: Activity Status Date:	2008-01-11 00:00:00 Not reported		
	Activity Group:	Compliance Monitoring		
	Activity Type:	Inspection/Evaluation		
	Activity Status:	Not reported		
	Region Code:	08		
	Programmatic ID:	AIR CO000000806900048		
	Facility Registry ID:	110000786445		
	Air Operating Status Code:	OPR		
	Default Air Classification Code:	MIN		
	Air Program: Activity Date:	MACT Standards (40 CFR Part 63) 2009-02-18 00:00:00		
	Activity Status Date:	Not reported		
	Activity Group:	Compliance Monitoring		
	Activity Type:	Inspection/Evaluation		
	Activity Status:	Not reported		
	Region Code:	08		
	Programmatic ID:	AIR CO000000806900048		
	Facility Registry ID:	110000786445 OPR		
	Air Operating Status Code: Default Air Classification Code:	MIN		
	Air Program:	State Implementation Plan for National Primary and	d Secondary Ambie	nt Air Quality Stand
	Activity Date:	1993-06-17 00:00:00		
	Activity Status Date:	Not reported		
	Activity Group:	Compliance Monitoring		
	Activity Type:	Inspection/Evaluation		
	Activity Status:	Not reported		
	Region Code:	08		
	Programmatic ID:	AIR CO000000806900048		
	Facility Registry ID: Air Operating Status Code:	110000786445 OPR		
	Default Air Classification Code:	MIN		
	Air Program:	State Implementation Plan for National Primary and	d Secondarv Ambie	nt Air Qualitv Stand
	Activity Date:	1995-10-25 00:00:00	,	,,
	Activity Status Date:	Not reported		
	Activity Group:	Compliance Monitoring		
	Activity Type:	Inspection/Evaluation		
	Activity Status:	Not reported		
	Region Code:	08		
	Programmatic ID:	AIR CO000000806900048		
	Facility Registry ID:	110000786445		
	Air Operating Status Code:	OPR		
	Default Air Classification Code:	MIN State Implementation Blan for National Brimany on	d Coopedam ( Arek '-	nt Air Quality Otard
	Air Program:	State Implementation Plan for National Primary and 1997-12-11 00:00:00	a Secondary Amble	nt Air Quality Stand
	Activity Date: Activity Status Date:	Not reported		
	AUTIVITY STATUS Date.	not reputted		

EDR ID Number

Database(s) EPA ID Number

1000286218

#### COLLINS COLLISION PRODUCTS INC (Continued)

Activity Type: Inspection/Evaluation Activity Status: Not reported Region Code: 08 AIR CO000000806900048 Programmatic ID: Facility Registry ID: 110000786445 OPR Air Operating Status Code: Default Air Classification Code: MIN Air Program: State Implementation Plan for National Primary and Secondary Ambient Air Quality Standards Activity Date: 1998-09-08 00:00:00 Activity Status Date: Not reported **Compliance Monitoring** Activity Group: Activity Type: Inspection/Evaluation Activity Status: Not reported Region Code: 08 AIR CO000000806900048 Programmatic ID: Facility Registry ID: 110000786445 Air Operating Status Code: OPR Default Air Classification Code: MIN Air Program: State Implementation Plan for National Primary and Secondary Ambient Air Quality Standards Activity Date: 1999-09-02 00:00:00 Activity Status Date: Not reported Activity Group: **Compliance Monitoring** Activity Type: Inspection/Evaluation Activity Status: Not reported Region Code: 08 AIR CO000000806900048 Programmatic ID: Facility Registry ID: 110000786445 Air Operating Status Code: OPR Default Air Classification Code: MIN Air Program: State Implementation Plan for National Primary and Secondary Ambient Air Quality Standards Activity Date: 2000-08-30 00:00:00 Activity Status Date: Not reported Activity Group: **Compliance Monitoring** Inspection/Evaluation Activity Type: Activity Status: Not reported Region Code: 08 Programmatic ID: AIR CO000000806900048 Facility Registry ID: 110000786445 Air Operating Status Code: OPR Default Air Classification Code: MIN Air Program: State Implementation Plan for National Primary and Secondary Ambient Air Quality Standards Activity Date: 2001-06-28 00:00:00 Activity Status Date: Not reported Activity Group: **Compliance Monitoring** Activity Type: Inspection/Evaluation Activity Status: Not reported Region Code: 08 AIR CO000000806900048 Programmatic ID: Facility Registry ID: 110000786445 Air Operating Status Code: OPR Default Air Classification Code: MIN Air Program: State Implementation Plan for National Primary and Secondary Ambient Air Quality Standards

Map ID Direction Distance Distance (ft.)Site

EDR ID Number

Database(s) EPA ID Number

COLLINS COLLISION PRODUCTS I	NC (Continued)	1000286218
Activity Date:	2002-06-21 00:00:00	
Activity Status Date:	Not reported	
Activity Group:	Compliance Monitoring	
Activity Type:	Inspection/Evaluation	
Activity Status:	Not reported	
Region Code:	08	
Programmatic ID:	AIR CO000000806900048	
Facility Registry ID:	110000786445	
Air Operating Status Code:	OPR	
Default Air Classification Code:	MIN	
Air Program:		nal Primary and Secondary Ambient Air Quality Standards
Activity Date:	2003-07-29 00:00:00	
Activity Status Date: Activity Group:	Not reported Compliance Monitoring	
Activity Type:	Inspection/Evaluation	
Activity Status:	Not reported	
Region Code:	08	
Programmatic ID:	AIR CO000000806900048	
Facility Registry ID:	110000786445	
Air Operating Status Code:	OPR	
Default Air Classification Code:	MIN	
Air Program:	State Implementation Plan for Nation	nal Primary and Secondary Ambient Air Quality Standards
Activity Date:	2004-08-24 00:00:00	
Activity Status Date:	Not reported	
Activity Group:	Compliance Monitoring	
Activity Type:	Inspection/Evaluation	
Activity Status:	Not reported	
Region Code:	08	
Programmatic ID:	AIR CO000000806900048	
Facility Registry ID:	110000786445	
Air Operating Status Code:	OPR	
Default Air Classification Code:	MIN State Incelor estation Dise for Nati	nel Drimen , and Casendam, Archient Air Ovelity, Chandenda
Air Program: Activity Date:	2005-09-01 00:00:00	nal Primary and Secondary Ambient Air Quality Standards
Activity Status Date:	Not reported	
Activity Group:	Compliance Monitoring	
Activity Type:	Inspection/Evaluation	
Activity Status:	Not reported	
Region Code:	08	
Programmatic ID:	AIR CO000000806900048	
Facility Registry ID:	110000786445	
Air Operating Status Code: Default Air Classification Code:		
Air Program:	MIN State Implementation Plan for Nation	nal Primary and Secondary Ambient Air Quality Standards
All Program. Activity Date:	2006-09-26 00:00:00	main minary and Secondary Amplent All Quality Standards
Activity Status Date:	Not reported	
Activity Group:	Compliance Monitoring	
Activity Type:	Inspection/Evaluation	
Activity Status:	Not reported	
Region Code:	08	
Programmatic ID:	AIR CO000000806900048	
Facility Registry ID:	110000786445	

D 4 iion			EDR ID Number
nce (ft.)Site		Database(s)	EPA ID Number
COLLINS COLLISION PRODUCT	S INC (Continued)		1000286218
Air Operating Status Code:	OPR		
Default Air Classification Cod	e: MIN		
Air Program:	State Implementation Plan for National Primary and Second	econdary Ambie	nt Air Quality Stan
Activity Date:	2007-03-20 00:00:00		
Activity Status Date:	Not reported		
Activity Group:	Compliance Monitoring		
Activity Type:	Inspection/Evaluation		
Activity Status:	Not reported		
Region Code:	08		
Programmatic ID:	AIR CO000000806900048		
Facility Registry ID:	110000786445		
Air Operating Status Code:	OPR		
Default Air Classification Cod	e: MIN		
Air Program:	State Implementation Plan for National Primary and Second	econdary Ambie	nt Air Quality Stand
Activity Date:	2008-01-11 00:00:00		
Activity Status Date:	Not reported		
Activity Group:	Compliance Monitoring		
Activity Type:	Inspection/Evaluation		
Activity Status:	Not reported		
Region Code:	08		
Programmatic ID:	AIR CO000000806900048		
Facility Registry ID:	110000786445		
Air Operating Status Code:	OPR		
Default Air Classification Cod			
Air Program:	State Implementation Plan for National Primary and S	econdary Ambie	nt Air Quality Stand
Activity Date:	2009-02-18 00:00:00		
Activity Status Date:	Not reported		
Activity Group:	Compliance Monitoring		
Activity Type:	Inspection/Evaluation		
Activity Status:	Not reported		
Region Code:	08		
Programmatic ID:	AIR CO000000806900048		
Facility Registry ID:	110000786445		
Air Operating Status Code:	OPR		
Default Air Classification Cod			
Air Program:	State Implementation Plan for National Primary and So	econdary Ambie	nt Air Quality Stand
Activity Date:	2014-10-15 00:00:00		
Activity Status Date:	Not reported		
Activity Group:	Compliance Monitoring		
Activity Type:	Inspection/Evaluation		
Activity Status:	Not reported		

5300 LINDBERGH DR LOVELAND, CO 80537

SEMS-ARCHIVE: Site ID: EPA ID: Federal Facility: NPL: Non NPL Status:

800062 COD005286679 Ν Not on the NPL NFRAP-Site does not qualify for the NPL based on existing information

RCRA-TSDF RCRA-SQG NY MANIFEST

EDR ID Number

Database(s) EPA ID Number

ACH COMPANY (Continue Following information	-	
I one wing intermation	was gathered from the prior CERCLIS update completed in 10/2013:	
Site ID:	0800062	
Federal Facility:	Not a Federal Facility	
NPL Status:	Not on the NPL	
Non NPL Status:	NFRAP-Site does not qualify for the NPL based on existing information	
CERCLIS-NFRAP Site Cor	ntact Details:	
Contact Sequence ID:	13118616.00000	
Person ID:	8270347.00000	
CERCLIS-NFRAP Assessr	nent History	
Action:	PRELIMINARY ASSESSMENT	
Date Started:		
	02/01/84	
Date Completed:		
Priority Level:	NFRAP-Site does not qualify for the NPL based on existing information	
Action: Date Started:	ARCHIVE SITE / /	
Date Completed:	02/01/84	
Priority Level:	Not reported	
Action:	DISCOVERY	
Date Started:		
Date Completed:	10/01/80	
Priority Level:	Not reported	
EPA ID:	COD005286679	
EPA Region:	08	
Area Name:	ENTIRE FACILITY	
-		
Area Name:	ENTIRE FACILITY	
Area Name: Actual Date:	ENTIRE FACILITY 19910501	
Area Name: Actual Date: Action:	ENTIRE FACILITY 19910501 CA100 - RFI Imposition	
Area Name: Actual Date: Action:	ENTIRE FACILITY 19910501 CA100 - RFI Imposition 32541 Pharmaceutical and Medicine Manufacturing	
Area Name: Actual Date: Action: NAICS Code(s):	ENTIRE FACILITY 19910501 CA100 - RFI Imposition 32541 Pharmaceutical and Medicine Manufacturing	
Area Name: Actual Date: Action: NAICS Code(s): Original schedule date: Schedule end date: EPA ID:	ENTIRE FACILITY 19910501 CA100 - RFI Imposition 32541 Pharmaceutical and Medicine Manufacturing Not reported Not reported COD005286679	
Area Name: Actual Date: Action: NAICS Code(s): Original schedule date: Schedule end date: EPA ID: EPA Region:	ENTIRE FACILITY 19910501 CA100 - RFI Imposition 32541 Pharmaceutical and Medicine Manufacturing Not reported Not reported COD005286679 08	
Area Name: Actual Date: Action: NAICS Code(s): Original schedule date: Schedule end date: EPA ID: EPA Region: Area Name:	ENTIRE FACILITY 19910501 CA100 - RFI Imposition 32541 Pharmaceutical and Medicine Manufacturing Not reported Not reported COD005286679 08 ENTIRE FACILITY	
Area Name: Actual Date: Action: NAICS Code(s): Original schedule date: Schedule end date: EPA ID: EPA Region: Area Name: Actual Date:	ENTIRE FACILITY 19910501 CA100 - RFI Imposition 32541 Pharmaceutical and Medicine Manufacturing Not reported Not reported COD005286679 08 ENTIRE FACILITY 20020809	
Area Name: Actual Date: Action: NAICS Code(s): Original schedule date: Schedule end date: EPA ID: EPA Region: Area Name: Actual Date: Action:	ENTIRE FACILITY 19910501 CA100 - RFI Imposition 32541 Pharmaceutical and Medicine Manufacturing Not reported Not reported COD005286679 08 ENTIRE FACILITY 20020809 CA999 - Corrective Action Process Terminated	
Area Name: Actual Date: Action: NAICS Code(s): Original schedule date: Schedule end date: EPA ID: EPA Region: Area Name: Actual Date:	ENTIRE FACILITY 19910501 CA100 - RFI Imposition 32541 Pharmaceutical and Medicine Manufacturing Not reported Not reported COD005286679 08 ENTIRE FACILITY 20020809 CA999 - Corrective Action Process Terminated 32541	
Area Name: Actual Date: Action: NAICS Code(s): Original schedule date: Schedule end date: EPA ID: EPA Region: Area Name: Actual Date: Actual Date: Action: NAICS Code(s):	ENTIRE FACILITY 19910501 CA100 - RFI Imposition 32541 Pharmaceutical and Medicine Manufacturing Not reported Not reported COD005286679 08 ENTIRE FACILITY 20020809 CA999 - Corrective Action Process Terminated 32541 Pharmaceutical and Medicine Manufacturing	
Area Name: Actual Date: Action: NAICS Code(s): Original schedule date: Schedule end date: EPA ID: EPA Region: Area Name: Actual Date: Action:	ENTIRE FACILITY 19910501 CA100 - RFI Imposition 32541 Pharmaceutical and Medicine Manufacturing Not reported Not reported COD005286679 08 ENTIRE FACILITY 20020809 CA999 - Corrective Action Process Terminated 32541 Pharmaceutical and Medicine Manufacturing	
Area Name: Actual Date: Action: NAICS Code(s): Original schedule date: Schedule end date: EPA ID: EPA Region: Area Name: Actual Date: Actual Date: Action: NAICS Code(s): Original schedule date: Schedule end date:	ENTIRE FACILITY 19910501 CA100 - RFI Imposition 32541 Pharmaceutical and Medicine Manufacturing Not reported Not reported COD005286679 08 ENTIRE FACILITY 20020809 CA999 - Corrective Action Process Terminated 32541 Pharmaceutical and Medicine Manufacturing Not reported	
Area Name: Actual Date: Action: NAICS Code(s): Original schedule date: Schedule end date: EPA ID: EPA Region: Area Name: Actual Date: Actual Date: Action: NAICS Code(s): Original schedule date: Schedule end date:	ENTIRE FACILITY 19910501 CA100 - RFI Imposition 32541 Pharmaceutical and Medicine Manufacturing Not reported Not reported COD005286679 08 ENTIRE FACILITY 20020809 CA999 - Corrective Action Process Terminated 32541 Pharmaceutical and Medicine Manufacturing Not reported Not reported Not reported Not reported Not reported	
Area Name: Actual Date: Action: NAICS Code(s): Original schedule date: Schedule end date: EPA ID: EPA Region: Area Name: Actual Date: Actual Date: Action: NAICS Code(s): Original schedule date: Schedule end date:	ENTIRE FACILITY 19910501 CA100 - RFI Imposition 32541 Pharmaceutical and Medicine Manufacturing Not reported Not reported COD005286679 08 ENTIRE FACILITY 20020809 CA999 - Corrective Action Process Terminated 32541 Pharmaceutical and Medicine Manufacturing Not reported Not reported Not reported	
Area Name: Actual Date: Action: NAICS Code(s): Original schedule date: Schedule end date: EPA ID: EPA Region: Area Name: Actual Date: Actual Date: Action: NAICS Code(s): Original schedule date: Schedule end date: EPA ID: EPA Region:	ENTIRE FACILITY 19910501 CA100 - RFI Imposition 32541 Pharmaceutical and Medicine Manufacturing Not reported Not reported COD005286679 08 ENTIRE FACILITY 20020809 CA999 - Corrective Action Process Terminated 32541 Pharmaceutical and Medicine Manufacturing Not reported Not reported Not reported Not reported Not reported	
Area Name: Actual Date: Action: NAICS Code(s): Original schedule date: Schedule end date: EPA ID: EPA Region: Area Name: Actual Date: Actual Date: Action: NAICS Code(s): Original schedule date: Schedule end date: EPA ID: EPA Region: Area Name:	ENTIRE FACILITY 19910501 CA100 - RFI Imposition 32541 Pharmaceutical and Medicine Manufacturing Not reported Not reported COD005286679 08 ENTIRE FACILITY 20020809 CA999 - Corrective Action Process Terminated 32541 Pharmaceutical and Medicine Manufacturing Not reported Not reported Not reported Not reported Not reported Not reported Not reported Not reported Not reported Not reported	
Area Name: Actual Date: Action: NAICS Code(s): Original schedule date: Schedule end date: EPA ID: EPA Region: Area Name: Actual Date: Actual Date: Action: NAICS Code(s): Original schedule date: Schedule end date: EPA ID: EPA Region: Area Name: Actual Date:	ENTIRE FACILITY 19910501 CA100 - RFI Imposition 32541 Pharmaceutical and Medicine Manufacturing Not reported Not reported COD005286679 08 ENTIRE FACILITY 20020809 CA999 - Corrective Action Process Terminated 32541 Pharmaceutical and Medicine Manufacturing Not reported Not reported	

EDR ID Number

Database(s) EPA ID Number

## HACH COMPANY (Continued)

Original schedule date: Not reported

Schedule end date:	Not reported
EPA ID: EPA Region: Area Name: Actual Date: Action: NAICS Code(s):	COD005286679 08 ENTIRE FACILITY 19910523 CA070NO - RFA Determination Of Need For An RFI, RFI is Not Necessary 32541 Pharmaceutical and Medicine Manufacturing
Original schedule date: Schedule end date:	•
EPA ID: EPA Region: Area Name: Actual Date: Action:	COD005286679 08 ENTIRE FACILITY 19910523 CA225NR - Stabilization Measures Evaluation, This facility is, not amenable to stabilization activity at the, present time for reasons other than (1) it appears to be technically, infeasible or inappropriate (NF) or (2) there is a lack of technical, information (IN). Reasons for this conclusion may be the status of, closure at the facility, the degree of risk, timing considerations, the status of corrective action work at the facility, or other, administrative considerations
NAICS Code(s):	32541 Pharmaceutical and Medicine Manufacturing
Original schedule date: Schedule end date:	•
EPA ID: EPA Region: Area Name: Actual Date: Action:	COD005286679 08 ENTIRE FACILITY 19910523 CA725XE - Current Human Exposured Under Control, Yoo, Current Human
NAICS Code(s): Original schedule date: Schedule end date:	CA725YE - Current Human Exposures Under Control, Yes, Current Human Exposures Under Control has been verified 32541 Pharmaceutical and Medicine Manufacturing Not reported Not reported
NAICS Code(s): Original schedule date:	Exposures Under Control has been verified 32541 Pharmaceutical and Medicine Manufacturing Not reported COD005286679 08 ENTIRE FACILITY 19910523 CA075LO - CA Prioritization, Facility or area was assigned a low corrective action priority 32541 Pharmaceutical and Medicine Manufacturing

EDR ID Number

Database(s) EPA ID Number

ACH COMPANY (Continue	d)	100023
	Migration of Contaminated Groundwater Under Control has been verified	
	32541	
	Pharmaceutical and Medicine Manufacturing	
-	Not reported	
Schedule end date:	Not reported	
RCRA-TSDF:		
Date form received by ag	aency: 08/21/2013	
Facility name:	HACH COMPANY	
Facility address:	5300 LINDBERGH DR	
	LOVELAND, CO 80537	
EPA ID:	COD005286679	
Mailing address:	LINDBERGH DR	
	LOVELAND, CO 80538	
Contact:	TONY GREATON LINDBERGH DR	
Contact address:	LINDBERGH DR LOVELAND, CO 80538	
Contact country:	US	
Contact telephone:	970-962-6745	
Contact email:	Not reported	
EPA Region:	08	
Land type:	Private	
Classification:	TSDF	
Description:	Handler is engaged in the treatment, storage or disposal of hazard waste	ous
Owner/Operator Summary:		
Owner/operator name:	HACH COMPANY	
Owner/operator address:		
	LOVELAND, CO 80537	
Owner/operator country: Owner/operator telephon	Not reported e: (303) 669-3050	
Legal status:	Private	
Owner/Operator Type:	Owner	
Owner/Op start date:	02/02/1800	
Owner/Op end date:	Not reported	
Owner/operator name:	HACH COMPANY	
Owner/operator address	E 57TH ST	
	LOVELAND, CO 80537	
Owner/operator country:	Not reported	
Owner/operator telephon	•	
Legal status:	Private	
Owner/Operator Type:	Operator	
Owner/Op start date: Owner/Op end date:	09/12/2003 Not reported	
Handler Activities Summary		
U.S. importer of hazardo		
Mixed waste (haz. and ra		
Recycler of hazardous w		
Transporter of hazardous		
Treater, storer or dispose Underground injection ac		
On-site burner exemption	•	

EDR ID Number

Database(s) EPA ID Number

1000237868

Used oil fuel burner: Used oil processor: User oil refiner: Used oil fuel marketer to burr Used oil Specification market Used oil transfer facility: Used oil transporter:	
Universal Waste Summary: Waste type: Accumulated waste on-site: Generated waste on-site:	AEROSOL CANS Not reported Yes
Waste type: Accumulated waste on-site: Generated waste on-site:	ELECTRONIC DEVICES AND OR COMPONENTS Not reported Yes
Waste type: Accumulated waste on-site: Generated waste on-site:	MERCURY-CONTAINING DEVICES Not reported Yes
. Waste code: . Waste name:	D001 IGNITABLE WASTE
Historical Generators: Date form received by agency Site name: Classification:	y: 09/25/2008 HACH COMPANY Small Quantity Generator
Date form received by agency Site name: Classification:	y: 10/02/2007 HACH COMPANY Small Quantity Generator
Date form received by agency Site name: Classification:	y: 03/07/2006 HACH COMPANY Small Quantity Generator
Date form received by agency Site name: Classification:	y:10/13/2005 HACH COMPANY Small Quantity Generator
Date form received by agency Site name: Classification:	y: 09/12/2003 HACH COMPANY Small Quantity Generator
Date form received by agency Site name: Classification:	y:10/12/2001 HACH COMPANY Small Quantity Generator
. Waste code: . Waste name:	D000 Not Defined
. Waste code: . Waste name:	F001 THE FOLLOWING SPENT HALOGENATED SOLVENTS USED IN DEGREASING: TETRACHLOROETHYLENE, TRICHLORETHYLENE, METHYLENE CHLORIDE, 1,1,1-TRICHLOROETHANE, CARBON TETRACHLORIDE AND CHLORINATED

		MAP FINDINGS		
Map ID Direction	۲			EDR ID Number
Distance Distance (ft.)Site			Database(s)	EPA ID Number
НА	CH COMPANY (Continued)			1000237868
		FLUOROCARBONS; ALL SPENT SOLVENT MIXT		
		CONTAINING, BEFORE USE, A TOTAL OF TEN ONE OR MORE OF THE ABOVE HALOGENATED IN F002, F004, AND F005; AND STILL BOTTOMS SPENT SOLVENTS AND SPENT SOLVENT MIXT	PERCENT OR MORE ( D SOLVENTS OR THO S FROM THE RECOVE	(BY VOLUME) OF SE SOLVENTS LISTED
	. Waste code: . Waste name:	F005 THE FOLLOWING SPENT NONHALOGENATED S KETONE, CARBON DISULFIDE, ISOBUTANOL, F 2-ETHOXYETHANOL, AND 2-NITROPROPANE; / CONTAINING, BEFORE USE, A TOTAL OF TEN ONE OR MORE OF THE ABOVE NONHALOGEN LISTED IN F001, F002, OR F004; AND STILL BOT THESE SPENT SOLVENTS AND SPENT SOLVER	PYRIDINE, BENZENE, ALL SPENT SOLVENT PERCENT OR MORE ( ATED SOLVENTS OR TTOMS FROM THE RE	MIXTURES/BLENDS (BY VOLUME) OF THOSE SOLVENTS
	. Waste code: . Waste name:	F017 Not Defined		
	. Waste code: . Waste name:	F018 Not Defined		
	Date form received by agency	:07/12/2000		
	Site name:	HACH COMPANY		
	Classification:	Small Quantity Generator		
	Date form received by agency Site name: Classification:	::03/11/1996 HACH COMPANY Large Quantity Generator		
	Classification.	Large Quantity Concrator		
	Date form received by agency			
	Site name:			
	Classification:	Large Quantity Generator		
	Date form received by agency	r:02/21/1992		
	Site name:	HACH COMPANY		
	Classification:	Small Quantity Generator		
	Date form received by agency Site name:	r: 02/23/1990 HACH COMPANY		
	Classification:	Large Quantity Generator		
	Date form received by agency Site name:	': 11/19/1980 HACH COMPANY		
	Classification:	Not a generator, verified		
	. Waste code:	F001		
	. Waste code.	THE FOLLOWING SPENT HALOGENATED SOL	/ENTS USED IN DEGR	REASING:
		TETRACHLOROETHYLENE, TRICHLORETHYLE 1,1,1-TRICHLOROETHANE, CARBON TETRACH FLUOROCARBONS; ALL SPENT SOLVENT MIXT CONTAINING, BEFORE USE, A TOTAL OF TEN ONE OR MORE OF THE ABOVE HALOGENATED IN F002, F004, AND F005; AND STILL BOTTOMS SPENT SOLVENTS AND SPENT SOLVENT MIXT	INE, METHYLENE CHL LORIDE AND CHLORI TURES/BLENDS USED PERCENT OR MORE ( D SOLVENTS OR THO S FROM THE RECOVE	ORIDE, NATED ) IN DEGREASING (BY VOLUME) OF SE SOLVENTS LISTED
	. Waste code:	F005		
	. Waste name:	THE FOLLOWING SPENT NONHALOGENATED	SOLVENTS: TOLUENE	E, METHYL ETHYL

Map ID		MAP FINDINGS		
Direction				EDR ID Number
Distance Distance (i	ft.)Site		Database(s)	EPA ID Number
	HACH COMPANY (Continued)			1000237868
		KETONE, CARBON DISULFIDE, ISOBUTANOL, PY 2-ETHOXYETHANOL, AND 2-NITROPROPANE; AL CONTAINING, BEFORE USE, A TOTAL OF TEN PE ONE OR MORE OF THE ABOVE NONHALOGENAT LISTED IN F001, F002, OR F004; AND STILL BOTT THESE SPENT SOLVENTS AND SPENT SOLVENT	LL SPENT SOLVENT ERCENT OR MORE TED SOLVENTS OR FOMS FROM THE RE	(BY VOLUME) OF THOSE SOLVENTS
	. Waste code: . Waste name:	F017 Not Defined		

. Waste code:	F018
. Waste name:	Not Defined
Corrective Action Summary: Event date: Event:	05/01/1991 RFI Imposition
Event date:	05/23/1991
Event:	RFA Determination Of Need For An RFI, RFI is Not Necessary;
Event date:	05/23/1991
Event:	CA Prioritization, Facility or area was assigned a low corrective action priority.
Event date: Event:	05/23/1991 Stabilization Measures Evaluation, This facility is not amenable to stabilization activity at the present time for reasons other than 1- it appears to be technically infeasible or inappropriate (NF) or 2- there is a lack of technical information (IN). Reasons for this conclusion may be the status of closure at the facility, the degree of risk, timing considerations, the status of corrective action work at the facility, or other administrative considerations.
Event date: Event:	05/23/1991 Current Human Exposures under Control, Yes, Current Human Exposures Under Control has been verified. Based on a review of information contained in the El determination, current human exposures are expected to be under control at the facility under current and reasonably expected conditions. This determination will be re-evaluated when the Agency/State becomes aware of significant changes at the facility.
Event date:	05/23/1991
Event:	CA055
Event date: Event:	09/23/1991 Igration of Contaminated Groundwater under Control, Yes, Migration of Contaminated Groundwater Under Control has been verified. Based on a review of information contained in the EI determination, it has been determined that migration of contaminated groundwater is under control at the facility. Specifically, this determination indicates that the migration of contaminated groundwater is under control, and that monitoring will be conducted to confirm that contaminated groundwater remains within the existing area of contaminated groundwater. This determination will be re-evaluated when the Agency becomes aware of significant changes at the facility.

Database(s) EPA ID Number

1000237868

Event date:	08/09/2002
Event:	Corrective Action Process Terminated
Evona	
Facility Has Received Notices of	Violations:
-	
Regulation violated:	Not reported
Area of violation:	TSD - Financial Requirements
Date violation determined:	08/07/1990
Date achieved compliance:	10/11/1990
Violation lead agency:	State
•••	
Enforcement action:	NOTICE OF VIOLATION
Enforcement action date:	09/26/1990
Enf. disposition status:	Not reported
Enf. disp. status date:	Not reported
	•
Enforcement lead agency:	State
Proposed penalty amount:	Not reported
Final penalty amount:	Not reported
Paid penalty amount:	Not reported
Desculation violated	Net recented
Regulation violated:	Not reported
Area of violation:	TSD - Financial Requirements
Date violation determined:	09/20/1989
Date achieved compliance:	01/15/1990
Violation lead agency:	State
Enforcement action:	WRITTEN INFORMAL
Enforcement action date:	10/02/1989
Enf. disposition status:	Not reported
Enf. disp. status date:	Not reported
Enforcement lead agency:	State
Proposed penalty amount:	Not reported
Final penalty amount:	Not reported
Paid penalty amount:	Not reported
Regulation violated:	Not reported
Area of violation:	TSD - Financial Requirements
Date violation determined:	11/23/1988
Date achieved compliance:	01/31/1989
Violation lead agency:	State
Enforcement action:	WRITTEN INFORMAL
Enforcement action date:	12/05/1988
Enf. disposition status:	Not reported
	•
Enf. disp. status date:	Not reported
Enforcement lead agency:	State
Proposed penalty amount:	Not reported
Final penalty amount:	Not reported
Paid penalty amount:	Not reported
r ald penalty amount.	Not reported
Regulation violated:	Not reported
Area of violation:	TSD - General
Date violation determined:	09/25/1987
Date achieved compliance:	02/15/1988
Violation lead agency:	State
Enforcement action:	
Enforcement action date:	12/10/1987
Enf. disposition status:	Not reported
Enf. disp. status date:	Not reported
Enforcement lead agency:	State
Proposed penalty amount:	Not reported

Database(s) EPA ID Number

1000237868

Final penalty amount:	Not reported
Paid penalty amount:	Not reported
Regulation violated: Area of violation: Date violation determined: Date achieved compliance: Violation lead agency: Enforcement action date: Enf. disposition status: Enf. disp. status date: Enforcement lead agency: Proposed penalty amount: Final penalty amount: Paid penalty amount:	Not reported TSD - Financial Requirements 09/09/1986 10/15/1986 State WRITTEN INFORMAL 09/10/1986 Not reported Not reported State Not reported Not reported Not reported Not reported Not reported
Evaluation Action Summary: Evaluation date: Evaluation: Area of violation: Date achieved compliance: Evaluation lead agency:	02/10/2015 COMPLIANCE EVALUATION INSPECTION ON-SITE Not reported Not reported State
Evaluation date:	02/10/2015
Evaluation:	FOCUSED COMPLIANCE INSPECTION
Area of violation:	Not reported
Date achieved compliance:	Not reported
Evaluation lead agency:	State
Evaluation date:	06/17/2013
Evaluation:	FACILITY SELF DISCLOSURE
Area of violation:	Not reported
Date achieved compliance:	Not reported
Evaluation lead agency:	State
Evaluation date:	07/26/2012
Evaluation:	FACILITY SELF DISCLOSURE
Area of violation:	Not reported
Date achieved compliance:	Not reported
Evaluation lead agency:	State
Evaluation date:	07/19/2011
Evaluation:	FACILITY SELF DISCLOSURE
Area of violation:	Not reported
Date achieved compliance:	Not reported
Evaluation lead agency:	State
Evaluation date:	07/06/2010
Evaluation:	FACILITY SELF DISCLOSURE
Area of violation:	Not reported
Date achieved compliance:	Not reported
Evaluation lead agency:	State
Evaluation date:	08/04/2009
Evaluation:	FACILITY SELF DISCLOSURE
Area of violation:	Not reported

EDR ID Number

Database(s) EPA ID Number

1000237868

CH COMPANY (Continued)	
Date achieved compliance:	Not reported
Evaluation lead agency:	State
Evaluation date:	07/17/2008
Evaluation:	FACILITY SELF DISCLOSURE
Area of violation:	Not reported
Date achieved compliance:	Not reported
Evaluation lead agency:	State
Evaluation date:	08/08/2002
Evaluation:	FOCUSED COMPLIANCE INSPECTION
Area of violation:	Not reported
Date achieved compliance:	Not reported
Evaluation lead agency:	State
Evaluation date:	10/25/2000
Evaluation:	COMPLIANCE EVALUATION INSPECTION ON-SITE
Area of violation:	Not reported
Date achieved compliance:	Not reported
Evaluation lead agency:	State
Evaluation date:	05/22/1991
Evaluation:	COMPLIANCE EVALUATION INSPECTION ON-SITE
Area of violation:	Not reported
Date achieved compliance:	Not reported
Evaluation lead agency:	State
Evaluation date:	10/31/1990
Evaluation:	FINANCIAL RECORD REVIEW
Area of violation:	Not reported
Date achieved compliance:	Not reported
Evaluation lead agency:	State
Evaluation date:	08/07/1990
Evaluation:	FINANCIAL RECORD REVIEW
Area of violation:	TSD - Financial Requirements
Date achieved compliance:	10/11/1990
Evaluation lead agency:	State
Evaluation date:	01/15/1990
Evaluation:	COMPLIANCE SCHEDULE EVALUATION
Area of violation:	Not reported
Date achieved compliance:	Not reported
Evaluation lead agency:	State
Evaluation date:	11/10/1989
Evaluation:	COMPLIANCE SCHEDULE EVALUATION
Area of violation:	Not reported
Date achieved compliance:	Not reported
Evaluation lead agency:	State
Evaluation date:	09/20/1989
Evaluation:	FINANCIAL RECORD REVIEW
Area of violation:	TSD - Financial Requirements
Date achieved compliance:	01/15/1990
Evaluation lead agency:	State

FINANCIAL RECORD REVIEW

FINANCIAL RECORD REVIEW

**TSD** - Financial Requirements

COMPLIANCE EVALUATION INSPECTION ON-SITE

COMPLIANCE EVALUATION INSPECTION ON-SITE

EPA-Initiated Oversight/Observation/Training Actions

COMPLIANCE EVALUATION INSPECTION ON-SITE

**TSD** - Financial Requirements

01/31/1989

09/25/1987

02/15/1988

09/25/1987

Not reported

Not reported

09/09/1986

10/15/1986

05/23/1985

Not reported Not reported

State

State

TSD - General

State

State

EDR ID Number

Database(s) **EPA ID Number** 

Evaluation date:	08/03/1989
Evaluation:	COMPLIANCE EVALUATION INSPECTION ON-SITE
Area of violation:	Not reported
Date achieved compliance:	Not reported
Evaluation lead agency:	State

HACH COMPANY (Continued)

Evaluation date:	03/16/1989
Evaluation:	COMPLIANCE SCHEDULE EVALUATION
Area of violation:	Not reported
Date achieved compliance:	Not reported
Evaluation lead agency:	State
Evaluation lead agency:	State
Evaluation date:	11/23/1988

Evaluation: Area of violation: Date achieved compliance: Evaluation lead agency:

Evaluation date: Evaluation: Area of violation: Date achieved compliance: Evaluation lead agency:

Evaluation date: Evaluation: Area of violation: Date achieved compliance: Evaluation lead agency:

Evaluation date: Evaluation: Area of violation: Date achieved compliance: Evaluation lead agency:

Evaluation date: Evaluation: Area of violation: Date achieved compliance: Evaluation lead agency:

Evaluation date: 02/22/1985 FINANCIAL RECORD REVIEW Evaluation: Area of violation: Not reported Date achieved compliance: Not reported Evaluation lead agency: State

NY MANIFEST: Country: EPA ID: Facility Status: Location Address 1: Code: Location Address 2: Total Tanks: Location City: Location State:

USA COD005286679 Not reported PO BOX 389 ΒP Not reported Not reported LOVELAND

CO

#### 1000237868

Database(s) EPA ID Number

1000237868

HACH COMPANY (Continued)	
Location Zip: Location Zip 4:	30537 Not reported
•	
NY MANIFEST:	00000000000
EPAID: Mailing Nama:	
Mailing Name:	
Mailing Contact: Mailing Address 1:	JO ANNE HAGEN PO BOX 389
Mailing Address 1. Mailing Address 2:	
Mailing City:	Not reported LOVELAND
Mailing State:	CO
Mailing Zip:	80537
Mailing Zip 4:	Not reported
Mailing Country:	USA
Mailing Phone:	3036693050
NY MANIFEST:	
Document ID:	NYB5486544
Manifest Status:	C
seq:	Not reported
Year:	1993
Trans1 State ID:	11284PNY
Trans2 State ID:	Not reported
Generator Ship Date:	05/24/1993
Trans1 Recv Date: Trans2 Recv Date:	05/24/1993
TSD Site Recv Date:	/ / 06/01/1993
Part A Recv Date:	06/10/1993
Part B Recy Date:	06/15/1993
Generator EPA ID:	COD005286679
Trans1 EPA ID:	NYD980769947
Trans2 EPA ID:	Not reported
TSDF ID 1:	NYD048148175
TSDF ID 2:	Not reported
Manifest Tracking Number:	Not reported
Import Indicator:	Not reported
Export Indicator:	Not reported
Discr Quantity Indicator: Discr Type Indicator:	Not reported Not reported
Discr Residue Indicator:	Not reported
Discr Partial Reject Indicator:	Not reported
Discr Full Reject Indicator:	Not reported
Manifest Ref Number:	Not reported
Alt Facility RCRA ID:	Not reported
Alt Facility Sign Date:	Not reported
MGMT Method Type Code:	Not reported
Waste Code:	D002 - NON-LISTED CORROSIVE WASTES
Waste Code:	Not reported
Quantity:	00002 B. Bounda
Units: Number of Containers:	P - Pounds 002
Container Type:	DM - Metal drums, barrels
Handling Method:	R Material recovery of more than 75 percent of the total material.

Database(s) EPA ID Number

\_\_\_\_\_

1000237868

H COMPANY (Continued)	
Specific Gravity:	100
Document ID:	NYB3015594
Manifest Status:	К
seq:	Not reported
Year:	1990
Trans1 State ID:	GA007
Trans2 State ID:	Not reported
Generator Ship Date:	09/25/1990
Trans1 Recv Date:	09/25/1990
Trans2 Recv Date:	/ /
TSD Site Recv Date:	10/15/1990
Part A Recv Date:	10/15/1990
Part B Recv Date:	11/01/1990
Generator EPA ID:	COD005286679
Trans1 EPA ID:	GAD984279794
Trans2 EPA ID:	Not reported
TSDF ID 1:	NYD048148175
TSDF ID 2:	Not reported
Manifest Tracking Number:	Not reported
Import Indicator:	Not reported
Export Indicator:	Not reported
Discr Quantity Indicator:	Not reported
Discr Type Indicator:	Not reported
Discr Residue Indicator:	Not reported
Discr Partial Reject Indicator:	Not reported
Discr Full Reject Indicator:	Not reported
Manifest Ref Number:	Not reported
Alt Facility RCRA ID:	Not reported
Alt Facility Sign Date:	Not reported
MGMT Method Type Code:	Not reported
Waste Code:	D002 - NON-LISTED CORROSIVE WASTES
Waste Code:	Not reported
Quantity:	00009
Units:	L
Number of Containers:	011 OF Filesenalestic have a seture
Container Type:	CF - Fiber or plastic boxes, cartons
Handling Method: Specific Gravity:	R Material recovery of more than 75 percent of the total mater 100

10

#### BOHEMIAN AIR 5207 EARHART RD LOVELAND, CO 80537

LUST:

Facility Id:
Status:
Event ID:
Confirmed Release:
Log Date:

9400 **Closed** 10077 05/12/2006 05/12/2006 CO LUST U004006184 CO UST N/A

Database(s)

**EPA ID Number** 

U004006184

#### **BOHEMIAN AIR (Continued)**

Click here for COSTIS:

CO UST: Facility ID:

Owner Id:

9400

Owner:

18415 Owner Name: **Bohemian Companies** Owner Address: 262 E Mountain Ave Owner City/State/Zip: Fort Collins, CO 80524 Owner County: Larimer

Tank Tag: Tank Status: Date Tank Installed: Tank Age: Tank Chemical: Tank Type:

9400-1 Currently In Use 11/11/1986 29.7551648274987 Jet Fuel UST

Click here for COSTIS:

#### **BW CONTAINER SYSTEMS** 11 5605 GOLDCO DR LOVELAND, CO 80538

RCRA-CESQG 1000185205 FINDS COD982582116 ECHO **US AIRS** 

RCRA-CESQG:			
Date form received by agency: 03/09/2015			
Facility name: BW CONTAINER SYSTEMS			
Facility address:	5605 GOLDCO DR		
r donity dddroso.	LOVELAND, CO 80538		
FPA ID:	COD982582116		
Mailing address:	GOLDCO DR		
	LOVELAND, CO 80538		
Contact:	SHARON DUCLOS-HOGAN		
Contact address:	GOLDCO DR		
	LOVELAND, CO 80538		
Contact country:	US		
Contact telephone:	(970) 663-4770		
Contact email:	SHARON.DUCLOS-HOGAN@BWCONTAINERSYSTEMS.COM		
EPA Region:	08		
Land type:	Private		
Classification:	Conditionally Exempt Small Quantity Generator		
Description:	Handler: generates 100 kg or less of hazardous waste per calendar		
	month, and accumulates 1000 kg or less of hazardous waste at any time;		
	or generates 1 kg or less of acutely hazardous waste per calendar		
	month, and accumulates at any time: 1 kg or less of acutely hazardous		
	waste; or 100 kg or less of any residue or contaminated soil, waste or		
	other debris resulting from the cleanup of a spill, into or on any		
	land or water, of acutely hazardous waste; or generates 100 kg or less		
	of any residue or contaminated soil, waste or other debris resulting		
	from the cleanup of a spill, into or on any land or water, of acutely		
	hazardous waste during any calendar month, and accumulates at any		
	time: 1 kg or less of acutely hazardous waste; or 100 kg or less of		
	any residue or contaminated soil, waste or other debris resulting from		
	the cleanup of a spill, into or on any land or water, of acutely		
	hazardous waste		

EDR ID Number

Database(s) EPA ID Number

1000185205

#### **BW CONTAINER SYSTEMS (Continued)**

Owner/Operator Summary:	
Owner/operator name:	BW CONTAINER SYSTEMS
Owner/operator address:	GOLDCO DR
	LOVELAND, 80538
Owner/operator country:	US
Owner/operator telephone:	(970) 663-4770
Legal status:	Private
Owner/Operator Type:	Operator
Owner/Op start date:	03/09/2015
Owner/Op end date:	Not reported
Owner/operator name:	BYRD WEST LLC
Owner/operator address:	GREGG DR
·	LOVELAND, CO 80538
Owner/operator country:	US
Owner/operator telephone:	Not reported
Legal status:	Private
Owner/Operator Type:	Owner
Owner/Op start date:	08/26/2008
Owner/Op end date:	Not reported
Owner/operator name:	R H VANDERMEER
Owner/operator address:	GOLDCO DR
·	LOVELAND, CO 80538
Owner/operator country:	US
Owner/operator telephone:	(970) 663-4770
Legal status:	Private
Owner/Operator Type:	Owner
Owner/Op start date:	02/02/1800
Owner/Op end date:	Not reported
Handler Activities Summary:	aste: No
U.S. importer of hazardous wa Mixed waste (haz. and radioa	
Recycler of hazardous waste:	No
Transporter of hazardous waste.	
Treater, storer or disposer of I	
Underground injection activity	
On-site burner exemption:	No
Furnace exemption:	No
Used oil fuel burner:	No
Used oil processor:	No
User oil refiner:	No
Used oil fuel marketer to burn	
Used oil Specification markete	
Used oil transfer facility:	No
Used oil transporter:	No
. Waste code:	F005

. Waste code: . Waste name:

THE FOLLOWING SPENT NONHALOGENATED SOLVENTS: TOLUENE, METHYL ETHYL KETONE, CARBON DISULFIDE, ISOBUTANOL, PYRIDINE, BENZENE, 2-ETHOXYETHANOL, AND 2-NITROPROPANE; ALL SPENT SOLVENT MIXTURES/BLENDS CONTAINING, BEFORE USE, A TOTAL OF TEN PERCENT OR MORE (BY VOLUME) OF ONE OR MORE OF THE ABOVE NONHALOGENATED SOLVENTS OR THOSE SOLVENTS LISTED IN F001, F002, OR F004; AND STILL BOTTOMS FROM THE RECOVERY OF THESE SPENT SOLVENTS AND SPENT SOLVENT MIXTURES.

Map ID	MAP FINDINGS		
Direction			EDR ID Number
Distance			
Distance (ft.)Site		Database(s)	EPA ID Number

**BW CONTAINER SYSTEMS (Continued)** 

1000185205

Historical Generators:	
Date form received by agency	
Site name: Classification:	FLEETWOOD GOLDCO WYARD INC
Classification.	Conditionally Exempt Small Quantity Generator
. Waste code:	F005
. Waste name:	THE FOLLOWING SPENT NONHALOGENATED SOLVENTS: TOLUENE, METHYL ETHYL
	KETONE, CARBON DISULFIDE, ISOBUTANOL, PYRIDINE, BENZENE,
	2-ETHOXYETHANOL, AND 2-NITROPROPANE; ALL SPENT SOLVENT MIXTURES/BLENDS
	CONTAINING, BEFORE USE, A TOTAL OF TEN PERCENT OR MORE (BY VOLUME) OF
	ONE OR MORE OF THE ABOVE NONHALOGENATED SOLVENTS OR THOSE SOLVENTS LISTED IN F001, F002, OR F004; AND STILL BOTTOMS FROM THE RECOVERY OF
	THESE SPENT SOLVENTS AND SPENT SOLVENT MIXTURES.
	THESE SPENT SOLVENTS AND SPENT SOLVENT MIXTORES.
Date form received by agency	y: 10/22/2001
Site name:	GOLDCO INDUSTRIES INC
Classification:	Conditionally Exempt Small Quantity Generator
. Waste code:	F003
. Waste name:	THE FOLLOWING SPENT NONHALOGENATED SOLVENTS: XYLENE, ACETONE, ETHYL
	ACETATE, ETHYL BENZENE, ETHYL ETHER, METHYL ISOBUTYL KETONE, N-BUTYL
	ALCOHOL, CYCLOHEXANONE, AND METHANOL; ALL SPENT SOLVENT
	MIXTURES/BLENDS CONTAINING, BEFORE USE, ONLY THE ABOVE SPENT
	NONHALOGENATED SOLVENTS; AND ALL SPENT SOLVENT MIXTURES/BLENDS
	CONTAINING, BEFORE USE, ONE OR MORE OF THE ABOVE NONHALOGENATED SOLVENTS, AND A TOTAL OF TEN PERCENT OR MORE (BY VOLUME) OF ONE OR
	MORE OF THOSE SOLVENTS LISTED IN F001, F002, F004, AND F005; AND STILL
	BOTTOMS FROM THE RECOVERY OF THESE SPENT SOLVENTS AND SPENT SOLVENT
	MIXTURES.
. Waste code:	F005
. Waste code.	THE FOLLOWING SPENT NONHALOGENATED SOLVENTS: TOLUENE, METHYL ETHYL
. Waste hame.	KETONE, CARBON DISULFIDE, ISOBUTANOL, PYRIDINE, BENZENE,
	2-ETHOXYETHANOL, AND 2-NITROPROPANE; ALL SPENT SOLVENT MIXTURES/BLENDS
	CONTAINING, BEFORE USE, A TOTAL OF TEN PERCENT OR MORE (BY VOLUME) OF
	ONE OR MORE OF THE ABOVE NONHALOGENATED SOLVENTS OR THOSE SOLVENTS
	LISTED IN F001, F002, OR F004; AND STILL BOTTOMS FROM THE RECOVERY OF
	THESE SPENT SOLVENTS AND SPENT SOLVENT MIXTURES.
Date form received by agency	y:04/06/1988
Site name:	GOLDCO INDUSTRIES INC
Classification:	Small Quantity Generator
Facility Has Received Notices of Regulation violated:	SR - 279
Area of violation:	Used Oil - Generators
Date violation determined:	10/25/2000
Date achieved compliance:	01/09/2001
Violation lead agency:	State
Enforcement action:	V3 Conversion Compliance Advisory
Enforcement action date:	10/25/2000
Enf. disposition status:	Not reported
Enf. disp. status date: Enforcement lead agency:	Not reported State
Proposed penalty amount:	
Final penalty amount:	Not reported

#### EDR ID Number

Database(s) EPA ID Number

1000185205

#### **BW CONTAINER SYSTEMS (Continued)**

Paid penalty amount: Not reported Regulation violated: SR - 262.34.D.5 Area of violation: Generators - Pre-transport Date violation determined: 10/25/2000 Date achieved compliance: 01/09/2001 Violation lead agency: State Enforcement action: V3 Conversion Compliance Advisory Enforcement action date: 10/25/2000 Enf. disposition status: Not reported Enf. disp. status date: Not reported Enforcement lead agency: State Proposed penalty amount: Not reported Final penalty amount: Not reported Paid penalty amount: Not reported SR - 262.34.A.2,3 Regulation violated: Area of violation: Generators - Pre-transport Date violation determined: 10/25/2000 Date achieved compliance: 01/09/2001 Violation lead agency: State Enforcement action: V3 Conversion Compliance Advisory Enforcement action date: 10/25/2000 Enf. disposition status: Not reported Enf. disp. status date: Not reported Enforcement lead agency: State Proposed penalty amount: Not reported Final penalty amount: Not reported Paid penalty amount: Not reported Regulation violated: SR - 262.34.A.1.I Area of violation: Generators - Pre-transport Date violation determined: 10/25/2000 Date achieved compliance: 01/09/2001 Violation lead agency: State Enforcement action: V3 Conversion Compliance Advisory Enforcement action date: 10/25/2000 Enf. disposition status: Not reported Enf. disp. status date: Not reported Enforcement lead agency: State Proposed penalty amount: Not reported Final penalty amount: Not reported Paid penalty amount: Not reported Regulation violated: SR - 262.34.D.5.III Area of violation: Generators - Pre-transport Date violation determined: 10/25/2000 Date achieved compliance: 01/09/2001 Violation lead agency: State Enforcement action: V3 Conversion Compliance Advisory Enforcement action date: 10/25/2000 Enf. disposition status: Not reported Enf. disp. status date: Not reported Enforcement lead agency: State Proposed penalty amount: Not reported Final penalty amount: Not reported Paid penalty amount: Not reported

EDR ID Number

Database(s) EPA ID Number

\_\_\_\_\_

# **BW CONTAINER SYSTEMS (Continued)**

1000185205

Evaluation Action Su Evaluation date: Evaluation: Area of violation: Date achieved co Evaluation lead a	mpliance:	10/25/2000 COMPLIANCE EVALUATION INSPECTION ON-SITE Used Oil - Generators 01/09/2001 State
Evaluation date: Evaluation: Area of violation: Date achieved co Evaluation lead a	•	10/25/2000 COMPLIANCE EVALUATION INSPECTION ON-SITE Generators - Pre-transport 01/09/2001 State
Evaluation date: Evaluation: Area of violation: Date achieved co Evaluation lead a	•	10/25/2000 COMPLIANCE EVALUATION INSPECTION ON-SITE Not reported Not reported State
FINDS:		
Registry ID:		110002978190
AFS (Aerometric Information Retrieval System (AIRS) Facility Subsystem) replaces the former Compliance Data System (CDS), the National Emission Data System (NEDS), and the Storage and Retrieval of Aerometric Data (SAROAD). AIRS is the national repository for information concerning airborne pollution in the United States. AFS is used to track emissions and compliance data from industrial plants. AFS data are utilized by states to prepare State Implementation Plans to comply with regulatory programs and by EPA as an input for the estimation of total national emissions. AFS is undergoing a major redesign to support facility operating permits required under Title V of the Clean Air Act.		
	AIR EMISSIONS CLASSIFICATION UNKNOWN	
Colorado's Department of Public Health & Environment (CDPHE)'s web-based database that allows environmental program managers to eather facility locations and allows users to view this information read-only.		
US National Pollutant Discharge Elimination System (NPDES) module of the Compliance Information System (ICIS) tracks surface water permits issued under the Clean Water Act. Under NPDES, all facilities that discharge pollutants from any point source into waters of the United States are required to obtain a permit. The permit will likely contain limits on what can be discharged, impose monitoring and reporting requirements, and include other provisions to ensure that the discharge does not adversely affect water quality.		
	Conservation events and and treat, st	s a national information system that supports the Resource on and Recovery Act (RCRA) program through the tracking of activities related to facilities that generate, transport, tore, or dispose of hazardous waste. RCRAInfo allows RCRA aff to track the notification, permit, compliance, and

EDR ID Number

Database(s) **EPA ID Number** 

1000185205

#### **BW CONTAINER SYSTEMS (Continued)**

corrective action activities required under RCRA.

AIR MINOR

ECHO: Envid: Registry ID: DFR URL:

1000185205 110002978190 http://echo.epa.gov/detailed\_facility\_report?fid=110002978190

US AIRS MINOR: Envid: Region Code: Programmatic ID: Facility Registry ID: D and B Number:

Primary SIC Code:

Default Air Classification Code:

Air CMS Category Code:

NAICS Code:

HPV Status:

US AIRS MINOR: Region Code:

Air Program:

Activity Date:

Activity Type:

Programmatic ID:

Facility Registry ID:

Air Operating Status Code:

1000185205 08 AIR CO000000806900380 110002978190 Not reported 3441 332312 MIN Facility Type of Ownership Code: NON Not reported Not reported 08 AIR CO000000806900380 110002978190 OPR

Default Air Classification Code: MIN State Implementation Plan for National Primary and Secondary Ambient Air Quality Standards 2003-07-29 00:00:00 Activity Status Date: Not reported Activity Group: **Compliance Monitoring** Inspection/Evaluation Activity Status: Not reported

12

**CITY OF LOVELAND AIRPORT** 4824 EARHART RD LOVELAND, CO 80538

CORRACTS 1004679769 RCRA-CESQG COD983799941 ICIS FINDS **ECHO** 

#### CORRACTS:

EPA ID: EPA Region: Area Name: Actual Date: Action: NAICS Code(s): Original schedule date: Schedule end date:	COD983799941 08 GROUNDWATER 20130501 CA831 Not reported Not reported Not reported
Schedule end date:	Not reported
FPA ID:	COD983799941
	000303733341
EPA Region:	08
Area Name:	SOIL

EDR ID Number

Database(s) EPA ID Number

1004679769

#### CITY OF LOVELAND AIRPORT (Continued)

Actual Date: 20130501 Action: CA831 NAICS Code(s): Not reported Original schedule date: Not reported Schedule end date: Not reported COD983799941 EPA ID: EPA Region: 80 Area Name: GROUNDWATER Actual Date: 20090901 CA818DI Action: NAICS Code(s): Not reported Original schedule date: Not reported Schedule end date: Not reported EPA ID: COD983799941 EPA Region: 80 Area Name: GROUNDWATER Actual Date: 20090901 CA200 - RFI Approved Action: NAICS Code(s): Not reported Original schedule date: Not reported Schedule end date: Not reported EPA ID: COD983799941 EPA Region: 80 Area Name: SOIL Actual Date: 20090901 CA200 - RFI Approved Action: NAICS Code(s): Not reported Original schedule date: Not reported Schedule end date: Not reported EPA ID: COD983799941 EPA Region: 80 Area Name: GROUNDWATER Actual Date: 20090901 CA350 - CMS Approved Action: NAICS Code(s): Not reported Original schedule date: Not reported Schedule end date: Not reported EPA ID: COD983799941 EPA Region: 80 SOIL Area Name: Actual Date: 20090901 Action: CA818DI NAICS Code(s): Not reported Original schedule date: Not reported Schedule end date: Not reported COD983799941 EPA ID: EPA Region: 80 Area Name: SOIL 20090901 Actual Date: CA350 - CMS Approved Action: NAICS Code(s): Not reported

# EDR ID Number

Database(s) EPA ID Number

1004679769

 OF LOVELAND AIRFO	KT (Continued)
Original schedule date: Schedule end date:	Not reported Not reported
EPA ID: EPA Region: Area Name: Actual Date: Action: NAICS Code(s): Original schedule date: Schedule end date:	COD983799941 08 GROUNDWATER 20100702 CA831OM Not reported Not reported Not reported Not reported
EPA ID: EPA Region: Area Name: Actual Date: Actual Date: Action: NAICS Code(s): Original schedule date: Schedule end date:	COD983799941 08 SOIL 20100702 CA831OM Not reported Not reported Not reported
EPA ID: EPA Region: Area Name: Actual Date: Action: NAICS Code(s): Original schedule date: Schedule end date:	COD983799941 08 GROUNDWATER 20121203 CA834OM Not reported Not reported Not reported
EPA ID: EPA Region: Area Name: Actual Date: Action: NAICS Code(s): Original schedule date: Schedule end date:	COD983799941 08 SOIL 20121203 CA834OM Not reported Not reported Not reported
EPA ID: EPA Region: Area Name: Actual Date: Action: NAICS Code(s): Original schedule date: Schedule end date:	COD983799941 08 GROUNDWATER 20100505 CA400 - Date For Remedy Selection (CM Imposed) Not reported Not reported Not reported
EPA ID: EPA Region: Area Name: Actual Date: Action: NAICS Code(s): Original schedule date: Schedule end date:	COD983799941 08 GROUNDWATER 20100505 CA250 - CMS Imposition Not reported Not reported Not reported

EDR ID Number

Database(s) EPA ID Number

1004679769

EPA ID: EPA Region: Area Name: Actual Date: Action: NAICS Code(s): Original schedule date: Schedule end date:	COD983799941 08 GROUNDWATER 20120606 CA834OM Not reported Not reported Not reported Not reported
EPA ID: EPA Region: Area Name: Actual Date: Action: NAICS Code(s): Original schedule date: Schedule end date:	COD983799941 08 GROUNDWATER 20131107 CA834OM Not reported Not reported Not reported Not reported
EPA ID:	COD983799941
EPA Region:	08
Area Name:	SOIL
Actual Date:	20110510
Action:	CA834
NAICS Code(s):	Not reported
Original schedule date:	Not reported
Schedule end date:	Not reported
EPA ID:	COD983799941
EPA Region:	08
Area Name:	GROUNDWATER
Actual Date:	20110510
Action:	CA834
NAICS Code(s):	Not reported
Original schedule date:	Not reported
Schedule end date:	Not reported
EPA ID:	COD983799941
EPA Region:	08
Area Name:	GROUNDWATER
Actual Date:	20100714
Action:	CA811OM
NAICS Code(s):	Not reported
Original schedule date:	Not reported
Schedule end date:	Not reported
EPA ID:	COD983799941
EPA Region:	08
Area Name:	SOIL
Actual Date:	20100714
Action:	CA811OM
NAICS Code(s):	Not reported
Original schedule date:	Not reported
Schedule end date:	Not reported
EPA ID:	COD983799941
EPA Region:	08
Area Name:	GROUNDWATER

EDR ID Number

Database(s) EPA ID Number

1004679769

Y OF LOVELAND AIRPO	DRT (Continued)
Actual Date:	20100714
Action:	CA811TS
NAICS Code(s):	Not reported
Original schedule date:	
Schedule end date:	Not reported
Schedule end date.	Not reported
EPA ID:	COD983799941
EPA Region:	08
Area Name:	SOIL
Actual Date:	20100714
Action:	CA811TS
NAICS Code(s):	Not reported
Original schedule date:	Not reported
Schedule end date:	Not reported
EPA ID:	COD983799941
EPA Region:	08
Area Name:	SOIL
Actual Date:	20150515
Action:	CA834OM
NAICS Code(s):	Not reported
Original schedule date:	Not reported
Schedule end date:	Not reported
Conculie cha date.	Not reported
EPA ID:	COD983799941
EPA Region:	08
Area Name:	GROUNDWATER
Actual Date:	20150515
Action:	CA834OM
NAICS Code(s):	Not reported
Original schedule date:	Not reported
Schedule end date:	Not reported
EPA ID:	COD983799941
EPA Region:	08
Area Name:	GROUNDWATER
Actual Date:	20140516
Action:	CA834OM
NAICS Code(s):	Not reported
Original schedule date:	
Schedule end date:	Not reported
EPA ID:	COD983799941
EPA Region:	08
Area Name:	SOIL
Actual Date:	20140516
Action:	CA834OM
NAICS Code(s):	Not reported
Original schedule date:	
Schedule end date:	Not reported
EPA ID:	COD983799941
EPA Region:	08
Area Name:	GROUNDWATER
Actual Date:	20120517
Action:	CA831OM
NAICS Code(s):	Not reported
	Not reported

#### EDR ID Number

Database(s) EPA ID Number

1004679769

# CITY OF LOVELAND AIRPORT (Continued)

	(continued)
Original schedule date:	Not reported
Schedule end date:	Not reported
EPA ID:	COD983799941
EPA Region:	08
Area Name:	GROUNDWATER
Actual Date:	20111017
Action:	CA834OM
NAICS Code(s):	Not reported
Original schedule date:	Not reported
Schedule end date:	Not reported
EPA ID:	COD983799941
EPA Region:	08
Area Name:	SOIL
Actual Date:	20111017
Action:	CA834OM
NAICS Code(s):	Not reported
Original schedule date:	Not reported
Schedule end date:	Not reported
EPA ID:	COD983799941
EPA Region:	08
Area Name:	GROUNDWATER
Actual Date:	20100318
Action:	CA834OM
NAICS Code(s):	Not reported
Original schedule date:	Not reported
Schedule end date:	Not reported
EPA ID:	COD983799941
EPA Region:	08
Area Name:	SOIL
Actual Date:	20100318
Action:	CA834OM
NAICS Code(s):	Not reported
Original schedule date:	Not reported
Schedule end date:	Not reported
EPA ID:	COD983799941
EPA Region:	08
Area Name:	GROUNDWATER
Actual Date:	20100820
Action:	CA834OM
NAICS Code(s):	Not reported
Original schedule date:	Not reported
Schedule end date:	Not reported
EPA ID: EPA Region: Area Name: Actual Date: Action: NAICS Code(s): Original schedule date:	COD983799941 08 SOIL 20100820 CA834OM Not reported Not reported Not reported

Schedule end date:

Not reported

EDR ID Number

Database(s) EPA ID Number

EPA ID: EPA Region: Area Name: Actual Date: Action: NAICS Code(s): Original schedule date: Schedule end date:	COD983799941 08 GROUNDWATER 20100122 CA831OM Not reported Not reported Not reported Not reported
EPA ID:	COD983799941
EPA Region:	08
Area Name:	SOIL
Actual Date:	20100122
Action:	CA831OM
NAICS Code(s):	Not reported
Original schedule date:	Not reported
Schedule end date:	Not reported
EPA ID:	COD983799941
EPA Region:	08
Area Name:	SOIL
Actual Date:	20130522
Action:	CA834
NAICS Code(s):	Not reported
Original schedule date:	Not reported
Schedule end date:	Not reported
EPA ID:	COD983799941
EPA Region:	08
Area Name:	GROUNDWATER
Actual Date:	20130522
Action:	CA834
NAICS Code(s):	Not reported
Original schedule date:	Not reported
Schedule end date:	Not reported
EPA ID:	COD983799941
EPA Region:	08
Area Name:	SOIL
Actual Date:	20100826
Action:	CA812TS
NAICS Code(s):	Not reported
Original schedule date:	Not reported
Schedule end date:	Not reported
EPA ID:	COD983799941
EPA Region:	08
Area Name:	GROUNDWATER
Actual Date:	20100826
Action:	CA814OM
NAICS Code(s):	Not reported
Original schedule date:	Not reported
Schedule end date:	Not reported
EPA ID:	COD983799941
EPA Region:	08
Area Name:	SOIL

EDR ID Number

Database(s) EPA ID Number

Y OF LOVELAND AIRPO	DRT (Continued)
Actual Date:	20100826
Action:	CA814OM
NAICS Code(s):	Not reported
Original schedule date:	Not reported
Schedule end date:	Not reported
EPA ID:	COD983799941
EPA Region:	08
Area Name:	GROUNDWATER
Actual Date:	20100826
Action:	CA814TS
NAICS Code(s):	Not reported
Original schedule date:	Not reported
Schedule end date:	Not reported
Schedule end date.	Not reported
EPA ID:	COD983799941
EPA Region:	08
Area Name:	GROUNDWATER
Actual Date:	20100826
Action:	CA812OM
NAICS Code(s):	
NAICS CODE(S).	Not reported
Original schedule date:	Not reported
Schedule end date:	Not reported
EPA ID:	COD983799941
EPA Region:	08
Area Name:	GROUNDWATER
Actual Date:	20100826
Action:	CA812TS
NAICS Code(s):	Not reported
Original schedule date:	Not reported
Schedule end date:	
Schedule end date:	Not reported
EPA ID:	COD983799941
EPA Region:	08
Area Name:	SOIL
Actual Date:	20100826
Action:	CA812OM
NAICS Code(s):	Not reported
Original schedule date:	Not reported
Schedule end date:	Not reported
EPA ID:	COD983799941
EPA Region:	08
Area Name:	SOIL
Actual Date:	20100826
Action:	CA814TS
NAICS Code(s):	Not reported
Original schedule date:	Not reported
Schedule end date:	Not reported
	NUL TEPUTIEU
EPA ID:	COD983799941
EPA Region:	08
Area Name:	GROUNDWATER
Actual Date:	20100326
Action:	CA811AS
NAICS Code(s):	Not reported
\-/	

EDR ID Number

Database(s) EPA ID Number

1004679769

# CITY OF LOVELAND AIRPORT (Continued)

OF LOVELAND AIRPO	RT (Continued)
Original schedule date:	Not reported
Schedule end date:	Not reported
EPA ID:	COD983799941
EPA Region:	08
Area Name:	SOIL
Actual Date:	20100326
Actual Date:	CA811AS
NAICS Code(s):	Not reported
Original schedule date:	Not reported
Schedule end date:	Not reported
EPA ID:	COD983799941
EPA Region:	08
Area Name:	GROUNDWATER
Actual Date:	20100427
Action:	CA831OM
NAICS Code(s):	Not reported
Original schedule date:	Not reported
Schedule end date:	Not reported
EPA ID:	COD983799941
EPA Region:	08
Area Name:	SOIL
Actual Date:	20090727
Action:	CA100 - RFI Imposition
NAICS Code(s):	Not reported
Original schedule date:	Not reported
Schedule end date:	Not reported
EPA ID:	COD983799941
EPA Region:	08
Area Name:	SOIL
Actual Date:	20090727
Action:	CA817DI
NAICS Code(s):	Not reported
Original schedule date:	Not reported
Schedule end date:	Not reported
EPA ID:	COD983799941
EPA Region:	08
Area Name:	GROUNDWATER
Actual Date:	20090727
Action:	CA817DI
NAICS Code(s):	Not reported
Original schedule date:	Not reported
Schedule end date:	Not reported
EPA ID:	COD983799941
EPA Region:	08
Area Name:	GROUNDWATER
Actual Date:	20090727
Action:	CA100 - RFI Imposition
NAICS Code(s):	Not reported
Original schedule date:	Not reported

Schedule end date:

Not reported

Database(s) EPA ID Number

1004679769

EPA ID:	COD983799941
EPA Region:	08
Area Name:	SOIL
Actual Date:	20110428
Action:	CA831
NAICS Code(s):	Not reported
Original schedule date:	Not reported
Schedule end date:	Not reported
EPA ID:	COD983799941
EPA Region:	08
Area Name:	GROUNDWATER
Actual Date:	20110428
Action:	CA831
NAICS Code(s):	Not reported
Original schedule date:	Not reported
Schedule end date:	Not reported
EPA ID: EPA Region: Area Name: Actual Date: Action: NAICS Code(s): Original schedule date: Schedule end date:	COD983799941 08 GROUNDWATER 20110928 CA831OM Not reported Not reported Not reported Not reported
EPA ID:	COD983799941
EPA Region:	08
Area Name:	SOIL
Actual Date:	20110928
Action:	CA831OM
NAICS Code(s):	Not reported
Original schedule date:	Not reported
Schedule end date:	Not reported
EPA ID:	COD983799941
EPA Region:	08
Area Name:	SOIL
Actual Date:	20100329
Action:	CA814AS
NAICS Code(s):	Not reported
Original schedule date:	Not reported
Schedule end date:	Not reported
EPA ID:	COD983799941
EPA Region:	08
Area Name:	GROUNDWATER
Actual Date:	20100329
Action:	CA814AS
NAICS Code(s):	Not reported
Original schedule date:	Not reported
Schedule end date:	Not reported
EPA ID:	COD983799941
EPA Region:	08
Area Name:	SOIL

EDR ID Number

Database(s) EPA ID Number

1004679769

OF LOVELAND AIRP	ORT (Continued)
Actual Date:	20140430
Action:	CA831OM
NAICS Code(s):	Not reported
Original schedule date	: Not reported
Schedule end date:	Not reported
EPA ID: EPA Region:	COD983799941 08
Area Name:	GROUNDWATER
Actual Date:	20140430
Action:	CA831OM
NAICS Code(s):	Not reported
Original schedule date	
Schedule end date:	Not reported
EPA ID:	COD983799941
EPA Region:	08
Area Name:	SOIL
Actual Date:	20150430
Action:	CA831OM
NAICS Code(s):	Not reported
Original schedule date	
Schedule end date:	Not reported
EPA ID:	COD983799941
EPA Region:	08
Area Name:	GROUNDWATER
Actual Date:	20150430
Action:	CA831OM
NAICS Code(s): Original schedule date	Not reported : Not reported
Schedule end date:	Not reported
EPA ID: EPA Region:	COD983799941 08
Area Name:	SOIL
Actual Date:	20090730
Action:	CA190 - RFI Report Received
NAICS Code(s):	Not reported
Original schedule date	
Schedule end date:	Not reported
EPA ID:	COD983799941
EPA Region:	08
Area Name:	GROUNDWATER
Actual Date:	20090730
Action:	CA190 - RFI Report Received
NAICS Code(s):	Not reported
Original schedule date	
Schedule end date:	Not reported
EPA ID:	COD983799941
EPA Region:	08
Area Name:	GROUNDWATER
Actual Date:	20090730
Action:	CA817DI
NAICS Code(s):	Not reported

EDR ID Number

Database(s) EPA ID Number

1004679769

# CITY OF LOVELAND AIRPORT (Continued)

	(Continued)
Original schedule date:	Not reported
Schedule end date:	Not reported
EPA ID: EPA Region: Area Name: Actual Date: Action: NAICS Code(s): Original schedule date: Schedule end date:	COD983799941 08 GROUNDWATER 20090730 CA340 - CMS Report Received Not reported Not reported Not reported Not reported
EPA ID:	COD983799941
EPA Region:	08
Area Name:	SOIL
Actual Date:	20090730
Action:	CA817DI
NAICS Code(s):	Not reported
Original schedule date:	Not reported
Schedule end date:	Not reported
EPA ID:	COD983799941
EPA Region:	08
Area Name:	SOIL
Actual Date:	20090730
Action:	CA340 - CMS Report Received
NAICS Code(s):	Not reported
Original schedule date:	Not reported
Schedule end date:	Not reported
EPA ID:	COD983799941
EPA Region:	08
Area Name:	GROUNDWATER
Actual Date:	20090731
Action:	CA818DI
NAICS Code(s):	Not reported
Original schedule date:	Not reported
Schedule end date:	Not reported
EPA ID:	COD983799941
EPA Region:	08
Area Name:	SOIL
Actual Date:	20090731
Action:	CA818DI
NAICS Code(s):	Not reported
Original schedule date:	Not reported
Schedule end date:	Not reported
EPA ID:	COD983799941
EPA Region:	08
Area Name:	SOIL
Actual Date:	20121031
Action:	CA831OM
NAICS Code(s):	Not reported
Original schedule date:	Not reported

Not reported

Schedule end date:

EDR ID Number

Database(s) EPA ID Number

1004679769

EPA ID: EPA Region: Area Name: Actual Date: Action: NAICS Code(s): Original schedule date: Schedule end date: EPA ID:	Not reported
EPA ID: EPA Region:	COD983799941 08
Area Name:	GROUNDWATER
Actual Date:	20131031
Action:	CA831OM
NAICS Code(s):	Not reported
Original schedule date:	
Schedule end date:	Not reported
RCRA-CESQG: Date form received by a Facility name: Facility address: EPA ID: Mailing address: Contact: Contact country: Contact country: Contact telephone: Contact telephone: Contact email: EPA Region: Land type: Classification: Description:	agency: 03/05/1993 CITY OF LOVELAND AIRPORT 4824 EARHART RD LOVELAND, CO 80538 COD983799941 N WILSON LOVELAND, CO 80537 RUTH HECKER EARHART RD LOVELAND, CO 80538 US (303) 962-3702 Not reported 08 Municipal Conditionally Exempt Small Quantity Generator Handler: generates 100 kg or less of hazardous waste per calendar month, and accumulates 1000 kg or less of hazardous waste at any time; or generates 1 kg or less of acutely hazardous waste per calendar month, and accumulates at any time: 1 kg or less of acutely hazardous waste; or 100 kg or less of any residue or contaminated soil, waste or other debris resulting from the cleanup of a spill, into or on any land or water, of acutely hazardous waste; or generates 100 kg or less of any residue or contaminated soil, waste or other debris resulting from the cleanup of a spill, into or on any land or water, of acutely hazardous waste during any calendar month, and accumulates at any time: 1 kg or less of acutely hazardous waste; or 100 kg or less of any residue or contaminated soil, waste or other debris resulting from the cleanup of a spill, into or on any land or water, of acutely hazardous waste during any calendar month, and accumulates at any time: 1 kg or less of acutely hazardous waste; or 100 kg or less of any residue or contaminated soil, waste or other debris resulting from the cleanup of a spill, into or on any land or water, of acutely
	hazardous waste
Owner/Operator Summary	:
Owner/operator name:	CITY OF LOVELAND
Owner/operator address	LOVELAND, CO 80537
Owner/operator country Owner/operator telepho	

Database(s) EPA ID Number

#### CITY

ITY OF LOVELAND AIRPORT (Continued)			
Legal status: Owner/Operator Type: Owner/Op start date:	Municipal Owner		
Owner/Op end date:	Not reported Not reported		
Handler Activities Summary: U.S. importer of hazardous wa	aste: No		
Mixed waste (haz. and radioad			
Recycler of hazardous waste:	No		
Transporter of hazardous was			
Treater, storer or disposer of H			
Underground injection activity:			
On-site burner exemption: Furnace exemption:	No No		
Used oil fuel burner:	No		
Used oil processor:	No		
User oil refiner:	No		
Used oil fuel marketer to burn			
Used oil Specification markete	er: No		
Used oil transfer facility:	No		
Used oil transporter:	No		
. Waste code:	D001		
. Waste name:	IGNITABLE WASTE		
Corrective Action Summary:			
Event date:	07/27/2009		
Event:	CA817DI		
Event date:	07/27/2009		
Event:	RFI Imposition		
Event date:	07/30/2009		
Event:	<b>RFI</b> Report Received		
Event date:	07/30/2009		
Event:	CMS Report Received		
Event date:	07/30/2009		
Event:	CA817DI		
Evon.	ONOTIDI		
Event date:	07/31/2009		
Event:	CA818DI		
Event date:	09/01/2009		
Event:	CMS Approved		
Event deter	00/01/2000		
Event date: Event:	09/01/2009 RFI Approved		
	πημονεά		
Event date:	09/01/2009		
Event:	CA818DI		
Event date:	01/22/2010		

CA831OM

Event:

EDR ID Number

Database(s) EPA ID Number

1004679769

ITY	OF LOVELAND AIRPORT (C	Continued)
	Event date: Event:	03/18/2010 CA834OM
	Event date: Event:	03/26/2010 CA811AS
	Event date: Event:	03/29/2010 CA814AS
	Event date: Event:	04/27/2010 CA831OM
	Event date: Event:	05/05/2010 CMS Imposition
	Event date: Event:	05/05/2010 Date For Remedy Selection (CM Imposed)
	Event date: Event:	07/02/2010 CA831OM
	Event date: Event:	07/14/2010 CA811TS
	Event date: Event:	07/14/2010 CA811OM
	Event date: Event:	08/20/2010 CA834OM
	Event date: Event:	08/26/2010 CA812OM
	Event date: Event:	08/26/2010 CA812TS
	Event date: Event:	08/26/2010 CA814TS
	Event date: Event:	08/26/2010 CA814OM
	Event date: Event:	04/28/2011 CA831
	Event date: Event:	05/10/2011 CA834
	Event date: Event:	09/28/2011 CA831OM
	Event date: Event:	10/17/2011 CA834OM
	Event date: Event:	05/17/2012 CA831OM

#### CII

Database(s) EPA ID Number

1004679769

CITY OF LOVELAND AIRPORT	Continued)
Event date:	06/06/2012
Event:	CA834OM
Event date:	10/31/2012
Event:	CA831OM
Event date:	12/03/2012
Event:	CA834OM
Event date:	05/01/2013
Event:	CA831
Event date:	05/22/2013
Event:	CA834
Event date:	10/31/2013
Event:	CA831OM
Event date:	11/07/2013
Event:	CA834OM
Event date:	04/30/2014
Event:	CA831OM
Event date:	05/16/2014
Event:	CA834OM
Event date:	04/30/2015
Event:	CA831OM
Event date:	05/15/2015
Event:	CA834OM
Violation Status:	No violations found
Evaluation Action Summary: Evaluation date: Evaluation: Area of violation: Date achieved compliance: Evaluation lead agency:	05/16/2014 FOCUSED COMPLIANCE INSPECTION Not reported Not reported State
Evaluation date:	04/28/2011
Evaluation:	FOCUSED COMPLIANCE INSPECTION
Area of violation:	Not reported
Date achieved compliance:	Not reported
Evaluation lead agency:	State
Evaluation date:	05/05/2010
Evaluation:	FOCUSED COMPLIANCE INSPECTION
Area of violation:	Not reported
Date achieved compliance:	Not reported
Evaluation lead agency:	State
Evaluation date:	03/29/2010
Evaluation:	FOCUSED COMPLIANCE INSPECTION
Area of violation:	Not reported

EDR ID Number

Database(s) EPA ID Number

# CITY OF LOVELAND AIRPORT (Continued)

Date achieved compliance:	Not reported
Evaluation lead agency:	State
Evaluation date:	03/18/2010
Evaluation:	FOCUSED COMPLIANCE INSPECTION
Area of violation:	Not reported
Date achieved compliance:	Not reported
Evaluation lead agency:	State
Evaluation date:	09/01/2009
Evaluation:	FOCUSED COMPLIANCE INSPECTION
Area of violation:	Not reported
Date achieved compliance:	Not reported
Evaluation lead agency:	State
Evaluation date:	07/31/2009
Evaluation:	FOCUSED COMPLIANCE INSPECTION
Area of violation:	Not reported
Date achieved compliance:	Not reported
Evaluation lead agency:	State
ICIS:	08-1999-0142
Enforcement Action ID:	110002991549
FRS ID:	RCRAINFO COD983799941
Program ID:	FORT COLLINS - LOVELAND JETCENTER, INC.
Action Name:	4824 EARHART ROAD LOVELAND CO 80538-8901
Full Address:	Colorado
State:	FORT COLLINS-LOVELAND JETCENTER, INC.
Facility Name:	4824 EARHART ROAD
Facility Address:	LOVELAND, CO 80538-8901
Enforcement Action Type:	CWA 311B6A1 AO For Class I Penalty
Facility County:	LARIMER
EPA Region #:	8
Enforcement Action ID: FRS ID: Program ID: Action Name: Full Address: State: Facility Name: Facility Address: Enforcement Action Type: Facility County: EPA Region #:	08-1999-0142 110002991549 FRS 110002991549 FORT COLLINS - LOVELAND JETCENTER, INC. 4824 EARHART ROAD LOVELAND CO 80538-8901 Colorado FORT COLLINS-LOVELAND JETCENTER, INC. 4824 EARHART ROAD LOVELAND, CO 80538-8901 CWA 311B6A1 AO For Class I Penalty LARIMER 8
Program ID:	FRS 110002991549
Facility Name:	FORT COLLINS-LOVELAND JETCENTER, INC.
Address:	4824 EARHART ROAD
Tribal Indicator:	N
Fed Facility:	No
NAIC Code:	Not reported
SIC Code:	Not reported
Program ID:	RCRAINFO COD983799941

#### 1004679769

13

Contact address:

Contact country:

EDR ID Number

Database(s) **EPA ID Number** 

	AIRPORT (Continued)	1004679769
Facility Name:	FORT COLLINS-LOVELAND JETCENTER, INC.	
Address: Tribal Indicator:	4824 EARHART ROAD N	
Fed Facility:	No	
NAIC Code:	Not reported	
SIC Code:	Not reported	
INDS:		
Registry ID:	110002991549	
Environmental In	terest/Information System RCRAInfo is a national information system that supports the Resource Conservation and Recovery Act (RCRA) program through the tracking of events and activities related to facilities that generate, transport, and treat, store, or dispose of hazardous waste. RCRAInfo allows RCRA program staff to track the notification, permit, compliance, and corrective action activities required under RCRA.	
	ICIS (Integrated Compliance Information System) is the Integrated Compliance Information System and provides a database that, when complete, will contain integrated Enforcement and Compliance information across most of EPA's programs. The vision for ICIS is to replace EPA's independent databases that contain Enforcement data with a single repository for that information. Currently, ICIS contains all Federal Administrative and Judicial enforcement actions. This information is maintained in ICIS by EPA in the Regional offices and it Headquarters. A future release of ICIS will replace the Permit Compliance System (PCS) which supports the NPDES and will integrate that information with Federal actions already in the system. ICIS also has the capability to track other activities occurring in the Region that support Compliance and Enforcement programs. These include;	
	Incident Tracking, Compliance Assistance, and Compliance Monitoring.	
CHO:		
Envid:	1004679769	
Registry ID: DFR URL:	110002991549 http://echo.epa.gov/detailed_facility_report?fid=110002991549	
STERN AREA PW 5 E CROSSROAD /ELAND, CO 805	-	1015757312 CO7890090023
	ECHO	
CRA-CESQG:	ad by agonov: 00/07/1083	
Facility name:	ed by agency: 09/07/1983 WESTERN AREA POWER ADMIN-LOVELAND FLD YD	
Facility address:	5555 E CNTY RD 26 LOVELAND, CO 80509	
EPA ID:	CO7890090023	
Mailing address:		
Contact:	MIKE SIBAL	
Contact address		

5555 E CROSSROADS BLVD

LOVELAND, CO 80538

US

Database(s)

EPA ID Number

WESTERN AREA PWR ADMIN LOVELND (Continued)			
Contact telephone: Contact email: EPA Region: Land type: Classification: Description:	(970) 490-7214 Not reported 08 Private Conditionally Exempt Small Quantity Generator Handler: generates 100 kg or less of hazardous waste per calendar month, and accumulates 1000 kg or less of hazardous waste at any time; or generates 1 kg or less of acutely hazardous waste per calendar month, and accumulates at any time: 1 kg or less of acutely hazardous waste; or 100 kg or less of any residue or contaminated soil, waste or other debris resulting from the cleanup of a spill, into or on any land or water, of acutely hazardous waste; or generates 100 kg or less of any residue or contaminated soil, waste or other debris resulting from the cleanup of a spill, into or on any land or water, of acutely hazardous waste during any calendar month, and accumulates at any time: 1 kg or less of acutely hazardous waste; or 100 kg or less of any residue or contaminated soil, waste or other debris resulting from the cleanup of a spill, into or on any land or water, of acutely hazardous waste during any calendar month, and accumulates at any time: 1 kg or less of acutely hazardous waste; or 100 kg or less of any residue or contaminated soil, waste or other debris resulting from the cleanup of a spill, into or on any land or water, of acutely hazardous waste		
Owner/Operator Summary:			
Owner/operator name: Owner/operator address:	WESTERN AREA POWER ADMINISTRATION DATA NOT REQUESTED DATA NOT REQUESTED, CO 99999		
Owner/operator country: Owner/operator telephone: Legal status:	Not reported (999) 999-9999 Federal		
Owner/Operator Type: Owner/Op start date:	Owner 01/01/1800		
Owner/Op end date:	Not reported		
Owner/operator name: Owner/operator address:	NAME UNKNOWN Not reported Not reported		
Owner/operator country:	Not reported		
Owner/operator telephone:	Not reported		
Legal status:	Federal		
Owner/Operator Type:	Operator		
Owner/Op start date:	01/01/1800		
Owner/Op end date:	Not reported		
Handler Activities Summary:			
U.S. importer of hazardous wa	aste: No		
Mixed waste (haz. and radioa			
Recycler of hazardous waste:			
Transporter of hazardous was			
Treater, storer or disposer of			
Underground injection activity	r: No No		
On-site burner exemption: Furnace exemption:	No		
Used oil fuel burner:	No		
Used oil processor:	No		
User oil refiner:	No		
Used oil fuel marketer to burn			
Used oil Specification market	er: No		
Used oil transfer facility:	No		

1015757312

Database(s) EPA ID Number

	MAP FINDINGS	
Site		Databas
Used oil transporter:	MIN LOVELND (Continued)	
. Waste code: . Waste name:	D001 IGNITABLE WASTE	
Violation Status:	No violations found	
Evaluation Action Summa	20/	
Evaluation date:	08/24/1990	
Evaluation:	COMPLIANCE EVALUATION INSPECTION ON-SITE	
Area of violation:	Not reported	
Date achieved complia	•	
Evaluation lead agenc	y: State	
PADS:		
EPAID:	CO7890090023	
Facility name:	WESTERN AREA PWR ADMIN LOVELND	
Facility Address:	5555 E CROSSROADS BLVD	
r donity / (ddrooo).	LOVELAND, CO 80537	
Facility country:	US	
Generator:	Yes	
Storer:	No	
Transporter:	No	
Disposer:	No	
Research facility:	No	
Smelter:	No	
Facility owner name:	WESTERN AREA PWR ADMIN	
Contact title:	Not reported	
Contact name:	SENTER VIRGINIA	
Contact tel:	(303)490-7216	
Contact extension:	Not reported	
Mailing address:	PO BOX 3700	
	LOVELAND, CO 80539	
Mailing country:	US	
Cert. title:	Not reported	
Cert. name:	Not reported	
Cert. date:	03/29/1990	
Date received:	05/16/1990	
FINDS:		
Registry ID:	110064308967	
Environmental Interest	/Information System	
	RAInfo is a national information system that supports the Resource	9
	servation and Recovery Act (RCRA) program through the tracking	

Conservation and Recovery Act (RCRA) program through the tracking of events and activities related to facilities that generate, transport, and treat, store, or dispose of hazardous waste. RCRAInfo allows RCRA program staff to track the notification, permit, compliance, and corrective action activities required under RCRA.

ECHO: Envid: Registry ID: DFR URL:

1015757312 110064308967 http://echo.epa.gov/detailed\_facility\_report?fid=110064308967

EDR ID Number

Distance				EDR ID Numbe
Distance	(ft.)Site		Database(s)	EPA ID Numbe
13	POWER MARKETING OPERA 5555 E CROSSROADS BLVD LOVELAND, CO 80539	TIONS	CO LUST CO UST	U003117760 N/A
	LUST:			
	Facility Id:	3467		
	Status:	Closed		
	Event ID:	5416		
	Confirmed Release:	07/15/1993		
	Log Date:	07/15/1993		
	Click here for COSTIS:			
	CO UST:			
	Facility ID:	3467		
	Owner:			
	Owner Id:	5792		
	Owner Name:	Western Area Power Admin		
	Owner Address:	PO Box 3700		
	Owner City/State/Zip:	Loveland, CO 80539		
	Owner County:	Larimer		
	Tank Tag:	3467-1		
	Tank Status:	Permanently Closed		
	Date Tank Installed:	04/28/1981		
	Tank Age:	Not reported		
	Tank Chemical:	Diesel		
	Tank Type:	UST		
	Tank Tag:	3467-2		
	Tank Status:	Permanently Closed		
	Date Tank Installed:	04/28/1981		
	Tank Age:	Not reported		
	Tank Age. Tank Chemical:	Gasoline		
	Tank Type:	UST		
	тапк туре.	001		
	Tank Tag:	3467-3		
	Tank Status:	Permanently Closed		
	Date Tank Installed:	04/28/1981		
	Tank Age:	Not reported		
	Tank Chemical:	Gasoline		
	Tank Type:	UST		
	Tank Tag:	3467-4		
	Tank Status:	Permanently Closed		
	Date Tank Installed:	04/28/1981		
	Tank Age:	Not reported		
	Tank Chemical:	Gasoline		
	Tank Type:	UST		
	Tank Tag:	3467-5		
	Tank Status:	Permanently Closed		
	Date Tank Installed:	04/28/1981		
	Date Fairk installed.	04/20/1901		

EDR ID Number

Database(s) EPA ID Number

U003117760

#### POWER MARKETING OPERATIONS (Continued)

Tank Age: Tank Chemical: Tank Type:

Tank Tag: Tank Status: Date Tank Installed: Tank Age: Tank Chemical: Tank Type:

: Diesel UST 3467-7 Porma

Tank Tag: Tank Status: Date Tank Installed: Tank Age: Tank Chemical: Tank Type: 3467-7 Permanently Closed 04/28/1981 Not reported Diesel UST

Not reported

Diesel

3467-6

Currently In Use

26.9469456494165

09/01/1989

UST

Click here for COSTIS:

14	FERRERO I-25 CHRYSLER JEEP 4040 BYRD DR LOVELAND, CO 80538	DODGE F	RCRA NonGen / NLR	1010314591 COR000216234
	RCRA NonGen / NLR:			
	Date form received by agence	y:11/24/2009		
	Facility name:	FERRERO I-25 CHRYSLER JEEP DODGE		
	Facility address:	4040 BYRD DR		
		LOVELAND, CO 80538		
	EPA ID:	COR000216234		
	Mailing address:	BYRD DR		
		LOVELAND, CO 80538		
	Contact:	JAMES M ROWELL		
	Contact address:	BYRD DR		
		LOVELAND, CO 80538		
	Contact country:	US		
	Contact telephone:	(970) 667-4433 217		
	Telephone ext.: Contact email:			
		Not reported		
	EPA Region: Classification:	08 Non-Generator		
			a hazardaya waata	
	Description:	Handler: Non-Generators do not presently generat	e nazaruous wasie	
	Owner/Operator Summary:			
	Owner/operator name:	FERRERO I-25 CHRYSLER JEEP DODGE		
	Owner/operator address:	BYRD DR		
		LOVELAND, CO 80538		
	Owner/operator country:	US		
	Owner/operator telephone:	(970) 667-4433		
	Legal status:	Private		
	Owner/Operator Type:	Operator		
	Owner/Op start date:	03/26/2007		
	Owner/Op end date:	Not reported		
	Owner/operator name:	ROBERT FERRERO		

EDR ID Number

Database(s) **EPA ID Number** 

1010314591

## FERRERO I-25 CHRYSLER JEEP DODGE (Continued)

LOVELAND, CO 80538         Owner/operator country:       US         Owner/operator telephone:       (970) 667-4433         Legal status:       Private         Owner/Operator Type:       Owner         Owner/Op start date:       03/26/2007         Owner/Op end date:       Not reported         Owner/Op end date:       RYAN FERRERO         Owner/operator address:       BYRD DR         LOVELAND, CO 80538       Owner/operator country:	
Owner/operator telephone:(970) 667-4433Legal status:PrivateOwner/Operator Type:OwnerOwner/Op start date:03/26/2007Owner/Op end date:Not reportedOwner/operator name:RYAN FERREROOwner/operator address:BYRD DRLOVELAND, CO 80538	
Legal status:PrivateOwner/Operator Type:OwnerOwner/Op start date:03/26/2007Owner/Op end date:Not reportedOwner/operator name:RYAN FERREROOwner/operator address:BYRD DRLOVELAND, CO 80538	
Owner/Operator Type:       Owner         Owner/Op start date:       03/26/2007         Owner/Op end date:       Not reported         Owner/operator name:       RYAN FERRERO         Owner/operator address:       BYRD DR         LOVELAND, CO 80538	
Owner/Op start date:       03/26/2007         Owner/Op end date:       Not reported         Owner/operator name:       RYAN FERRERO         Owner/operator address:       BYRD DR         LOVELAND, CO 80538	
Owner/Op end date:     Not reported       Owner/operator name:     RYAN FERRERO       Owner/operator address:     BYRD DR       LOVELAND, CO 80538	
Owner/operator name:RYAN FERREROOwner/operator address:BYRD DRLOVELAND, CO 80538	
Owner/operator address: BYRD DR LOVELAND, CO 80538	
LOVELAND, CO 80538	
Owner/operator country: US	
Owner/operator telephone: (970) 667-4433	
Legal status: Private	
Owner/Operator Type: Owner	
Owner/Op start date: 07/21/2008	
Owner/Op end date: Not reported	
Handler Activities Summary:	
U.S. importer of hazardous waste: No	
Mixed waste (haz. and radioactive): No	
Recycler of hazardous waste: No	
Transporter of hazardous waste: No	
Treater, storer or disposer of HW: No	
Underground injection activity: No	
On-site burner exemption: No	
Furnace exemption: No Used oil fuel burner: No	
Used oil processor: No	
User oil refiner: No	
Used oil fuel marketer to burner: No	
Used oil Specification marketer: No	
Used oil transfer facility: No	
Used oil transporter: No	
Historical Generators:	
Date form received by agency:07/21/2008	
Site name: FERRERO I-25 CHRYSLER JEEP DODGE	
Classification: Small Quantity Generator	
Date form received by agency: 03/26/2007	
Site name: FERRERO I-25 CHRYSLER JEEP DODGE	
Classification: Conditionally Exempt Small Quantity Generator	
Violation Status: No violations found	
NICK DAVIDSON INC (GEBHART CHEVROLET DLR) RCRA-CESQG 1	1010562485
	COR0002183
LOVELAND, CO 80538	
RCRA-CESQG:	
Date form received by agency: 10/17/2012	
Facility name: NICK DAVIDSON INC (GEBHART CHEVROLET DLR)	
Facility address: 3880 TEST CIR	
LOVELAND, CO 80538	

COR000218321

TEST CIR

EPA ID:

Mailing address:

COR000218321

MAP FINDINGS
--------------

#### EDR ID Number

Database(s) EPA ID Number

## NICK DAVIDSON INC (GEBHART CHEVROLET DLR) (Continued)

-	
Constants	LOVELAND, CO 80538
Contact:	MARTY CHRISTENSEN
Contact address:	
Constant country in	LOVELAND, CO 80538
Contact country:	US (072) 007 0070
Contact telephone:	(970) 667-3970
Contact email:	Not reported
EPA Region:	08
Classification: Description:	Conditionally Exempt Small Quantity Generator Handler: generates 100 kg or less of hazardous waste per calendar month, and accumulates 1000 kg or less of hazardous waste per calendar month, and accumulates 1000 kg or less of hazardous waste per calendar month, and accumulates at any time: 1 kg or less of acutely hazardous waste; or 100 kg or less of any residue or contaminated soil, waste or other debris resulting from the cleanup of a spill, into or on any land or water, of acutely hazardous waste; or generates 100 kg or less of any residue or contaminated soil, waste or other debris resulting from the cleanup of a spill, into or on any land or water, of acutely hazardous waste during any calendar month, and accumulates at any time: 1 kg or less of acutely hazardous waste; or 100 kg or less of any residue or contaminated soil, waste or other debris resulting from the cleanup of a spill, into or on any land or water, of acutely hazardous waste during any calendar month, and accumulates at any time: 1 kg or less of acutely hazardous waste; or 100 kg or less of any residue or contaminated soil, waste or other debris resulting from the cleanup of a spill, into or on any land or water, of acutely
	hazardous waste
Owner/Operator Summary:	
Owner/operator name:	NICK DAVIDSON INC-GEBHART
Owner/operator address:	TEST CIR
	LOVELAND, CO 80538
Owner/operator country:	US
Owner/operator telephone:	(970) 667-3970
Legal status:	Private
Owner/Operator Type:	Operator
Owner/Op start date:	12/13/2007
Owner/Op end date:	Not reported
owner/op end date.	Notreponed
Owner/operator name:	NICK DAVIDSON INC-GEBHART
Owner/operator address:	TEST CIR
·	LOVELAND, CO 80538
Owner/operator country:	US
Owner/operator telephone:	(970) 667-3970
Legal status:	Private
Owner/Operator Type:	Owner
Owner/Op start date:	12/13/2007
Owner/Op end date:	Not reported
Handler Activities Summary:	
U.S. importer of hazardous wa	aste: No
Mixed waste (haz. and radioa	
Recycler of hazardous waste:	
Transporter of hazardous was	
Treater, storer or disposer of	
Underground injection activity	
On-site burner exemption:	No
Furnace exemption:	No
Used oil fuel burner:	No
Used oil processor:	No

		MAP FINDINGS		
Map ID Direction	۲			EDR ID Number
Distance Distance (f	it.)Site		Database(s)	EPA ID Number
	NICK DAVIDSON INC (GEBHART (	CHEVROLET DLR) (Continued)		1010562485
				1010002400
	User oil refiner: Used oil fuel marketer to burne	no r: No		
	Used oil Specification marketer			
	Used oil transfer facility:	No		
	Used oil transporter:	No		
	. Waste code:	D001		
	. Waste name:	IGNITABLE WASTE		
	Historical Generators:			
	Date form received by agency:			
		NICK DAVIDSON INC (GEBHART CHEVROLET DLR)		
	Classification:	Conditionally Exempt Small Quantity Generator		
	. Waste code:	D001		
	. Waste name:	IGNITABLE WASTE		
	Violation Status:	No violations found		
16	CARMAX #7258 3655 BYRD DR LOVELAND, CO 80538		CO AST	A100416170 N/A
	AST:			
		19662		
	Owner:			
		21094		
	Owner Name:	Carmax Auto Superstores West Coast		
		12800 Tuckahoe Creek Pkwy		
	, i	Richmond, VA 23238		
	Owner County:	Henrico		
	Tank Tag:	19628-3		
	-	Currently In Use		
	Date Tank Installed:	Not reported		
	Tank Age:	Not reported		
	Tank Contents:	Lube Oil		
	Tank Contents:	Lube Oil AST		
	Tank Contents: Tank Type:			
	Tank Contents: Tank Type: Tank Tag: Tank Status:	AST 19662-2 Currently In Use		
	Tank Contents: Tank Type: Tank Tag: Tank Status: Date Tank Installed:	AST 19662-2 Currently In Use Not reported		
	Tank Contents: Tank Type: Tank Tag: Tank Status: Date Tank Installed: Tank Age:	AST 19662-2 Currently In Use Not reported Not reported		
	Tank Contents: Tank Type: Tank Tag: Tank Status: Date Tank Installed: Tank Age: Tank Contents:	AST 19662-2 Currently In Use Not reported		
	Tank Contents: Tank Type: Tank Tag: Tank Status: Date Tank Installed: Tank Age: Tank Contents: Tank Type: Tank Tag:	AST 19662-2 Currently In Use Not reported Not reported Waste Oil		
	Tank Contents: Tank Type: Tank Tag: Tank Status: Date Tank Installed: Tank Age: Tank Contents: Tank Type: Tank Tag: Tank Status:	AST 19662-2 Currently In Use Not reported Not reported Waste Oil AST 19662-4 Not Regulated		
	Tank Contents: Tank Type: Tank Tag: Tank Status: Date Tank Installed: Tank Age: Tank Contents: Tank Contents: Tank Type: Tank Tag: Tank Status: Date Tank Installed:	AST 19662-2 Currently In Use Not reported Waste Oil AST 19662-4 Not Regulated Not reported		
	Tank Contents: Tank Type: Tank Tag: Tank Status: Date Tank Installed: Tank Age: Tank Contents: Tank Contents: Tank Type: Tank Tag: Tank Status: Date Tank Installed: Tank Age:	AST 19662-2 Currently In Use Not reported Not reported Waste Oil AST 19662-4 Not Regulated		

Click here for COSTIS:

Mar ID		MAP FINDINGS			
Map ID Direction					EDR ID Number
Distance Distance (ft.)Site					EPA ID Number
16	CARMAX #7258 3655 BYRD DR LOVELAND, CO 80538			CO UST	U004228055 N/A
	CO UST: Facility ID:	19662			
	Owner: Owner Id:	21094			

Carmax Auto Superstores West Coast

Gasoline - Unleaded Regular (RUL)

12800 Tuckahoe Creek Pkwy

Richmond, VA 23238

Henrico

19662-1

UST

Currently In Use

Not reported Not reported

Click here for COSTIS:

Owner Name:

Owner Address: Owner City/State/Zip:

Owner County:

Tank Tag:

Tank Age: Tank Chemical:

Tank Type:

Tank Status:

Date Tank Installed:

#### 17 BEST BUY STORE #693 6075 SKYPOND DR LOVELAND, CO 80537

RCRA NonGen / NLR 1010314620 COR000216598

RCRA NonGen / NLR: Date form received by agency: 04/26/2007 Facility name: BEST BUY STORE #693 Facility address: 6075 SKYPOND DR LOVELAND, CO 80537 EPA ID: COR000216598 Mailing address: SKYPOND DR LOVELAND, CO 80537 Contact: TIM DUNN Contact address: PENN AVENUE SOUTH BLDG 6 RICHFIELD, MN 55423 Contact country: US Contact telephone: (612) 291-3406 Contact email: Not reported EPA Region: 80 Classification: Non-Generator Description: Handler: Non-Generators do not presently generate hazardous waste Owner/Operator Summary: POAG & MCEWEN LIFESTYLE CENTERS-CENTERRA Owner/operator name: Owner/operator address: POLAR AVE SUITE 850 MEMPHIS, TN 38119 Owner/operator country: US Owner/operator telephone: (901) 761-7604 Legal status: Private Owner/Operator Type: Owner 04/26/2007 Owner/Op start date: Owner/Op end date: Not reported Owner/operator name: **BEST BUY STORE #693** Owner/operator address: SKYPOND DR

LOVELAND, CO 80537

17

### EDR ID Number

Database(s) E

EPA ID Number

Ouror/constant and the	iued)		10103146
Owner/operator country:	US		
Owner/operator telephone:	Not rep		
Legal status:	Private		
Owner/Operator Type: Owner/Op start date:	Operat 04/26/2		
Owner/Op end date:	Not rep	Joned	
Handler Activities Summary:			
U.S. importer of hazardous w	vaste: I	No	
Mixed waste (haz. and radioa		No	
Recycler of hazardous waste		No	
Transporter of hazardous was		No	
Treater, storer or disposer of		No	
Underground injection activity	y: I	No	
On-site burner exemption:	1	No	
Furnace exemption:	1	No	
Used oil fuel burner:		No	
Used oil processor:	1	No	
User oil refiner:		No	
Used oil fuel marketer to burr	ner: I	No	
Used oil Specification market	ter: I	No	
Used oil transfer facility:		No	
Used oil transporter:	1	No	
. Waste code:	F010		
. Waste name:	QUEN	CHING BATH RESIDUES FROM OIL BATHS FROM METAL HEA	T TREATIN
	OPER	ATIONS IN WHICH CYANIDES ARE USED IN THE PROCESS.	
. Waste code:	F011		
. Waste code: . Waste name:	SPEN	CYANIDE SOLUTIONS FROM SLAT BATH POT CLEANING FF	ROM METAL
	SPENT TREAT		ROM METAL
. Waste name: Violation Status:	SPENT TREAT	TING OPERATIONS. ations found	
. Waste name: Violation Status: MACYS WEST #17221	SPENT TREAT	TING OPERATIONS. ations found RCRA-CESQG	10103144
. Waste name: Violation Status: MACYS WEST #17221 1995 SKYPOND DR	SPENT TREAT	TING OPERATIONS. ations found	10103144
. Waste name: Violation Status: MACYS WEST #17221 1995 SKYPOND DR OVELAND, CO 80538	SPENT TREAT	TING OPERATIONS. ations found RCRA-CESQG	10103144
. Waste name:	SPENT TREAT	TING OPERATIONS. ations found RCRA-CESQG CA HAZNET	10103144
. Waste name: Violation Status: MACYS WEST #17221 5995 SKYPOND DR OVELAND, CO 80538 RCRA-CESQG:	SPEN TREAT No viol	TING OPERATIONS. ations found RCRA-CESQG CA HAZNET	10103144
. Waste name: Violation Status: MACYS WEST #17221 3995 SKYPOND DR OVELAND, CO 80538 RCRA-CESQG: Date form received by agency	SPEN TREAT No viol	TING OPERATIONS. ations found RCRA-CESQG CA HAZNET 2006	10103144
. Waste name: Violation Status: MACYS WEST #17221 995 SKYPOND DR OVELAND, CO 80538 RCRA-CESQG: Date form received by agency Facility name:	SPEN TREAT No viol	TING OPERATIONS. ations found RCRA-CESQG CA HAZNET 2006 S WEST #17221	10103144
. Waste name: Violation Status: MACYS WEST #17221 5995 SKYPOND DR OVELAND, CO 80538 RCRA-CESQG: Date form received by agency Facility name:	SPEN TREAT No viol :y: 11/06/2 MACY 5995 S LOVEL	TING OPERATIONS. ations found RCRA-CESQG CA HAZNET 2006 S WEST #17221 SKYPOND DR JAND, CO 80538	10103144
. Waste name: Violation Status: MACYS WEST #17221 5995 SKYPOND DR OVELAND, CO 80538 RCRA-CESQG: Date form received by agenc; Facility name: Facility address:	SPEN TREAT No viol Sy: 11/06/2 MACY 5995 S LOVEL COR00	TING OPERATIONS. ations found RCRA-CESQG CA HAZNET 2006 S WEST #17221 SKYPOND DR	10103144
. Waste name: Violation Status: MACYS WEST #17221 5995 SKYPOND DR OVELAND, CO 80538 RCRA-CESQG: Date form received by agency Facility name: Facility address: EPA ID:	SPENT TREAT No viol 2007 Sy: 11/06/2 MACY 5995 S LOVEL COROC SKYPC	TING OPERATIONS. ations found RCRA-CESQG CA HAZNET 2006 S WEST #17221 SKYPOND DR JAND, CO 80538 J00214890 DND DR	10103144
. Waste name: Violation Status: MACYS WEST #17221 5995 SKYPOND DR OVELAND, CO 80538 RCRA-CESQG: Date form received by agency Facility name: Facility address: EPA ID: Mailing address:	SPENT TREAT No viol 2007 Sy: 11/06/2 MACY 5995 S LOVEL COROC SKYPC LOVEL	TING OPERATIONS. ations found RCRA-CESQG CA HAZNET 2006 S WEST #17221 SKYPOND DR AND, CO 80538 00214890 DND DR AND, CO 80538	10103144
. Waste name: Violation Status: MACYS WEST #17221 5995 SKYPOND DR OVELAND, CO 80538 RCRA-CESQG: Date form received by agency Facility name: Facility address: EPA ID: Mailing address: Contact:	SPENT TREAT No viol 2007 System Source Source Strevent St	TING OPERATIONS. ations found RCRA-CESQG CA HAZNET 2006 S WEST #17221 SKYPOND DR AND, CO 80538 00214890 DND DR AND, CO 80538 E BENNETT	10103144
. Waste name: Violation Status: MACYS WEST #17221 1995 SKYPOND DR OVELAND, CO 80538 RCRA-CESQG: Date form received by agency Facility name: Facility address: EPA ID: Mailing address:	SPENT TREAT No viol 2995 S LOVEL COROO SKYPO LOVEL STEVE N MISS	TING OPERATIONS. ations found RCRA-CESQG CA HAZNET 2006 S WEST #17221 SKYPOND DR AND, CO 80538 00214890 DND DR AND, CO 80538 E BENNETT SION RD	10103144
. Waste name: Violation Status: MACYS WEST #17221 1995 SKYPOND DR OVELAND, CO 80538 RCRA-CESQG: Date form received by agency Facility name: Facility address: EPA ID: Mailing address: Contact: Contact: Contact address:	SPENT TREAT No viol 2995 S LOVEL COROO SKYPO LOVEL STEVE N MISS LOS A	TING OPERATIONS. ations found RCRA-CESQG CA HAZNET 2006 S WEST #17221 SKYPOND DR AND, CO 80538 00214890 DND DR AND, CO 80538 E BENNETT	10103144
. Waste name: Violation Status: MACYS WEST #17221 995 SKYPOND DR OVELAND, CO 80538 RCRA-CESQG: Date form received by agency Facility name: Facility address: EPA ID: Mailing address: Contact: Contact address: Contact country:	SPENT TREAT No viol 2007 System 2007 NACY 2007 SKYPC LOVEL STEVE N MISS LOS A US	TING OPERATIONS. ations found RCRA-CESQG CA HAZNET 2006 S WEST #17221 SKYPOND DR AND, CO 80538 20214890 DND DR AND, CO 80538 E BENNETT SION RD NGELES, CA 90031	10103144
. Waste name: Violation Status: MACYS WEST #17221 995 SKYPOND DR OVELAND, CO 80538 RCRA-CESQG: Date form received by agency Facility name: Facility address: EPA ID: Mailing address: Contact: Contact address: Contact country: Contact telephone:	SPENT TREAT No viol 259: 11/06/2 MACY 5995 S LOVEL CORO SKYPC LOVEL STEVE N MISS LOS A US (323) 2	TING OPERATIONS. ations found RCRA-CESQG CA HAZNET 2006 S WEST #17221 KYPOND DR AND, CO 80538 00214890 DND DR AND, CO 80538 E BENNETT SION RD NGELES, CA 90031	10103144
. Waste name: Violation Status: ACYS WEST #17221 995 SKYPOND DR OVELAND, CO 80538 RCRA-CESQG: Date form received by agency Facility name: Facility address: EPA ID: Mailing address: Contact: Contact address: Contact country: Contact country: Contact telephone: Contact email:	SPENT TREAT No viol 2595 S LOVEL COROC SKYPC LOVEL STEVE N MISS LOS A US (323) 2 Not rep	TING OPERATIONS. ations found RCRA-CESQG CA HAZNET 2006 S WEST #17221 KYPOND DR AND, CO 80538 00214890 DND DR AND, CO 80538 E BENNETT SION RD NGELES, CA 90031	10103144
. Waste name: Violation Status: ACYS WEST #17221 995 SKYPOND DR OVELAND, CO 80538 RCRA-CESQG: Date form received by agency Facility name: Facility address: EPA ID: Mailing address: Contact: Contact address: Contact country: Contact country: Contact telephone: Contact mail: EPA Region:	SPENT TREAT No viol 2595 S LOVEL COROO SKYPO LOVEL STEVE N MISS LOS A US (323) 2 Not rep 08	TING OPERATIONS. ations found RCRA-CESQG CA HAZNET 2006 S WEST #17221 KYPPOND DR AND, CO 80538 J0214890 DND DR AND, CO 80538 E BENNETT SION RD NGELES, CA 90031 227-2488 ported	10103144
. Waste name: Violation Status: MACYS WEST #17221 995 SKYPOND DR OVELAND, CO 80538 RCRA-CESQG: Date form received by agency Facility name: Facility address: EPA ID: Mailing address: Contact: Contact: Contact country: Contact telephone: Contact telephone: Contact email: EPA Region: Classification:	SPENT TREAT No viol 2015 Sy: 11/06/2 MACY 5995 S LOVEL CORO SKYPC LOVEL STEVE N MISS LOS A US (323) 2 Not rep 08 Conditi	RCRA-CESQG CA HAZNET 2006 S WEST #17221 SKYPOND DR AND, CO 80538 J0214890 DND DR AND, CO 80538 E BENNETT SION RD NGELES, CA 90031 227-2488 ported	10103144
. Waste name: Violation Status: MACYS WEST #17221 1995 SKYPOND DR OVELAND, CO 80538 RCRA-CESQG: Date form received by agency Facility name: Facility address: EPA ID: Mailing address: Contact: Contact: Contact country: Contact telephone: Contact telephone: Contact email: EPA Region:	SPENT TREAT No viol 2015 Sy: 11/06/2 MACY 5995 S LOVEL CORO SKYPC LOVEL STEVE N MISS LOS A US (323) 2 Not rep 08 Conditi Handle	TING OPERATIONS. ations found RCRA-CESQG CA HAZNET 2006 S WEST #17221 SKYPOND DR AND, CO 80538 00214890 DND DR AND, CO 80538 E BENNETT SION RD NGELES, CA 90031 227-2488 borted tionally Exempt Small Quantity Generator er: generates 100 kg or less of hazardous waste per calendar	10103144 COR0002
. Waste name: Violation Status: MACYS WEST #17221 1995 SKYPOND DR OVELAND, CO 80538 RCRA-CESQG: Date form received by agency Facility name: Facility address: EPA ID: Mailing address: Contact: Contact: Contact country: Contact telephone: Contact telephone: Contact email: EPA Region: Classification:	SPENT TREAT No viol 2015 Sy: 11/06/2 MACY 5995 S LOVEL CORO SKYPO LOVEL STEVE N MISS LOS A US (323) 2 Not rep 08 Conditi Handle month,	RCRA-CESQG CA HAZNET 2006 S WEST #17221 SKYPOND DR AND, CO 80538 J0214890 DND DR AND, CO 80538 E BENNETT SION RD NGELES, CA 90031 227-2488 ported	10103144 COR0002

waste; or 100 kg or less of any residue or contaminated soil, waste or other debris resulting from the cleanup of a spill, into or on any land or water, of acutely hazardous waste; or generates 100 kg or less of any residue or contaminated soil, waste or other debris resulting from the cleanup of a spill, into or on any land or water, of acutely

Map ID Direction Distance Distance (ft.)Site

MACYS WEST #17221 (Continued)

EDR ID Number

Database(s) EPA ID Number

	hazardous waste during any calendar month, and accumulates at any time: 1 kg or less of acutely hazardous waste; or 100 kg or less of any residue or contaminated soil, waste or other debris resulting from the cleanup of a spill, into or on any land or water, of acutely hazardous waste
Owner/Operator Summary:	
Owner/operator name:	FEDERATED DEPARTMENT STORES
Owner/operator address:	W SEVENTH ST
	CINCINNATI, OH 45202
Owner/operator country:	US
Owner/operator telephone:	Not reported
Legal status:	Private
Owner/Operator Type:	Owner
Owner/Op start date:	11/06/2006
Owner/Op end date:	Not reported
Owner/operator name:	MACYS WEST #17221
Owner/operator address:	SKYPOND DR
	LOVELAND, CO 80538
Owner/operator country:	US
Owner/operator telephone:	Not reported
Legal status:	Private
Owner/Operator Type:	Operator
Owner/Op start date: Owner/Op end date:	11/06/2006 Not reported
Owner/Op start date: Owner/Op end date: Handler Activities Summary: U.S. importer of hazardous w Mixed waste (haz. and radio Recycler of hazardous wast Transporter of hazardous wast Treater, storer or disposer o Underground injection activi On-site burner exemption: Furnace exemption: Used oil fuel burner: Used oil fuel burner: Used oil processor: User oil refiner: Used oil fuel marketer to bur Used oil Specification marke Used oil transfer facility:	1/06/2006         Not reported         waste:       No         bactive):       No         e:       No         aste:       No         f HW:       No         No       No
Owner/Op start date: Owner/Op end date: Handler Activities Summary: U.S. importer of hazardous w Mixed waste (haz. and radio Recycler of hazardous wast Transporter of hazardous wast Trater, storer or disposer o Underground injection activi On-site burner exemption: Furnace exemption: Used oil fuel burner: Used oil fuel burner: Used oil processor: User oil refiner: Used oil fuel marketer to bur Used oil specification marke Used oil transfer facility: Used oil transporter:	11/06/2006         Not reported         waste:       No         bactive):       No         e:       No         aste:       No         f HW:       No         No       No
Owner/Op start date: Owner/Op end date: Handler Activities Summary: U.S. importer of hazardous w Mixed waste (haz. and radio Recycler of hazardous wast Transporter of hazardous wast Treater, storer or disposer o Underground injection activi On-site burner exemption: Furnace exemption: Used oil fuel burner: Used oil fuel burner: Used oil processor: User oil refiner: Used oil fuel marketer to bur Used oil Specification marke Used oil transfer facility:	1/06/2006         Not reported         waste:       No         bactive):       No         e:       No         aste:       No         f HW:       No         No       No
Owner/Op start date: Owner/Op end date: Handler Activities Summary: U.S. importer of hazardous w Mixed waste (haz. and radio Recycler of hazardous wast Transporter of hazardous wast Treater, storer or disposer o Underground injection activi On-site burner exemption: Furnace exemption: Used oil fuel burner: Used oil fuel burner: Used oil processor: User oil refiner: Used oil fuel marketer to bur Used oil specification marke Used oil transfer facility: Used oil transporter:	1/06/2006         Not reported         waste:       No         bactive):       No         e:       No         aste:       No         f HW:       No         No       No         D001       Dot
Owner/Op start date: Owner/Op end date: Handler Activities Summary: U.S. importer of hazardous w Mixed waste (haz. and radio Recycler of hazardous wast Transporter of hazardous wast Treater, storer or disposer o Underground injection activi On-site burner exemption: Furnace exemption: Used oil fuel burner: Used oil fuel burner: Used oil fuel burner: Used oil refiner: Used oil refiner: Used oil fuel marketer to bur Used oil specification market Used oil transfer facility: Used oil transporter: . Waste code: . Waste name:	1/06/2006         Not reported         waste:       No         waste:       No         aste:       No         f HW:       No         No       No         Doo1       IGNITABLE WASTE
Owner/Op start date: Owner/Op end date: Handler Activities Summary: U.S. importer of hazardous waste And waste (haz. and radio Recycler of hazardous waste Transporter of hazardous waste Transporter of hazardous waste Treater, storer or disposer o Underground injection activi On-site burner exemption: Furnace exemption: Used oil fuel burner: Used oil fuel burner: Used oil fuel burner: Used oil fuel marketer to bur Used oil specification market Used oil transfer facility: Used oil transporter: . Waste code: . Waste name: Violation Status:	1/06/2006         Not reported         waste:       No         waste:       No         e:       No         aste:       No         f HW:       No         No       No         Noistions found

Map ID Direction Distance Distance (ft.)Site

EDR ID Number

Database(s) EPA ID Number

1010314475

### MACYS WEST #17221 (Continued)

CYS WEST #1/221 (	Continued)
GEPAID:	COR000214890
Contact:	STEVE BENNETT
Telephone:	3233222488
Mailing Name:	Not reported
Mailing Address:	5995 SKYPOND DR
Mailing City,St,Zip:	LOVELAND, CO 805380000
Gen County:	Not reported
TSD EPA ID:	NED981723513
TSD County:	Not reported
Waste Category:	Not reported
Disposal Method:	Storage, Bulking, And/Or Transfer Off SiteNo Treatment/Reovery
	(H010-H129) Or (H131-H135)
Tons:	0.275
Cat Decode:	Not reported
Method Decode:	Storage, Bulking, And/Or Transfer Off SiteNo Treatment/Reovery
	(H010-H129) Or (H131-H135)
Facility County:	99
r donity obditty.	
envid:	1010314475
Year:	2009
GEPAID:	COR000214890
Contact:	STEVE BENNETT
Telephone:	3233222488
Mailing Name:	Not reported
Mailing Address:	5995 SKYPOND DR
Mailing City, St, Zip:	LOVELAND, CO 805380000
Gen County:	Not reported
TSD EPA ID:	UTD981552177
TSD County:	Not reported
Waste Category:	Not reported
Disposal Method:	IncinerationThermal Destruction Other Than Use As A Fuel
Tons:	0.1
Cat Decode:	Not reported
Method Decode:	IncinerationThermal Destruction Other Than Use As A Fuel
Facility County:	99
envid:	1010314475
Year:	2009
GEPAID:	COR000214890
Contact:	STEVE BENNETT
Telephone:	3233222488
Mailing Name:	Not reported
Mailing Address:	5995 SKYPOND DR
Mailing City, St, Zip:	LOVELAND, CO 805380000
Gen County:	Not reported
TSD EPA ID:	NED981723513
TSD County:	Not reported
Waste Category:	•
Waste Category: Disposal Method:	Not reported
Disposal Method:	Not reported IncinerationThermal Destruction Other Than Use As A Fuel
Disposal Method: Tons:	Not reported IncinerationThermal Destruction Other Than Use As A Fuel 0.3
Disposal Method: Tons: Cat Decode:	Not reported IncinerationThermal Destruction Other Than Use As A Fuel 0.3 Not reported
Disposal Method: Tons: Cat Decode: Method Decode:	Not reported IncinerationThermal Destruction Other Than Use As A Fuel 0.3
Disposal Method: Tons: Cat Decode:	Not reported IncinerationThermal Destruction Other Than Use As A Fuel 0.3 Not reported IncinerationThermal Destruction Other Than Use As A Fuel
Disposal Method: Tons: Cat Decode: Method Decode:	Not reported IncinerationThermal Destruction Other Than Use As A Fuel 0.3 Not reported IncinerationThermal Destruction Other Than Use As A Fuel
Disposal Method: Tons: Cat Decode: Method Decode: Facility County:	Not reported IncinerationThermal Destruction Other Than Use As A Fuel 0.3 Not reported IncinerationThermal Destruction Other Than Use As A Fuel 99
Disposal Method: Tons: Cat Decode: Method Decode: Facility County: envid:	Not reported IncinerationThermal Destruction Other Than Use As A Fuel 0.3 Not reported IncinerationThermal Destruction Other Than Use As A Fuel 99

Map ID Direction Distance Distance (ft.)Site

EDR ID Number

Database(s) EPA ID Number

1010314475

### MACYS WEST #17221 (Continued)

Contact: Telephone: Mailing Name: Mailing Address: Mailing City,St,Zip: Gen County: TSD EPA ID: TSD County: Waste Category: Disposal Method: Tons: Cat Decode: Method Decode: Facility County:	STEVE BENNETT 3233222488 Not reported 5995 SKYPOND DR LOVELAND, CO 805380000 Not reported UTD981552177 Not reported IncinerationThermal Destruction Other Than Use As A Fuel 0.49935 Not reported IncinerationThermal Destruction Other Than Use As A Fuel 99
envid: Year: GEPAID: Contact: Telephone: Mailing Name: Mailing Address: Mailing City,St,Zip: Gen County: TSD EPA ID: TSD County: Waste Category: Disposal Method: Tons: Cat Decode: Method Decode: Facility County:	1010314475 2007 COR000214890 STEVE BENNETT 3233222488 Not reported 5995 SKYPOND DR LOVELAND, CO 805380000 Not reported UTD981552177 Not reported UTD981552177 Not reported IncinerationThermal Destruction Other Than Use As A Fuel 0.1 Not reported IncinerationThermal Destruction Other Than Use As A Fuel 99

<u>Click this hyperlink</u> while viewing on your computer to access additional CA\_HAZNET: detail in the EDR Site Report.

PORTRAIT INNOVATIONS 5943 SKY POND DR STE E136 LOVELAND, CO 80538	RCRA-C	ESQG	1010314452 COR000214619
RCRA-CESQG:			
Date form received by agend	cv: 04/01/2008		
Facility name:	PORTRAIT INNOVATIONS		
Facility address:	5943 SKY POND DR STE E136		
	LOVELAND, CO 80538		
EPA ID:	COR000214619		
Mailing address:	AYRSLEY TOWN BLVD SUITE 200		
3	CHARLOTTE, NC 28273		
Contact:	DANNA BROOM		
Contact address:	AYRSLEY TOWN BLVD SUITE 200		
	CHARLOTTE, NC 28273		
Contact country:	US		
Contact telephone:	(704) 499-9300		
Contact email:	Not reported		
EPA Region:	08		
Classification:	Conditionally Exempt Small Quantity Generator		
Description:	Handler: generates 100 kg or less of hazardous waste per calend	lar	
	month, and accumulates 1000 kg or less of hazardous waste at a	ny time;	

PORTRAIT INNOVATIONS

PORTRAIT INNOVATIONS

SKY POND DR SUITE E136 LOVELAND, CO 80538

CHARLOTTE, NC 28277

(704) 499-9300

US

US

Private

Operator

09/27/2006

Not reported

Private

Owner

09/27/2006

Not reported

Not reported

AYERSLEY TOWN BLVD SUITE 200

EDR ID Number

EPA ID Number

Database(s)

#### PORTRAIT INNOVATIONS (Continued)

or generates 1 kg or less of acutely hazardous waste per calendar month, and accumulates at any time: 1 kg or less of acutely hazardous waste; or 100 kg or less of any residue or contaminated soil, waste or other debris resulting from the cleanup of a spill, into or on any land or water, of acutely hazardous waste; or generates 100 kg or less of any residue or contaminated soil, waste or other debris resulting from the cleanup of a spill, into or on any land or water, of acutely hazardous waste during any calendar month, and accumulates at any time: 1 kg or less of acutely hazardous waste; or 100 kg or less of any residue or contaminated soil, waste or other debris resulting from the cleanup of a spill, into or on any land or water, of acutely hazardous waste

Owner/Operator Summary:	
Owner/operator name:	
Owner/operator address:	

Owner/operator country: Owner/operator telephone: Legal status: Owner/Operator Type: Owner/Op start date: Owner/Op end date:

Owner/operator name: Owner/operator address:

Owner/operator country: Owner/operator telephone: Legal status: Owner/Operator Type: Owner/Op start date: Owner/Op end date:

Handler Activities Summary:

U.S. importer of hazardous wa	ste: No
Mixed waste (haz. and radioad	tive): No
Recycler of hazardous waste:	No
Transporter of hazardous was	te: No
Treater, storer or disposer of H	IW: No
Underground injection activity:	No
On-site burner exemption:	No
Furnace exemption:	No
Used oil fuel burner:	No
Used oil processor:	No
User oil refiner:	No
Used oil fuel marketer to burne	er: No
Used oil Specification markete	r: No
Used oil transfer facility:	No
Used oil transporter:	No
. Waste code:	D011

. Waste name: SILVER

Historical Generators:

Date form received by agency: 09/11/2007

TC4708388.8s Page 101 of 169

18

EDR ID Number

Site	Database(s)	
PORTRAIT INNOVATIONS (C	continued)	1010314452
Site name: Classification:	PORTRAIT INNOVATIONS Small Quantity Generator	
	Dolla	
. Waste code: . Waste name:	D011 SILVER	
. Waste fiditie.	SIEVER	
Date form received by age		
Site name:	PORTRAIT INNOVATIONS	
Classification:	Small Quantity Generator	
. Waste code:	D011	
. Waste name:	SILVER	
Date form received by age	2001/10/2006	
Site name:	PORTRAIT INNOVATIONS	
Classification:	Small Quantity Generator	
. Waste code:		
. Waste name:	SILVER	
Violation Status:	No violations found	
		1008194858
725 ROCKY MTN AVE OVELAND, CO 80538		COR00021079
OVELAND, CO 80538 RCRA-SQG:	ency: 04/20/2012	
OVELAND, CO 80538 RCRA-SQG: Date form received by age		
OVELAND, CO 80538 RCRA-SQG:	ency: 04/20/2012 TARGET STORE #T1178 1725 ROCKY MTN AVE	
OVELAND, CO 80538 RCRA-SQG: Date form received by age Facility name: Facility address:	TARGET STORE #T1178 1725 ROCKY MTN AVE LOVELAND, CO 80538	
OVELAND, CO 80538 RCRA-SQG: Date form received by age Facility name: Facility address: EPA ID:	TARGET STORE #T1178 1725 ROCKY MTN AVE LOVELAND, CO 80538 COR000210799	
OVELAND, CO 80538 RCRA-SQG: Date form received by age Facility name: Facility address:	TARGET STORE #T1178 1725 ROCKY MTN AVE LOVELAND, CO 80538 COR000210799 PO BOX 111	
OVELAND, CO 80538 RCRA-SQG: Date form received by age Facility name: Facility address: EPA ID:	TARGET STORE #T1178 1725 ROCKY MTN AVE LOVELAND, CO 80538 COR000210799	
OVELAND, CO 80538 RCRA-SQG: Date form received by age Facility name: Facility address: EPA ID: Mailing address:	TARGET STORE #T1178 1725 ROCKY MTN AVE LOVELAND, CO 80538 COR000210799 PO BOX 111 MINNEAPOLIS, MN 55440 STEVE MUSSER PO BOX 111	
OVELAND, CO 80538 RCRA-SQG: Date form received by age Facility name: Facility address: EPA ID: Mailing address: Contact: Contact: Contact address:	TARGET STORE #T1178 1725 ROCKY MTN AVE LOVELAND, CO 80538 COR000210799 PO BOX 111 MINNEAPOLIS, MN 55440 STEVE MUSSER PO BOX 111 MINNEAPOLIS, MN 55440	
OVELAND, CO 80538 RCRA-SQG: Date form received by age Facility name: Facility address: EPA ID: Mailing address: Contact: Contact address: Contact country:	TARGET STORE #T1178 1725 ROCKY MTN AVE LOVELAND, CO 80538 COR000210799 PO BOX 111 MINNEAPOLIS, MN 55440 STEVE MUSSER PO BOX 111 MINNEAPOLIS, MN 55440 US	
OVELAND, CO 80538 RCRA-SQG: Date form received by age Facility name: Facility address: EPA ID: Mailing address: Contact: Contact address: Contact country: Contact telephone:	TARGET STORE #T1178 1725 ROCKY MTN AVE LOVELAND, CO 80538 COR000210799 PO BOX 111 MINNEAPOLIS, MN 55440 STEVE MUSSER PO BOX 111 MINNEAPOLIS, MN 55440 US (800) 587-2228	
OVELAND, CO 80538 RCRA-SQG: Date form received by age Facility name: Facility address: EPA ID: Mailing address: Contact: Contact address: Contact country:	TARGET STORE #T1178 1725 ROCKY MTN AVE LOVELAND, CO 80538 COR000210799 PO BOX 111 MINNEAPOLIS, MN 55440 STEVE MUSSER PO BOX 111 MINNEAPOLIS, MN 55440 US (800) 587-2228 CORPORATE.COMPLIANCE@TARGET.COM 08	
OVELAND, CO 80538 RCRA-SQG: Date form received by age Facility name: Facility address: EPA ID: Mailing address: Contact: Contact address: Contact country: Contact telephone: Contact email: EPA Region: Land type:	TARGET STORE #T1178 1725 ROCKY MTN AVE LOVELAND, CO 80538 COR000210799 PO BOX 111 MINNEAPOLIS, MN 55440 STEVE MUSSER PO BOX 111 MINNEAPOLIS, MN 55440 US (800) 587-2228 CORPORATE.COMPLIANCE@TARGET.COM 08 Private	
OVELAND, CO 80538 RCRA-SQG: Date form received by age Facility name: Facility address: EPA ID: Mailing address: Contact: Contact address: Contact country: Contact telephone: Contact telephone: Contact email: EPA Region: Land type: Classification:	TARGET STORE #T1178 1725 ROCKY MTN AVE LOVELAND, CO 80538 COR000210799 PO BOX 111 MINNEAPOLIS, MN 55440 STEVE MUSSER PO BOX 111 MINNEAPOLIS, MN 55440 US (800) 587-2228 CORPORATE.COMPLIANCE@TARGET.COM 08 Private Small Quantity Generator	
OVELAND, CO 80538 RCRA-SQG: Date form received by age Facility name: Facility address: EPA ID: Mailing address: Contact: Contact address: Contact country: Contact telephone: Contact email: EPA Region: Land type:	TARGET STORE #T1178 1725 ROCKY MTN AVE LOVELAND, CO 80538 COR000210799 PO BOX 111 MINNEAPOLIS, MN 55440 STEVE MUSSER PO BOX 111 MINNEAPOLIS, MN 55440 US (800) 587-2228 CORPORATE.COMPLIANCE@TARGET.COM 08 Private Small Small Quantity Generator Handler: generates more than 100 and less than 1000 kg of hazardous	
OVELAND, CO 80538 RCRA-SQG: Date form received by age Facility name: Facility address: EPA ID: Mailing address: Contact: Contact address: Contact country: Contact telephone: Contact telephone: Contact email: EPA Region: Land type: Classification:	TARGET STORE #T1178 1725 ROCKY MTN AVE LOVELAND, CO 80538 COR000210799 PO BOX 111 MINNEAPOLIS, MN 55440 STEVE MUSSER PO BOX 111 MINNEAPOLIS, MN 55440 US (800) 587-2228 CORPORATE.COMPLIANCE@TARGET.COM 08 Private Small Quantity Generator	
OVELAND, CO 80538 RCRA-SQG: Date form received by age Facility name: Facility address: EPA ID: Mailing address: Contact: Contact address: Contact country: Contact telephone: Contact telephone: Contact email: EPA Region: Land type: Classification:	TARGET STORE #T1178 1725 ROCKY MTN AVE LOVELAND, CO 80538 COR000210799 PO BOX 111 MINNEAPOLIS, MN 55440 STEVE MUSSER PO BOX 111 MINNEAPOLIS, MN 55440 US (800) 587-2228 CORPORATE.COMPLIANCE@TARGET.COM 08 Private Small Small Quantity Generator Handler: generates more than 100 and less than 1000 kg of hazardous waste during any calendar month and accumulates less than 6000 kg of	COR0002107
OVELAND, CO 80538 RCRA-SQG: Date form received by age Facility name: Facility address: EPA ID: Mailing address: Contact: Contact address: Contact country: Contact telephone: Contact telephone: Contact email: EPA Region: Land type: Classification:	TARGET STORE #T1178 1725 ROCKY MTN AVE LOVELAND, CO 80538 COR000210799 PO BOX 111 MINNEAPOLIS, MN 55440 STEVE MUSSER PO BOX 111 MINNEAPOLIS, MN 55440 US (800) 587-2228 CORPORATE.COMPLIANCE@TARGET.COM 08 Private Small Small Quantity Generator Handler: generates more than 100 and less than 1000 kg of hazardous waste during any calendar month and accumulates less than 6000 kg of hazardous waste at any time; or generates 100 kg or less of hazardous	COR0002107
OVELAND, CO 80538 RCRA-SQG: Date form received by age Facility name: Facility address: EPA ID: Mailing address: Contact: Contact country: Contact country: Contact telephone: Contact email: EPA Region: Land type: Classification: Description:	TARGET STORE #T1178 1725 ROCKY MTN AVE LOVELAND, CO 80538 COR000210799 PO BOX 111 MINNEAPOLIS, MN 55440 STEVE MUSSER PO BOX 111 MINNEAPOLIS, MN 55440 US (800) 587-2228 CORPORATE.COMPLIANCE@TARGET.COM 08 Private Small Small Quantity Generator Handler: generates more than 100 and less than 1000 kg of hazardous waste during any calendar month and accumulates less than 6000 kg of hazardous waste at any time; or generates 100 kg or less of hazardous waste during any calendar month, and accumulates more than 1000 kg of	COR0002107
Overal AND, CO 80538 RCRA-SQG: Date form received by age Facility name: Facility address: EPA ID: Mailing address: Contact: Contact address: Contact country: Contact telephone: Contact telephone: Contact email: EPA Region: Land type: Classification: Description: Owner/Operator Summary:	TARGET STORE #T1178 1725 ROCKY MTN AVE LOVELAND, CO 80538 COR000210799 PO BOX 111 MINNEAPOLIS, MN 55440 STEVE MUSSER PO BOX 111 MINNEAPOLIS, MN 55440 US (800) 587-2228 CORPORATE.COMPLIANCE@TARGET.COM 08 Private Small Small Quantity Generator Handler: generates more than 100 and less than 1000 kg of hazardous waste during any calendar month and accumulates less than 6000 kg of hazardous waste at any time; or generates 100 kg or less of hazardous waste during any calendar month, and accumulates more than 1000 kg of hazardous waste at any time	COR0002107
Over/Operator Summary: Owner/Operator Summary: Owner/Operator Summary: Owner/Operator Summary:	TARGET STORE #T1178 1725 ROCKY MTN AVE LOVELAND, CO 80538 COR000210799 PO BOX 111 MINNEAPOLIS, MN 55440 STEVE MUSSER PO BOX 111 MINNEAPOLIS, MN 55440 US (800) 587-2228 CORPORATE.COMPLIANCE@TARGET.COM 08 Private Small Small Quantity Generator Handler: generates more than 100 and less than 1000 kg of hazardous waste during any calendar month and accumulates less than 6000 kg of hazardous waste at any time; or generates 100 kg or less of hazardous waste during any calendar month, and accumulates more than 1000 kg of hazardous waste at any time	COR0002107
Overal AND, CO 80538 RCRA-SQG: Date form received by age Facility name: Facility address: EPA ID: Mailing address: Contact: Contact address: Contact country: Contact telephone: Contact telephone: Contact email: EPA Region: Land type: Classification: Description: Owner/Operator Summary:	TARGET STORE #T1178 1725 ROCKY MTN AVE LOVELAND, CO 80538 COR000210799 PO BOX 111 MINNEAPOLIS, MN 55440 STEVE MUSSER PO BOX 111 MINNEAPOLIS, MN 55440 US (800) 587-2228 CORPORATE.COMPLIANCE@TARGET.COM 08 Private Small Small Quantity Generator Handler: generates more than 100 and less than 1000 kg of hazardous waste during any calendar month and accumulates less than 6000 kg of hazardous waste at any time; or generates 100 kg or less of hazardous waste during any calendar month, and accumulates more than 1000 kg of hazardous waste at any time	COR0002107
OVELAND, CO 80538 RCRA-SQG: Date form received by age Facility name: Facility address: EPA ID: Mailing address: Contact: Contact address: Contact country: Contact telephone: Contact telephone: Contact email: EPA Region: Land type: Classification: Description: Owner/Operator Summary: Owner/Operator name: Owner/operator address:	TARGET STORE #T1178 1725 ROCKY MTN AVE LOVELAND, CO 80538 COR000210799 PO BOX 111 MINNEAPOLIS, MN 55440 STEVE MUSSER PO BOX 111 MINNEAPOLIS, MN 55440 US (800) 587-2228 CORPORATE.COMPLIANCE@TARGET.COM 08 Private Small Small Quantity Generator Handler: generates more than 100 and less than 1000 kg of hazardous waste during any calendar month and accumulates less than 6000 kg of hazardous waste at any time; or generates 100 kg or less of hazardous waste during any calendar month, and accumulates more than 1000 kg of hazardous waste at any time; TARGET CORPORATION PO BOX 111 MINNEAPOLIS, MN 55440 Not reported	COR0002107
OVELAND, CO 80538 RCRA-SQG: Date form received by age Facility name: Facility address: EPA ID: Mailing address: Contact: Contact address: Contact country: Contact telephone: Contact telephone: Contact email: EPA Region: Land type: Classification: Description: Owner/Operator Summary: Owner/Operator name: Owner/operator address: Owner/operator country: Owner/operator country: Owner/operator country: Owner/operator country: Owner/operator country:	TARGET STORE #T1178 1725 ROCKY MTN AVE LOVELAND, CO 80538 COR000210799 PO BOX 111 MINNEAPOLIS, MN 55440 STEVE MUSSER PO BOX 111 MINNEAPOLIS, MN 55440 US (800) 587-2228 CORPORATE.COMPLIANCE@TARGET.COM 08 Private Small Small Quantity Generator Handler: generates more than 100 and less than 1000 kg of hazardous waste during any calendar month and accumulates less than 6000 kg of hazardous waste at any time; or generates 100 kg or less of hazardous waste during any calendar month, and accumulates more than 1000 kg of hazardous waste at any time; TARGET CORPORATION PO BOX 111 MINNEAPOLIS, MN 55440 Not reported 2: (800) 587-2228	COR0002107
OVELAND, CO 80538 RCRA-SQG: Date form received by age Facility name: Facility address: EPA ID: Mailing address: Contact: Contact address: Contact country: Contact telephone: Contact telephone: Contact email: EPA Region: Land type: Classification: Description: Owner/Operator Summary: Owner/Operator name: Owner/operator address:	TARGET STORE #T1178 1725 ROCKY MTN AVE LOVELAND, CO 80538 COR000210799 PO BOX 111 MINNEAPOLIS, MN 55440 STEVE MUSSER PO BOX 111 MINNEAPOLIS, MN 55440 US (800) 587-2228 CORPORATE.COMPLIANCE@TARGET.COM 08 Private Small Small Quantity Generator Handler: generates more than 100 and less than 1000 kg of hazardous waste during any calendar month and accumulates less than 6000 kg of hazardous waste at any time; or generates 100 kg or less of hazardous waste during any calendar month, and accumulates more than 1000 kg of hazardous waste at any time; TARGET CORPORATION PO BOX 111 MINNEAPOLIS, MN 55440 Not reported	COR0002107

### TARGET STORE #T1178 (Continued)

Owner/Op end date:	Not reported
Owner/operator name:	TARGET CORPORATION
Owner/operator address:	Not reported
Owner/operator country:	Not reported
Owner/operator telephone:	Not reported
Legal status:	Private
Owner/Operator Type:	Operator
Owner/Op start date:	10/07/1998
Owner/Op end date:	Not reported
Handler Activities Summary: U.S. importer of hazardous wa Mixed waste (haz. and radioa Recycler of hazardous waste: Transporter of hazardous was Treater, storer or disposer of I Underground injection activity On-site burner exemption: Furnace exemption: Used oil fuel burner: Used oil fuel burner: Used oil fuel burner: Used oil fuel marketer to burn Used oil fuel marketer to burn Used oil Specification marketer Used oil transfer facility: Used oil transporter:	ctive): No No ste: No HW: No : No No No No No No No No
. Waste code:	D001
. Waste name:	IGNITABLE WASTE
. Waste code:	D002
. Waste name:	CORROSIVE WASTE
. Waste code:	D004
. Waste name:	ARSENIC
. Waste code:	D005
. Waste name:	BARIUM
. Waste code:	D006
. Waste name:	CADMIUM
. Waste code:	D007
. Waste name:	CHROMIUM
. Waste code:	D008
. Waste name:	LEAD
. Waste code:	D009
. Waste name:	MERCURY
. Waste code:	D010
. Waste name:	SELENIUM
. Waste code:	D011

EDR ID Number

Database(s) EPA ID Number

EDR ID Number

TARGET STORE #T1178 (Continued) 10081	
. Waste name:	SILVER
. Waste code:	D016
. Waste name:	2,4-D (2,4-DICHLOROPHENOXYACETIC ACID)
. Waste code:	D018
. Waste name:	BENZENE
. Waste code:	D022
. Waste name:	CHLOROFORM
. Waste code:	D024
. Waste name:	M-CRESOL
. Waste code:	D026
. Waste name:	CRESOL
. Waste code:	D035
. Waste name:	METHYL ETHYL KETONE
. Waste code:	P001
. Waste name:	2H-1-BENZOPYRAN-2-ONE, 4-HYDROXY-3-(3-OXO-1-PHENYLBUTYL)-, & SALTS, WHEN PRESENT AT CONCENTRATIONS GREATER THAN 0.3% (OR) WARFARIN, &
	SALTS, WHEN PRESENT AT CONCENTRATIONS GREATER THAN 0.3% (OR) WAR ARIN, &
. Waste code:	P012
. Waste name:	ARSENIC OXIDE AS2O3 (OR) ARSENIC TRIOXIDE
. Waste code:	P022
. Waste name:	CARBON DISULFIDE
. Waste code:	P046
. Waste name:	ALPHA,ALPHA-DIMETHYLPHENETHYLAMINE (OR) BENZENEETHANAMINE, ALPHA, ALPHA-DIMETHYL-
. Waste code:	P075
. Waste name:	NICOTINE, & SALTS (OR) PYRIDINE, 3-(1-METHYL-2-PYRROLIDINYL)-,(S)-, & SALTS
	SALIS
. Waste code:	
. Waste name:	1,2,3-PROPANETRIOL, TRINITRATE (R) (OR) NITROGLYCERINE (R)
. Waste code:	
. Waste name:	STRYCHNIDIN-10-ONE, & SALTS (OR) STRYCHNINE, & SALTS
. Waste code:	
. Waste name:	BENZOIC ACID, 2-HYDROXY-, COMPD. WITH (3AS-CIS)-1,2,3,3A,8,8A-HEXAHYDRO-1,3A,8-TRIMETHYLPYRROLO[2,3-B]INDOL-
	-YL METHYLCARBAMATE ESTER (1:1) (OR) PHYSOSTIGMINE SALICYLATE
. Waste code:	P204
. Waste name:	PHYSOSTIGMINE (OR) PYRROLO[2,3-B]INDOL-5-OL,
	1,2,3,3A,8,8A-HEXAHYDRO-1,3A,8-TRIMETHYL-METHYLCARBAMATE (ESTER), (3AS-CIS)-
. Waste code:	U002
. Waste code.	2-PROPANONE (I) (OR) ACETONE (I)

EDR ID Number

TARGET STORE #T1178 (Conti	nued) 1008194858
. Waste code:	U034
. Waste name:	ACETALDEHYDE, TRICHLORO- (OR) CHLORAL
. Waste code:	U035
. Waste name:	BENZENEBUTANOIC ACID, 4-[BIS(2-CHLOROETHYL)AMINO]- (OR) CHLORAMBUCIL
. Waste code:	U044
. Waste name:	CHLOROFORM (OR) METHANE, TRICHLORO-
. Waste code: . Waste name:	U058 2H-1,3,2-OXAZAPHOSPHORIN-2-AMINE, N,N-BIS(2-CHLOROETHYL)TETRAHYDRO-, 2-OXIDE (OR) CYCLOPHOSPHAMIDE
. Waste code:	U072
. Waste name:	BENZENE, 1,4-DICHLORO- (OR) P-DICHLOROBENZENE
. Waste code:	U122
. Waste name:	FORMALDEHYDE
. Waste code: . Waste name:	U129 CYCLOHEXANE, 1,2,3,4,5,6-HEXACHLORO-, (1ALPHA, 2ALPHA, 3BETA, 4ALPHA, 5ALPHA, 6BETA)- (OR) LINDANE
. Waste code:	U134
. Waste name:	HYDROFLUORIC ACID (C,T) (OR) HYDROGEN FLUORIDE (C,T)
. Waste code:	U150
. Waste name:	L-PHENYLALANINE, 4-[BIS(2-CHLOROETHYL)AMINO]- (OR) MELPHALAN
. Waste code:	U154
. Waste name:	METHANOL (I) (OR) METHYL ALCOHOL (I)
. Waste code:	U188
. Waste name:	PHENOL
. Waste code: . Waste name:	U200 RESERPINE (OR) YOHIMBAN-16-CARBOXYLIC ACID, 11,17-DIMETHOXY-18-[(3,4,5-TRIMETHOXYBENZOYL)OXY]-, METHYL ESTER, (3BETA, 16BETA, 17ALPHA, 18BETA, 20ALPHA)-
. Waste code:	U201
. Waste name:	1,3-BENZENEDIOL (OR) RESORCINOL
. Waste code:	U279
. Waste name:	CARBARYL (OR) 1-NAPHTHALENOL, METHYLCARBAMATE
Historical Generators: Date form received by agend	zy: 04/17/2012
Site name:	TARGET STORE #T1178
Classification:	Small Quantity Generator
. Waste code:	D001
. Waste name:	IGNITABLE WASTE
. Waste code:	D002
. Waste name:	CORROSIVE WASTE

EDR ID Number

TARGET STORE #T1178 (Conti	nued)	1008194858
. Waste code: . Waste name:	D004 ARSENIC	
. Waste code: . Waste name:	D005 BARIUM	
. Waste code: . Waste name:	D006 CADMIUM	
. Waste code: . Waste name:	D007 CHROMIUM	
. Waste code: . Waste name:	D008 LEAD	
. Waste code: . Waste name:	D009 MERCURY	
. Waste code: . Waste name:	D010 SELENIUM	
. Waste code: . Waste name:	D011 SILVER	
. Waste code: . Waste name:	D016 2,4-D (2,4-DICHLOROPHENOXYACETIC ACID)	
. Waste code: . Waste name:	D018 BENZENE	
. Waste code: . Waste name:	D022 CHLOROFORM	
. Waste code: . Waste name:	D024 M-CRESOL	
. Waste code: . Waste name:	D026 CRESOL	
. Waste code: . Waste name:	D035 METHYL ETHYL KETONE	
. Waste code: . Waste name:	P001 2H-1-BENZOPYRAN-2-ONE, 4-HYDROXY-3-(3-OXO-1-PHENYLBUTYL)- WHEN PRESENT AT CONCENTRATIONS GREATER THAN 0.3% (OR) SALTS, WHEN PRESENT AT CONCENTRATIONS GREATER THAN 0.3	WARFARIN, &
. Waste code: . Waste name:	P012 ARSENIC OXIDE AS2O3 (OR) ARSENIC TRIOXIDE	
. Waste code: . Waste name:	P022 CARBON DISULFIDE	
. Waste code: . Waste name:	P046 ALPHA,ALPHA-DIMETHYLPHENETHYLAMINE (OR) BENZENEETHANA ALPHA-DIMETHYL-	MINE, ALPHA,

EDR ID Number

TARGET STORE #T1178 (Continued) 1008194858		
. Waste code: . Waste name:	P075 NICOTINE, & SALTS (OR) PYRIDINE, 3-(1-METHYL-2-PYRROLIDINYL)-,(S)-, & SALTS	
. Waste code:	P081	
. Waste name:	1,2,3-PROPANETRIOL, TRINITRATE (R) (OR) NITROGLYCERINE (R)	
. Waste code:	P108	
. Waste name:	STRYCHNIDIN-10-ONE, & SALTS (OR) STRYCHNINE, & SALTS	
. Waste code: . Waste name:	P188 BENZOIC ACID, 2-HYDROXY-, COMPD. WITH (3AS-CIS)-1,2,3,3A,8,8A-HEXAHYDRO-1,3A,8-TRIMETHYLPYRROLO[2,3-B]INDOL- -YL METHYLCARBAMATE ESTER (1:1) (OR) PHYSOSTIGMINE SALICYLATE	
. Waste code: . Waste name:	P204 PHYSOSTIGMINE (OR) PYRROLO[2,3-B]INDOL-5-OL, 1,2,3,3A,8,8A-HEXAHYDRO-1,3A,8-TRIMETHYL-METHYLCARBAMATE (ESTER), (3AS-CIS)-	
. Waste code:	U002	
. Waste name:	2-PROPANONE (I) (OR) ACETONE (I)	
. Waste code:	U034	
. Waste name:	ACETALDEHYDE, TRICHLORO- (OR) CHLORAL	
. Waste code:	U035	
. Waste name:	BENZENEBUTANOIC ACID, 4-[BIS(2-CHLOROETHYL)AMINO]- (OR) CHLORAMBUCIL	
. Waste code:	U044	
. Waste name:	CHLOROFORM (OR) METHANE, TRICHLORO-	
. Waste code: . Waste name:	U058 2H-1,3,2-OXAZAPHOSPHORIN-2-AMINE, N,N-BIS(2-CHLOROETHYL)TETRAHYDRO-, 2-OXIDE (OR) CYCLOPHOSPHAMIDE	
. Waste code:	U072	
. Waste name:	BENZENE, 1,4-DICHLORO- (OR) P-DICHLOROBENZENE	
. Waste code:	U122	
. Waste name:	FORMALDEHYDE	
. Waste code: . Waste name:	U129 CYCLOHEXANE, 1,2,3,4,5,6-HEXACHLORO-, (1ALPHA, 2ALPHA, 3BETA, 4ALPHA, 5ALPHA, 6BETA)- (OR) LINDANE	
. Waste code:	U134	
. Waste name:	HYDROFLUORIC ACID (C,T) (OR) HYDROGEN FLUORIDE (C,T)	
. Waste code:	U150	
. Waste name:	L-PHENYLALANINE, 4-[BIS(2-CHLOROETHYL)AMINO]- (OR) MELPHALAN	
. Waste code:	U154	
. Waste name:	METHANOL (I) (OR) METHYL ALCOHOL (I)	
. Waste code:	U188	
. Waste name:	PHENOL	

EDR ID Number

1008194858

**EPA ID Number** 

#### Database(s) **TARGET STORE #T1178 (Continued)** Waste code: U200 Waste name: RESERPINE (OR) YOHIMBAN-16-CARBOXYLIC ACID, 11,17-DIMETHOXY-18-[(3,4,5-TRIMETHOXYBENZOYL)OXY]-, METHYL ESTER, (3BETA, 16BETA, 17ALPHA, 18BETA, 20ALPHA)-Waste code: U201 Waste name: 1,3-BENZENEDIOL (OR) RESORCINOL Waste code: U279 Waste name: CARBARYL (OR) 1-NAPHTHALENOL, METHYLCARBAMATE Date form received by agency: 04/04/2005 TARGET STORE #1178 Site name: Classification: Conditionally Exempt Small Quantity Generator Waste code: D002 CORROSIVE WASTE Waste name: **Biennial Reports:** Last Biennial Reporting Year: 2013 Annual Waste Handled: Waste code: D001 IGNITABLE HAZARDOUS WASTES ARE THOSE WASTES WHICH HAVE A FLASHPOINT OF Waste name: LESS THAN 140 DEGREES FAHRENHEIT AS DETERMINED BY A PENSKY-MARTENS CLOSED CUP FLASH POINT TESTER. ANOTHER METHOD OF DETERMINING THE FLASH POINT OF A WASTE IS TO REVIEW THE MATERIAL SAFETY DATA SHEET. WHICH CAN BE OBTAINED FROM THE MANUFACTURER OR DISTRIBUTOR OF THE MATERIAL. LACQUER THINNER IS AN EXAMPLE OF A COMMONLY USED SOLVENT WHICH WOULD BE CONSIDERED AS IGNITABLE HAZARDOUS WASTE. Amount (Lbs): 925 Waste code: D002 A WASTE WHICH HAS A PH OF LESS THAN 2 OR GREATER THAN 12.5 IS Waste name: CONSIDERED TO BE A CORROSIVE HAZARDOUS WASTE. SODIUM HYDROXIDE, A CAUSTIC SOLUTION WITH A HIGH PH, IS OFTEN USED BY INDUSTRIES TO CLEAN OR DEGREASE PARTS. HYDROCHLORIC ACID, A SOLUTION WITH A LOW PH, IS USED BY MANY INDUSTRIES TO CLEAN METAL PARTS PRIOR TO PAINTING. WHEN THESE CAUSTIC OR ACID SOLUTIONS BECOME CONTAMINATED AND MUST BE DISPOSED, THE WASTE WOULD BE A CORROSIVE HAZARDOUS WASTE. Amount (Lbs): 571 Waste code: D004 Waste name: ARSENIC Amount (Lbs): 7 Waste code: D005 Waste name: BARIUM Amount (Lbs): 540 Waste code: D007 Waste name: CHROMIUM Amount (Lbs): 540 Waste code: D008

LEAD

EDR ID Number

Database(s) EP

EPA ID Number

TARGET STORE #T1178(	Continued) 1008194858
Waste code:	D009
Waste name:	MERCURY
Amount (Lbs):	7
Waste code:	D010
Waste name:	SELENIUM
Amount (Lbs):	7
Waste code:	D011
Waste name:	SILVER
Amount (Lbs):	540
Waste code:	D016
Waste name:	2,4-D
Amount (Lbs):	7
Waste code:	D018
Waste name:	BENZENE
Amount (Lbs):	533
Waste code:	D022
Waste name:	CHLOROFORM
Amount (Lbs):	7
Waste code:	D024
Waste name:	M-CRESOL
Amount (Lbs):	7
Waste code:	D026
Waste name:	CRESOL
Amount (Lbs):	7
Waste code:	D035
Waste name:	METHYL ETHYL KETONE
Amount (Lbs):	829
Waste code:	P001
Waste name:	2H-1-BENZOPYRAN-2-ONE, 4-HYDROXY-3-(3-OXO-1-PHENYLBUTYL)-, & SALTS,
	WHEN PRESENT AT CONCENTRATIONS GREATER THAN 0.3%
Amount (Lbs):	10
Waste code:	P012
Waste name:	ARSENIC OXIDE AS2O3
Amount (Lbs):	10
Waste code:	P022
Waste name:	CARBON DISULFIDE
Amount (Lbs):	10
Waste code:	P046
Waste name:	BENZENEETHANAMINE, ALPHA,ALPHA-DIMETHYL-
Amount (Lbs):	10
Waste code:	P075
Waste name:	NICOTINE, & SALTS
Amount (Lbs):	10
× ,	

EDR ID Number

Database(s) EPA ID Number

# 1008194858

## TARGET STORE #T1178 (Continued)

Waste code:	P081
Waste name:	NITROGLYCERINE (R)
Amount (Lbs):	10
Amount (LDS).	10
Wests and a	D100
Waste code:	
Waste name:	STRYCHNIDIN-10-ONE, & SALTS
Amount (Lbs):	10
Waste code:	P188
Waste name:	BENZOIC ACID, 2-HYDROXY-, COMPD. WITH
	(3AS-CIS)-1,2,3,3A,8,8A-HEXAHYDRO-1,3A,8-TRIMETHYLPYRROLO[2,3-
Amount (Lbs):	10
Waste code:	P204
Waste name:	PHYSOSTIGMINE (OR) PYRROLO[2,3-B]INDOL-5-OL,
waste name.	1,2,3,3A,8,8A-HEXAHYDRO-1,3A,8-TRIMETHYL-METHYLCARBAMAT
A manual (Lha)	
Amount (Lbs):	10
Waste code:	U002
Waste name:	ACETONE (I)
Amount (Lbs):	540
Waste code:	U035
Waste name:	BENZENEBUTANOIC ACID, 4-[BIS(2-CHLOROETHYL)AMINO]-
Amount (Lbs):	7
/	•
Waste code:	U044
Waste name:	CHLOROFORM
Amount (Lbs):	7
Waste code:	U058
Waste name:	CYCLOPHOSPHAMIDE
Amount (Lbs):	7
Waste code:	U072
Waste name:	BENZENE, 1,4-DICHLORO-
Amount (Lbs):	7
Waste code:	U122
Waste name:	FORMALDEHYDE
Amount (Lbs):	7
Amount (LDS).	/
Wests and a	11120
Waste code:	
Waste name:	CYCLOHEXANE, 1,2,3,4,5,6-HEXACHLORO-,
	(1ALPHA,2ALPHA,3BETA,4ALPHA,5ALPHA,6BETA)-
Amount (Lbs):	7
Waste code:	U134
Waste name:	HYDROFLUORIC ACID (C,T)
Amount (Lbs):	533
. ,	
Waste code:	U150
Waste name:	MELPHALAN
Amount (Lbs):	7
Monto order	11454
Waste code:	
Waste name:	METHANOL (I)

EDR ID Number

Database(s) **EPA ID Number** 

	nued)	1008194858
Amount (Lbs):	7	
Waste code:	U188	
Waste name:	PHENOL	
Amount (Lbs):	7	
Waste code:	U200	
Waste name:	RESERPINE	
Amount (Lbs):	7	
Waste code:	U201	
Waste name:	1,3-BENZENEDIOL	
Amount (Lbs):	7	
Waste code:	U279	
Waste name:	CARBARYL (OR) 1-NAPHTHALENOL, METHYLCARBAMATE	
Amount (Lbs):	7	
Violation Status:	No violations found	
valuation Action Summary:		
Evaluation date:	06/11/2013	
Evaluation:	FACILITY SELF DISCLOSURE	
Area of violation:	Not reported	
Date achieved compliance:	Not reported	
Evaluation lead agency:	State	
Evaluation date:	07/16/2012	
Evaluation:	FACILITY SELF DISCLOSURE	
Area of violation:	Not reported	
Data ashiovad compliance	Not reported	
Date achieved compliance: Evaluation lead agency:	State	

19

#### L 1 L

RCRA-CESQG: Date form received by agency: 02/09/2011 Facility name: LOVELAND DENTAL GROUP Facility address: 1569 FALL RIVER DR STE 193 LOVELAND, CO 80538 EPA ID: COR000224501 Mailing address: MICHELLE DRIVE 2ND FLOOR **IRVINE, CA 92606** Contact: TAMMY BLACKBURN Contact address: MICHELLE DRIVE 2ND FLOOR IRVINE, CA 92606 Contact country: US Contact telephone: (714) 508-3600 1208 Telephone ext.: Contact email: Not reported EPA Region: 80 Conditionally Exempt Small Quantity Generator Classification: Description: Handler: generates 100 kg or less of hazardous waste per calendar month, and accumulates 1000 kg or less of hazardous waste at any time;

EDR ID Number

Database(s) EPA ID Number

1014388184

#### LOVELAND DENTAL GROUP (Continued)

or generates 1 kg or less of acutely hazardous waste per calendar month, and accumulates at any time: 1 kg or less of acutely hazardous waste; or 100 kg or less of any residue or contaminated soil, waste or other debris resulting from the cleanup of a spill, into or on any land or water, of acutely hazardous waste; or generates 100 kg or less of any residue or contaminated soil, waste or other debris resulting from the cleanup of a spill, into or on any land or water, of acutely hazardous waste during any calendar month, and accumulates at any time: 1 kg or less of acutely hazardous waste; or 100 kg or less of any residue or contaminated soil, waste or other debris resulting from the cleanup of a spill, into or on any land or water, of acutely hazardous waste

Owner/Operator Summary:	
Owner/operator name:	LOVELAND DENTAL GROUP
Owner/operator address:	FALL RIVER DR STE 193
Owner/operator country:	LOVELAND, CO 80538 US
Owner/operator country: Owner/operator telephone:	(714) 508-3600
Legal status:	Private
Owner/Operator Type:	Operator
Owner/Op start date:	02/09/2011
Owner/Op end date:	Not reported
Owner/operator name:	CENTERRA RETAIL SHOPS LLC
Owner/operator address:	ROCKY MOUNTAIN AVE STE 200
	LOVELAND CO, CO 80538
Owner/operator country:	US
Owner/operator telephone:	(970) 278-4444
Legal status:	Private
Owner/Operator Type:	Owner
Owner/Op start date:	02/09/2011
Owner/Op end date:	Not reported
Handler Activities Summary:	antas Na
U.S. importer of hazardous w	
Mixed waste (haz. and radioa Recycler of hazardous waste:	
Transporter of hazardous waste	
Treater, storer or disposer of	
Underground injection activity	
On-site burner exemption:	No
Furnace exemption:	No
Used oil fuel burner:	No
Used oil processor:	No
User oil refiner:	No
Used oil fuel marketer to burn	ier: No
Used oil Specification market	er: No
Used oil transfer facility:	No
Used oil transporter:	No
. Waste code:	D001
. Waste name:	IGNITABLE WASTE
. Waste code:	D007

. Waste name: CHROMIUM

Map ID		MAP FINDINGS	
Direction Distance			EDR ID Number
Distance (f	t.)Site	Database	e(s) EPA ID Number
	LOVELAND DENTAL GROUP (		1014388184
	. Waste code: . Waste name:	D008 LEAD	
	. Waste code: . Waste name:	D009 MERCURY	
	. Wallo hamo.		
	. Waste code: . Waste name:	D011 SILVER	
	. Waste hame.	SILVER	
	Violation Status:	No violations found	
20	TOTAL STATION #2743 6150 E HWY 34		IDS CO0000247692
	LOVELAND, CO 80537	EC	НО
	RCRA NonGen / NLR: Date form received by agen	cv: 12/22/1995	
	Facility name:	TOTAL STATION #2743	
	Facility address:	6150 E HWY 34	
	EPA ID:	LOVELAND, CO 80537 CO0000247692	
	Mailing address:	HAVANA ST	
	Contact:	DENVER, CO 80239 ALICE NIGHTENGALE LUH	
	Contact address:	5590 HAVANA ST	
	Contact country	DENVER, CO 80239	
	Contact country: Contact telephone:	US (303) 373-6019	
	Contact email:	Not reported	
	EPA Region: Classification:	08 Non-Generator	
	Description:	Handler: Non-Generators do not presently generate hazardous waste	9
	Owner/Operator Summary:		
	Owner/operator name:		
	Owner/operator address:	PO BOX 500 DENVER, CO 80201	
	Owner/operator country:	Not reported	
	Owner/operator telephone:	(303) 291-2077 Private	
	Legal status: Owner/Operator Type:	Owner	
	Owner/Op start date:	Not reported	
	Owner/Op end date:	Not reported	
	Handler Activities Summary:		
	U.S. importer of hazardous v Mixed waste (haz. and radio		
	Recycler of hazardous waste	e: No	
	Transporter of hazardous wa		
	Treater, storer or disposer o Underground injection activi		
	On-site burner exemption:	No	
	Furnace exemption:	No	
	Used oil fuel burner: Used oil processor:	No No	
	User oil refiner:	No	
	Used oil fuel marketer to but		
	Used oil Specification marke	ter: No	

20

MAP FINDINGS

EDR ID Number

Database(s) EPA

EPA ID Number

JIC			
OTAL STATION #274	3 (Continued)		1000886
Used oil transfer fa	. ,		
Used oil transporte	•		
. Waste code:	D000		
. Waste name:	Not Defined		
. Waste code:	D001		
. Waste name:	IGNITABLE WASTE		
. Waste code:	D008		
. Waste name:	LEAD		
. Waste code:	D018		
. Waste name:	BENZENE		
Violation Status:	No violations found		
FINDS:			
Registry ID:	110009556934		
	erest/Information System		
	RCRAInfo is a national information system that supports the Resou Conservation and Recovery Act (RCRA) program through the tracki events and activities related to facilities that generate, transport, and treat, store, or dispose of hazardous waste. RCRAInfo allows R program staff to track the notification, permit, compliance, and	ing of	
	corrective action activities required under RCRA.		
		d=110009556934	
ECHO: Envid: Registry ID:	corrective action activities required under RCRA. 1000886420 110009556934	d=110009556934  CO LUST CO UST	U00366: N/A
ECHO: Envid: Registry ID: DFR URL: -ELEVEN #34316 150 E HWY 34 .OVELAND, CO 80537	corrective action activities required under RCRA. 1000886420 110009556934 http://echo.epa.gov/detailed_facility_report?fid	CO LUST	
ECHO: Envid: Registry ID: DFR URL: 	corrective action activities required under RCRA. 1000886420 110009556934 http://echo.epa.gov/detailed_facility_report?fic	CO LUST	
ECHO: Envid: Registry ID: DFR URL: -ELEVEN #34316 150 E HWY 34 .OVELAND, CO 80537	corrective action activities required under RCRA. 1000886420 110009556934 http://echo.epa.gov/detailed_facility_report?fid	CO LUST	
ECHO: Envid: Registry ID: DFR URL: 	corrective action activities required under RCRA. 1000886420 110009556934 http://echo.epa.gov/detailed_facility_report?fid 7 9188	CO LUST	
ECHO: Envid: Registry ID: DFR URL: 	7 9188 Closed 3311	CO LUST	
ECHO: Envid: Registry ID: DFR URL: 	7 9188 Closed 3311	CO LUST	
ECHO: Envid: Registry ID: DFR URL: 	corrective action activities required under RCRA. 1000886420 110009556934 http://echo.epa.gov/detailed_facility_report?fic 7 9188 Closed 3311 se: 05/25/1990 05/25/1990 9188	CO LUST	
ECHO: Envid: Registry ID: DFR URL: 	corrective action activities required under RCRA. 1000886420 110009556934 http://echo.epa.gov/detailed_facility_report?fid 7 7 9188 Closed 3311 se: 05/25/1990 05/25/1990 9188 Closed	CO LUST	
ECHO: Envid: Registry ID: DFR URL: -ELEVEN #34316 i150 E HWY 34 .0VELAND, CO 80537 LUST: Facility Id: Status: Event ID: Confirmed Release Log Date: Facility Id: Status: Event ID: Event ID: Confirmed Release	corrective action activities required under RCRA. 1000886420 110009556934 http://echo.epa.gov/detailed_facility_report?fid 7 7 9188 Closed 3311 se: 05/25/1990 9188 Closed 10985	CO LUST	
ECHO: Envid: Registry ID: DFR URL: 	corrective action activities required under RCRA.           1000886420           110009556934           http://echo.epa.gov/detailed_facility_report?fid           7           9188           Closed           3311           se:         05/25/1990           05/25/1990           9188           Closed           10985           se:         11/04/2009	CO LUST	
ECHO: Envid: Registry ID: DFR URL: -ELEVEN #34316 i150 E HWY 34 .0VELAND, CO 80537 LUST: Facility Id: Status: Event ID: Confirmed Release Log Date: Facility Id: Status: Event ID: Event ID: Confirmed Release	corrective action activities required under RCRA. 1000886420 110009556934 http://echo.epa.gov/detailed_facility_report?fid 7 7 9188 Closed 3311 se: 05/25/1990 9188 Closed 10985	CO LUST	
ECHO: Envid: Registry ID: DFR URL: <b>CELEVEN #34316</b> <b>t150 E HWY 34</b> <b>.0VELAND, CO 80537</b> LUST: Facility Id: <b>Status:</b> Event ID: Confirmed Release Log Date: Facility Id: <b>Status:</b> Event ID: Confirmed Release Log Date: Facility Id:	corrective action activities required under RCRA. 1000886420 110009556934 http://echo.epa.gov/detailed_facility_report?fid 7 7 9188 Closed 3311 se: 05/25/1990 05/25/1990 9188 Closed 10985 se: 11/04/2009 11/05/2009 9188	CO LUST	
ECHO: Envid: Registry ID: DFR URL: <b>CELEVEN #34316</b> <b>t150 E HWY 34</b> <b>COVELAND, CO 80537</b> LUST: Facility Id: <b>Status:</b> Event ID: Confirmed Release Log Date: Facility Id: <b>Status:</b> Event ID: Confirmed Release Log Date: Facility Id: <b>Status:</b> Event ID: Confirmed Release	corrective action activities required under RCRA. 1000886420 110009556934 http://echo.epa.gov/detailed_facility_report?fid 3311 Se: 05/25/1990 05/25/1990 9188 Closed 10985 Se: 11/04/2009 11/05/2009 9188 Closed	CO LUST	
ECHO: Envid: Registry ID: DFR URL: <b>CELEVEN #34316</b> <b>150 E HWY 34</b> <b>.0VELAND, CO 80537</b> <b>LUST:</b> Facility Id: <b>Status:</b> Event ID: Confirmed Release Log Date: Facility Id: <b>Status:</b> Event ID: Confirmed Release Log Date: Facility Id: <b>Status:</b> Event ID: Confirmed Release Log Date: Facility Id: <b>Status:</b> Event ID: Confirmed Release Log Date: Facility Id: <b>Status:</b> Event ID: Confirmed Release	corrective action activities required under RCRA. 1000886420 110009556934 http://echo.epa.gov/detailed_facility_report?fid 3311 Se: 05/25/1990 05/25/1990 9188 Closed 10985 Se: 11/04/2009 11/05/2009 9188 Closed 10985 Se: 11/04/2009 9188 Closed 10985	CO LUST	
ECHO: Envid: Registry ID: DFR URL: <b>CELEVEN #34316</b> <b>t150 E HWY 34</b> <b>COVELAND, CO 80537</b> LUST: Facility Id: <b>Status:</b> Event ID: Confirmed Release Log Date: Facility Id: <b>Status:</b> Event ID: Confirmed Release Log Date: Facility Id: <b>Status:</b> Event ID: Confirmed Release	corrective action activities required under RCRA. 1000886420 110009556934 http://echo.epa.gov/detailed_facility_report?fid 3311 Se: 05/25/1990 05/25/1990 9188 Closed 10985 Se: 11/04/2009 11/05/2009 9188 Closed 10985 Se: 11/04/2009 9188 Closed 10985	CO LUST	U003663 N/A

### EDR ID Number

Database(s) EPA ID Number

\_\_\_\_

7-ELEVEN #34316 (Continued)		
Click here for COSTIS:		
CO UST:		
Facility ID:	9188	
Owner:		
Owner Id:	5230	
Owner Name:	7-Eleven Inc	
Owner Address:	PO Box 711	
Owner City/State/Zip:	Dallas, TX 75221 Dallas	
Owner County:	Dallas	
Tank Tag:	9188-1	
Tank Status:	Permanently Closed	
Date Tank Installed:	12/31/1975	
Tank Age:	Not reported	
Tank Chemical:	Gasoline	
Tank Type:	UST	
Tank Tag:	9188-10	
Tank Status:	Currently In Use	
Date Tank Installed:	11/20/2009	
Tank Age:	6.71406893708778	
Tank Chemical:	Diesel/Gasoline (Multi-Comp)	
Tank Type:	UST	
Tank Tag:	9188-2	
Tank Status:	Permanently Closed	
Date Tank Installed:	12/31/1975	
Tank Age:	Not reported	
Tank Chemical:	Gasoline UST	
Tank Type:	031	
Tank Tag:	9188-3	
Tank Status:	Permanently Closed	
Date Tank Installed:	12/31/1975	
Tank Age:	Not reported	
Tank Chemical: Tank Type:	Gasoline UST	
rank rype.	001	
Tank Tag:	9188-4	
Tank Status:	Permanently Closed	
Date Tank Installed:	02/03/1986	
Tank Age: Tank Chemical:	Not reported	
Tank Chemical: Tank Type:	Gasoline UST	
тапк турс.		
Tank Tag:	9188-5	
Tank Status:	Permanently Closed	
Date Tank Installed:	11/12/1993	
Tank Age:	Not reported	

Gasoline - Unleaded Regular (RUL)

EDR ID Number

Database(s) EPA ID Number

# U003663156

#### 7-ELEVEN #34316 (Continued)

Tank	Chemical:
Tank	Туре:

Date Tank Installed:

Tank Tag:

Tank Age:

Tank Type:

Tank Status:

Tank Chemical:

9188-6 Permanently Closed 11/12/1993 Not reported Gasoline - Mid-Grade (MUL) UST

Permanently Closed

Permanently Closed

Gasoline - Premium (PUL)

9188-7

UST

9188-8

Diesel

UST

11/12/1993

Not reported

11/12/1993

Not reported

UST

Tank Tag: Tank Status: Date Tank Installed: Tank Age: Tank Chemical: Tank Type:

Tank Tag: Tank Status: Date Tank Installed: Tank Age: Tank Chemical: Tank Type:

Tank Tag: Tank Status: Date Tank Installed: Tank Age: Tank Chemical: Tank Type: 9188-9 Currently In Use 11/20/2009 6.71406893708778 Gasoline - Unleaded Regular (RUL) UST

Click here for COSTIS:

#### 7-ELEVEN #34316 6150 E HWY 34 LOVELAND, CO 80537

20

CO LUST TRUST: Facility ID: 9188 Payee Name: Not reported Event ID: 3311 RAP ID: 62 Commissioned Date: 09/23/1991 Cap Status: Not reported Eligibility Type Description: Tank Owner/Operator **Total Percent Reduction:** 0.0 Total Reimbursement for Event: \$48,003.22 Original RAP Type Description: RAP Status: Approved RAP Filed Date: 07/30/1991 Total Reimbursement: \$0.00 \$11,480.47 Net Reimbursement: 01/01/1994 FPR Date: Pay Voucher Date: Not reported

CO LUST TRUST S103853402 N/A

EDR ID Number

Database(s) EPA ID Number

S103853402

#### 7-ELEVEN #34316 (Continued)

Protest Number: Not reported **Special Conditions:** Not reported Fund Analyst: Unknown **Retail Gas Station** Category: **Technical Reviewer:** Joe'l Lambe Technical Reviewer Phone: No Listing Fund Analyst Phone: Not reported 9188 Facility ID: Payee Name: Not reported Event ID: 3311 RAP ID: 345 Commissioned Date: 06/04/1993 Cap Status: Not reported Eligibility Type Description: Tank Owner/Operator **Total Percent Reduction:** 0.0 Total Reimbursement for Event: \$48,003.22 **RAP Type Description:** Supplemental **RAP Status:** Approved **RAP Filed Date:** 02/01/1993 Total Reimbursement: \$7,364.42 Net Reimbursement: \$7,364.42 01/01/1994 FPR Date: Pay Voucher Date: Not reported Protest Number: Not reported **Special Conditions:** Not reported Fund Analyst: Unknown Category: **Retail Gas Station Technical Reviewer:** Joe'l Lambe Technical Reviewer Phone: No Listing Fund Analyst Phone: Not reported Facility ID: 9188 Payee Name: Truman Arnold Companies, Inc Event ID: 3311 RAP ID: 684 Commissioned Date: Not reported Cap Status: Not reported Eligibility Type Description: Tank Owner/Operator **Total Percent Reduction:** 0.0 Total Reimbursement for Event: \$48,003.22 **RAP** Type Description: Supplemental **RAP Status:** Approved RAP Filed Date: 07/21/1994 Total Reimbursement: \$17,679.22 Net Reimbursement: \$17,679.22 FPR Date: 12/28/1995 Pay Voucher Date: 01/09/1996 Protest Number: Not reported Not reported **Special Conditions:** Kelly Beach Fund Analyst: Category: **Retail Gas Station Technical Reviewer:** Joe'l Lambe **Technical Reviewer Phone:** No Listing Fund Analyst Phone: Not reported

Facility ID:

Map ID Direction Distance Distance (ft.)Site

EDR ID Number

Database(s) EPA ID Number

S103853402

#### 7-ELEVEN #34316 (Continued)

Payee Name: Ultramar Diamond Shamrock Event ID: 3311 RAP ID: 1063 Commissioned Date: Not reported Cap Status: Not reported Eligibility Type Description: Tank Owner/Operator **Total Percent Reduction:** 0.0 Total Reimbursement for Event: \$48,003.22 Supplemental **RAP** Type Description: **RAP Status:** Approved **RAP Filed Date:** 07/07/1995 Total Reimbursement: \$9,279.27 Net Reimbursement: \$9,279.27 FPR Date: 12/21/1995 Pay Voucher Date: 01/02/1996 Protest Number: Not reported **Special Conditions:** Not reported Fund Analyst: Audrey Hinkel Category: **Retail Gas Station Technical Reviewer:** Joe'l Lambe Technical Reviewer Phone: No Listing Fund Analyst Phone: Not reported Facility ID: 9188 Ultramar Diamond Shamrock Payee Name: Event ID: 3311 RAP ID: 1783 Commissioned Date: Not reported Cap Status: Not reported Eligibility Type Description: Tank Owner/Operator Total Percent Reduction: 0.0 Total Reimbursement for Event: \$48,003.22 **RAP** Type Description: Supplemental **RAP Status:** Approved RAP Filed Date: 01/13/1997 \$1,184.84 Total Reimbursement: Net Reimbursement: \$1,184.84 FPR Date: 03/25/1997 Pay Voucher Date: 04/17/1997 Protest Number: Not reported Not reported **Special Conditions:** Audrey Hinkel Fund Analyst: Category: **Retail Gas Station Technical Reviewer:** Joe'l Lambe **Technical Reviewer Phone:** No Listing Fund Analyst Phone: Not reported Facility ID: 9188 Payee Name: Ultramar Diamond Shamrock Event ID: 3311 RAP ID: 1859 Commissioned Date: Not reported Cap Status: Not reported Eligibility Type Description: Tank Owner/Operator Total Percent Reduction: 0.0 Total Reimbursement for Event: \$48.003.22 **RAP** Type Description: Supplemental

#### EDR ID Number

Database(s) EPA ID Number

S103853402

### 7-ELEVEN #34316 (Continued)

RAP Status:	Approved
RAP Filed Date:	02/24/1997
Total Reimbursement:	\$1,015.00
Net Reimbursement:	\$1,015.00
FPR Date:	07/11/1997
Pay Voucher Date:	07/24/1997
Protest Number:	Not reported
Special Conditions:	Not reported
Fund Analyst:	Bev Snodgrass
Category:	Retail Gas Station
Technical Reviewer:	Joe'l Lambe
Technical Reviewer Phone:	(303) 318-8506
Fund Analyst Phone:	Not reported
Facility ID:	9188
Payee Name:	Khuong Tang
Event ID:	10985
RAP ID:	20942
Commissioned Date:	09/17/2010
Cap Status:	Not reported
Eligibility Type Description:	Tank Owner/Operator
Total Percent Reduction:	5.0%
Total Reimbursement for Event:	\$13,863.78
RAP Type Description:	Original
RAP Status:	Approved
RAP Filed Date:	03/30/2010
Total Reimbursement:	\$25,783.17
Net Reimbursement:	\$13,863.78
Net Reimbursement:	09/17/2010
FPR Date:	10/07/2010
Pay Voucher Date:	Not reported
Protest Number:	W-9 Recd w/ Original RAP 3/30/10 - CAHII
Special Conditions:	Joy Shulman
Fund Analyst:	Retail Gas Station
Category:	Tina Sandoval
Technical Reviewer Phone:	(303) 318-8511
Fund Analyst Phone:	(303) 318-8522

Click here for COSTIS:

#### 20 ARVIDSON PROPERTY 5641 EISENHOWER LOVELAND, CO

RGA LUST:

2012	ARVIDSON PROPERTY	5641 EISENHOWER
2011	ARVIDSON PROPERTY	5641 EISENHOWER
2010	ARVIDSON PROPERTY	5641 EISENHOWER
2009	ARVIDSON PROPERTY	5641 EISENHOWER
2008	ARVIDSON PROPERTY	5641 EISENHOWER
2007	ARVIDSON PROPERTY	5641 EISENHOWER
2006	ARVIDSON PROPERTY	5641 EISENHOWER
2005	ARVIDSON PROPERTY	5641 EISENHOWER
2004	ARVIDSON PROPERTY	5641 EISENHOWER
1998	ARVIDSON PROPERTY	5641 EISENHOWER
1997	ARVIDSON PROPERTY	5641 EISENHOWER

CO RGA LUST S115309174 N/A

EDR ID	Number
--------	--------

Direction Distance				EDR ID Numbe
istance (fl	.)Site		Database(s)	EPA ID Numbe
1	LOVELAND RV RESORT 4421 E EISENHOWER BLVD LOVELAND, CO 80537		CO AST	A100288736 N/A
	AST:	17005		
	Facility ID:	17035		
	Owner:			
	Owner Id:	20712		
	Owner Name:	Loveland Essential Group		
	Owner Address:	4913 Trillium Ln		
	Owner City/State/Zip:	Minneapolis, MN 55435		
	Owner County:	Hennepin		
	Tank Tag:	17035-1		
	Tank Status:	Permanently Closed		
	Date Tank Installed:	06/14/1989		
	Tank Age:	Not reported		
	Tank Contents:	LPG		
	Tank Type:	LPG-AG		
	Tank Tag:	17035-2		
	Tank Status:	Permanently Closed		
	Date Tank Installed:	11/22/2006		
	Tank Age:	Not reported		
	Tank Contents:	LPG		
	Tank Type:	LPG-AG		
	Tank Tag:	17035-3		
	Tank Status:	Permanently Closed		
	Date Tank Installed:	01/26/2011		
	Tank Age:	Not reported		
	Tank Contents:	LPG		
	Tank Type:	LPG-AG		
	Tank Tag:	17035-4		
	Tank Status:	Currently In Use		
	Date Tank Installed:	Not reported		
	Tank Age:	Not reported		
	Tank Contents:	LPG		
	Tank Type:	LPG-AG		
	Click here for COSTIS:			

5505 W EISENHOWER LOVELAND, CO 80538

> RCRA NonGen / NLR: Date form received by agency: 06/07/1999 Facility name: MJR INVESTMENTS INC Facility address: 5505 W EISENHOWER LOVELAND, CO 80538 EPA ID: COD983798653 Mailing address: N 71ST AVE GREELEY, CO 80634 Contact: MANUEL SISNEROS Contact address: 406 N 71ST AVE GREELEY, CO 80634 US Contact country:

# FINDS COD983798653 ECHO

Map ID Direction Distance Distance (ft.)Site

EDR ID Number

Database(s) EPA ID Number

MJR INVESTMENTS INC (Contin	ued)
Contact telephone:	(303) 356-5660
Contact email:	Not reported
EPA Region:	08
Land type:	Private
Classification:	Non-Generator
Description:	Handler: Non-Generators do not presently generate hazardous waste
Owner/Operator Summary:	
Owner/operator name:	MJR CANAAN INVESTMENTS LTD
Owner/operator address:	406 N 71ST AVENUE
	GREELEY, CO 80634
Owner/operator country:	Not reported
Owner/operator telephone:	(303) 356-5660 Drivets
Legal status:	Private
Owner/Operator Type: Owner/Op start date:	Owner Not reported
Owner/Op end date:	Not reported Not reported
Owner/Op end date.	Notreponed
Handler Activities Summary:	
U.S. importer of hazardous w	aste: No
Mixed waste (haz. and radioa	
Recycler of hazardous waste	
Transporter of hazardous was	
Treater, storer or disposer of	HW: No
Underground injection activity	/: No
On-site burner exemption:	No
Furnace exemption:	No
Used oil fuel burner:	No
Used oil processor:	No
User oil refiner:	No
Used oil fuel marketer to burn	
Used oil Specification market	
Used oil transfer facility: Used oil transporter:	No No
Used on transporter.	INU
. Waste code:	D000
. Waste name:	Not Defined
. Waste code:	D006
. Waste name:	CADMIUM
. Waste code:	D007
. Waste name:	CHROMIUM
. Waste code:	D008
. Waste name:	LEAD
Historical Generators:	w 42/40/4002
Date form received by agency Site name:	MJR INVESTMENTS INC
Classification:	Not a generator, verified
Classification.	Not a generator, venneu
Facility Has Received Notices of	f Violations:
Regulation violated:	SR - 262.34(a)(2) 100.10 260.10
Area of violation:	Generators - General

EDR ID Number

Database(s) EPA ID Number

MJR INVESTMENTS INC (Continued)		
Date violation determined: Date achieved compliance:	02/02/1994 2/03/1994	
Violation lead agency: Enforcement action:	State INITIAL 3008(A) COMPLIANCE	
Enforcement action date: Enf. disposition status:	02/02/1994 Not reported	
Enf. disp. status date:	Not reported	
Enforcement lead agency: Proposed penalty amount:	State Not reported	
Final penalty amount:	Not reported	
Paid penalty amount:	Not reported	
Evaluation Action Summary:		
Evaluation date: Evaluation:	08/04/1995 FOCUSED COMPLIANCE INSPECTION	
Area of violation:	Not reported	
Date achieved compliance:	Not reported	
Evaluation lead agency:	State	
Evaluation date:		
Evaluation: Area of violation:	FOCUSED COMPLIANCE INSPECTION Not reported	
Date achieved compliance:	Not reported	
Evaluation lead agency:	State	
Evaluation date:	04/04/1995	
Evaluation: Area of violation:	FOCUSED COMPLIANCE INSPECTION Not reported	
Date achieved compliance:	Not reported	
Evaluation lead agency:	State	
Evaluation date: Evaluation:		
Area of violation:	FOCUSED COMPLIANCE INSPECTION Not reported	
Date achieved compliance:	Not reported	
Evaluation lead agency:	State	
Evaluation date: Evaluation:	08/30/1994 CASE DEVELOPMENT INSPECTION	
Area of violation:	Not reported	
Date achieved compliance:	Not reported	
Evaluation lead agency:	State	
Evaluation date: Evaluation:	08/23/1994 CASE DEVELOPMENT INSPECTION	
Area of violation:	Not reported	
Date achieved compliance:	Not reported	
Evaluation lead agency:	State	
Evaluation date:		
Evaluation: Area of violation:	COMPLIANCE EVALUATION INSPECTION ON-SITE Not reported	
Date achieved compliance:	Not reported	
Evaluation lead agency:	State	
Evaluation date: Evaluation:	12/10/1992 FOCUSED COMPLIANCE INSPECTION	

EDR ID Number

Database(s) **EPA ID Number** 

1000921670

#### **MJR INVESTMENTS INC (Continued)**

Area of violation:	Generators - General
Date achieved compliance:	02/03/1994
Evaluation lead agency:	State

FINDS:

Registry ID:

110002990853

Environmental Interest/Information System

RCRAInfo is a national information system that supports the Resource Conservation and Recovery Act (RCRA) program through the tracking of events and activities related to facilities that generate, transport, and treat, store, or dispose of hazardous waste. RCRAInfo allows RCRA program staff to track the notification, permit, compliance, and corrective action activities required under RCRA.

ECHO: Envid: Registry ID: DFR URL:

1000921670 110002990853 http://echo.epa.gov/detailed\_facility\_report?fid=110002990853

23

#### **INTERSTATE 25 AT US 34** LOVELAND, CO

#### CO ERNS:

Lat/Long: 0/0 Date Entered: 12/04/2000 Time Entered: 10:31:43 Date Reported: 08/03/1999 Reported Time: Not reported ROCKY MTN NEWS Report Taken By: PRP EMail: Not reported NRC Number: Not reported PRP Name: **GRAY TRANSPORTATION** PRP Contact: DARRIN GRAY PRP Address: P O BOX 2365 PRP City,St,Zip: WATERLOO, IA 50704-PRP County: Not reported PRP Phone: 800-234-3930 Phone Extension: Not reported PRP Fax: Not reported Mile Post: Not reported 08/02/1999 Event Date: Event Time: 1899-12-30 Material Type: Hazardous CHLORINE BLEACH Material1: Quantity1: 20 Unit1: Gallons Water Quantity: Not reported Water Unit: Not reported Material2: Not reported Quantity2: Not reported Unit2: Not reported Water Quantity2: Not reported Water Unit2: Not reported Material3: Not reported

CO ERNS S104889437 N/A

Map ID Direction EDR ID Number Distance Distance (ft.)Site Database(s) **EPA ID Number** (Continued) S104889437 Quantity3: Not reported Not reported Unit3: Water Quantity3: Not reported Water unit3: Not reported Source: Highway TRACTOR TRAILER Source Type: Operator Error Cause: Medium: LAND Waterway Affected: Not reported Deaths: Not reported Injuries: Not reported Evacuation: Not reported **Evacuation Num:** Not reported Responders: Not reported Fixed Facility: False Land Impact: True False Air Impact: SurfWater Impact: False Grd Water Impact: False ONE LANE OF INTERSTATE 25 CLOSED FOR TWO HOURS. Action: Additional Info: Not reported Cause Info: DRIVER DRIVER EN ROUTE TO WAL-MART DISTRIBUTION CENTER IN LOVELAND FROM Comments: CHICAGO. THE WEIGHT IN THE TRAILER SHIFTED AND THE TRUCK TUMBLED TO ITS LEFT SIDE. CSP BELIEVES THE DRIVER TOOK THE CURVE OF THE ON-RAMP TOO FAST. Notified: Not reported Responders: Not reported 24 NORTHERN COLORADO REHAILITATION HOSPITAL RCRA-CESQG 1016447765 4401 UNION ST FINDS COR000231720 JOHNSTOWN, CO 80534 ECHO RCRA-CESQG: Date form received by agency: 10/29/2013 Facility name: NORTHERN COLORADO REHAILITATION HOSPITAL Facility address: 4401 UNION ST JOHNSTOWN, CO 80534 EPA ID: COR000231720 Mailing address: UNION ST JOHNSTOWN, CO 80534 Contact: JUSTIN D TURNBULL Contact address: UNION ST JOHNSTOWN, CO 80534 Contact country: US Contact telephone: 970-619-3476 Not reported Contact email: EPA Region: 08 Classification: Conditionally Exempt Small Quantity Generator Description: Handler: generates 100 kg or less of hazardous waste per calendar month, and accumulates 1000 kg or less of hazardous waste at any time; or generates 1 kg or less of acutely hazardous waste per calendar month, and accumulates at any time: 1 kg or less of acutely hazardous waste; or 100 kg or less of any residue or contaminated soil, waste or other debris resulting from the cleanup of a spill, into or on any land or water, of acutely hazardous waste; or generates 100 kg or less of any residue or contaminated soil, waste or other debris resulting from the cleanup of a spill, into or on any land or water, of acutely

MAP FINDINGS

		MAP FINDINGS		
				EDR ID Numbe
(ft.)Site			Database(s)	EPA ID Numbe
NORTHERN COLORADO RE				1016447765
NORTHERN COLORADO RE		ardous waste during any calendar month, and a	accumulatos at anv	1010447703
	time any the o	and us waste during any calendar month, and a second provide the second providet the second providet the second providet the	00 kg or less of ebris resulting from	
Owner/Operator Summary:				
Owner/operator name:	NOF	THERN COLORADO REHABILITATION HOS	SPITA	
Owner/operator address:		ON ST		
		NSTOWN, CO 80534		
Owner/operator country:	US 070	640.2400		
Owner/operator telephon		619-3400		
Legal status: Owner/Operator Type:	Priva Owr			
Owner/Op start date:		9/2013		
Owner/Op end date:		reported		
	1101			
Owner/operator name:	NOF	THERN COLORADO REHABILITATION HOS	SPITA	
Owner/operator address:		ON ST		
		NSTOWN, CO 80534		
Owner/operator country:	US			
Owner/operator telephon	e: 970-	619-3400		
Legal status:	Priva	ate		
Owner/Operator Type:	Ope	rator		
Owner/Op start date:		9/2013		
Owner/Op end date:	Not	reported		
Handler Activities Summary	:			
U.S. importer of hazardo		No		
Mixed waste (haz. and ra				
Recycler of hazardous w	aste:	No		
Transporter of hazardous		No		
Treater, storer or dispose	er of HW:	No		
Underground injection ac	tivity:	No		
On-site burner exemptior	า:	No		
Furnace exemption:		No		
Used oil fuel burner:		No		
Used oil processor:		No		
User oil refiner:		No		
Used oil fuel marketer to		No		
Used oil Specification ma	arketer:	No		
Used oil transfer facility:		No		
Used oil transporter:		No		
. Waste code:	D00	1		
. Waste name:		TABLE WASTE		
. Waste code:	P00	1		
. Waste name:	WH	-BENZOPYRAN-2-ONE, 4-HYDROXY-3-(3-O EN PRESENT AT CONCENTRATIONS GREA TS, WHEN PRESENT AT CONCENTRATION	TER THAN 0.3% (OR)	WARFARIN, &
Violation Status:	No v	iolations found		
FINDS:				
Degistry (D)	4404	056373036		
Registry ID:	1100	)56373936		

Man ID	MAP FINDINGS		
Map ID Direction			EDR ID Number
Distance Distance (ft.)Site		Database(s)	EPA ID Number
NORTHERN CO	OLORADO REHAILITATION HOSPITAL (Continued)		1016447765

Environmental Interest/Information System

RCRAInfo is a national information system that supports the Resource Conservation and Recovery Act (RCRA) program through the tracking of events and activities related to facilities that generate, transport, and treat, store, or dispose of hazardous waste. RCRAInfo allows RCRA program staff to track the notification, permit, compliance, and corrective action activities required under RCRA.

ECHO:
Envid:
Registry ID:
DFR URL:

1016447765 110056373936 http://echo.epa.gov/detailed\_facility\_report?fid=110056373936

#### 24 ADVANCED CARE HOSPITAL OF NORTHERN COLORADO RCRA-CESQG 1016447749 4401A UNION ST FINDS COR000231563 JOHNSTOWN, CO 80534 ECHO RCRA-CESQG: Date form received by agency: 10/29/2013 ADVANCED CARE HOSPITAL OF NORTHERN COLORADO Facility name: Facility address: 4401A UNION ST JOHNSTOWN, CO 80534 EPA ID: COR000231563 Mailing address: UNION ST JOHNSTOWN, CO 80534 Contact: JUSTIN D TURNBULL UNION ST Contact address: JOHNSTOWN, CO 80534 Contact country: US Contact telephone: 970-619-3476 Contact email: Not reported EPA Region: 08 Classification: Conditionally Exempt Small Quantity Generator Handler: generates 100 kg or less of hazardous waste per calendar Description: month, and accumulates 1000 kg or less of hazardous waste at any time; or generates 1 kg or less of acutely hazardous waste per calendar month, and accumulates at any time: 1 kg or less of acutely hazardous waste; or 100 kg or less of any residue or contaminated soil, waste or other debris resulting from the cleanup of a spill, into or on any land or water, of acutely hazardous waste; or generates 100 kg or less of any residue or contaminated soil, waste or other debris resulting from the cleanup of a spill, into or on any land or water, of acutely hazardous waste during any calendar month, and accumulates at any time: 1 kg or less of acutely hazardous waste; or 100 kg or less of any residue or contaminated soil, waste or other debris resulting from the cleanup of a spill, into or on any land or water, of acutely hazardous waste Owner/Operator Summary: ADVANCED CARE HOSPITAL OF NORTHERN CO Owner/operator name: Owner/operator address: UNION ST JOHNSTOWN, CO 80534 Owner/operator country: US Owner/operator telephone: 970-619-3400 Legal status: Private Owner/Operator Type: Operator

EDR ID Number

DVANCED CARE HOSPITAL O	F NORTHERN COLORADO (Continued)		1016447
Owner/Op start date:	10/29/2013		
Owner/Op end date:	Not reported		
Owner/operator name:	ADVANCED CARE HOSPITAL OF NORTHERN CO		
Owner/operator address:	UNION ST		
	JOHNSTOWN, CO 80534		
Owner/operator country:	US		
Owner/operator telephone:	970-619-3400		
Legal status:	Private		
Owner/Operator Type:	Owner		
Owner/Op start date: Owner/Op end date:	10/29/2013 Not reported		
Owner/Op end date.	Not reported		
Handler Activities Summary:			
U.S. importer of hazardous v	vaste: No		
Mixed waste (haz. and radio			
Recycler of hazardous waste			
Transporter of hazardous wa			
Treater, storer or disposer of			
Underground injection activit			
On-site burner exemption: Furnace exemption:	No No		
Used oil fuel burner:	No		
Used oil processor:	No		
User oil refiner:	No		
Used oil fuel marketer to bur	ner: No		
Used oil Specification marke	ter: No		
Used oil transfer facility:	No		
Used oil transporter:	No		
. Waste code:	D001		
. Waste name:	IGNITABLE WASTE		
. Waste code:	P001		
. Waste name:	2H-1-BENZOPYRAN-2-ONE, 4-HYDROXY-3-(3-OXO-1-		
	WHEN PRESENT AT CONCENTRATIONS GREATER 1		
	SALTS, WHEN PRESENT AT CONCENTRATIONS GRI	EATER THAN 0.3	3%
Violation Status:	No violations found		
FINDS:			
De sieter /D	110050001500		
Registry ID:	110056301522		
Environmental Interest/Inforr			
	is a national information system that supports the Resource		
	ion and Recovery Act (RCRA) program through the tracking d activities related to facilities that generate, transport,	. UI	
	store, or dispose of hazardous waste. RCRAInfo allows RC	RA	
	taff to track the notification, permit, compliance, and		
corrective	action activities required under RCRA.		
ECHO:			
Envid:	1016447749		
Registry ID:	110056301522		
DFR URL:	http://echo.epa.gov/detailed_facility_report?fid=	:110056301522	

EDR ID Number

			EDR ID Numbe
(ft.)Site		Database(s)	EPA ID Numbe
THOMPSON RANCH CONVENIENCE LLC 4810 LARIMER PKWY JOHNSTOWN, CO 80534		CO UST	U004175753 N/A
CO UST: Facility ID:	19044		
Owner: Owner Id: Owner Name: Owner Address: Owner City/State/Zip: Owner County:	22025 Thompson Ranch Convenience LLC 20203 Hwy 60 Platteville, CO 80651 Weld		
Tank Tag: Tank Status: Date Tank Installed: Tank Age: Tank Chemical: Tank Type:	19044-1 Currently In Use 03/02/2011 5.43461688229326 Gasoline - Unleaded Regular (RUL) UST		
Tank Tag: Tank Status: Date Tank Installed: Tank Age: Tank Chemical: Tank Type:	19044-2 Currently In Use 03/02/2011 5.43461688229326 Diesel/Gasoline (Multi-Comp) UST		
Click here for COSTIS:			
BONSER PIT		CO MINES	S112332058 N/A
LARIMER (County), CO			
MINES:			
Facility Id: Mine Type: Status Description: Date Status: Permittee: Permit Type: Date Permit Issued: Permit Acreage: Commodity 2: Annual Fee: Required Surety: Required Surety: Required I: Actual Surety: Township: North or South: Range:	M2000156 Surface Active 03/05/2003 Coulson Excavating Company, Inc. 112c 03/05/2003 146 Not reported 791 218003 48 218003 5 N 68		
	THOMPSON RANCH CONVEN 4810 LARIMER PKWY JOHNSTOWN, CO 80534 CO UST: Facility ID: Owner: Owner Id: Owner Name: Owner Address: Owner City/State/Zip: Owner County: Tank Tag: Tank Status: Date Tank Installed: Tank Age: Tank Tag: Tank Tag: Tank Tag: Tank Tag: Tank Status: Date Tank Installed: Tank Age: Tank Status: Date Tank Installed: Tank Age: Tank Age: Tank Chemical: Tank Age: Tank Chemical: Tank Type: Click here for COSTIS: BONSER PIT LARIMER (County), CO MINES: Facility Id: Mine Type: Status Description: Date Status: Permit tee: Permit Type: Date Permit Issued: Permit Acreage: Commodity 2: Annual Fee: Required Surety: Required I: Actual Surety: Township: North or South:	THOMPSON RANCH CONVENIENCE LLC 4310 LARIMER PRWY JOHNSTOWN, CO 80534         CO UST: Facility ID:       19044         Owner: Owner Id:       22025         Owner Name:       Thompson Ranch Convenience LLC         Owner Name:       Thompson Ranch Convenience LLC         Owner City/State/Zip:       Platteville, CO 80651         Owner County:       Weld         Tank Tag:       19044-1         Tank Tag:       Currently in Use         Date Tank Installed:       03/02/2011         Tank Age:       5.43461688229326         Tank Chemical:       Gasoline - Unleaded Regular (RUL)         Tank Tag:       19044-2         Tank Tag:       19044-2         Tank Tag:       03/02/2011         Tank Tag:       19044-2         Tank Tag:       UST         Tank Tag:       19044-2         Tank Tag:       03/02/2011         Tank Tag:       UST         Tank Tag:       UST         Click here for COSTIS:       Diesel/Gasoline (Multi-Comp)         Date Status:       03/05/2003         Permit Type:       Surface         Status Description:       Active         Date Status:       03/05/2003         Permit Issued:       0	THOMPSON RANCH CONVENIENCE LLC 4810 LARIMER PKWY JOHNSTOWN, CO 80534       CO UST Facility ID:       19044         CO UST: Facility ID:       19044         Owner Id:       22025         Owner Name:       Thompson Ranch Convenience LLC         Owner Address:       20203 Hwy 60         Owner City/StateZip:       Platteville, CO 80651         Owner County:       Wield         Tank Tag:       19044-1         Tank Age:       5.4346188223226         Tank Age:       5.4346188223326         Tank Installed:       03/02/2011         Tank Age:       5.4346188223326         Tank Kage:       5.4346188223326         Tank Kage:       5.4346188223326         Tank Installed:       03/02/2011         Tank Age:       5.4346188230326         Tank Installed:       03/02/2011         Tank Issalled:       03/05/2003         Date Tank Installed:       03/05/2003         Tank Type:       112c         Click here for COSTIS:       Date Status:         Date Status:       03/0

06

15 SE

Not reported Not reported

500337.59999999998

Prime Meridian:

Quarter Quarter: Quarter1: UTM X:

Section:

Quarter:

Map ID	MAP FINDINGS		
Direction			EDR ID Number
Distance Distance (ft.)Site		Database(s)	EPA ID Number
BONSER PIT (Continu	ed)		S112332058

## BONSER PIT (Continued)

UTM Y: PS X UTM:	4471855.9000000004 500337.59999999998
PS Y UTM:	4471855.9000000004
Latitutde:	40.399209999999997
Longitude:	-104.99602
Post Mining:	Cropland
Pre Mining:	Cropland
Max Allowed Disturbed Acres	: 65
Affected Acres:	146
Date Last Inspection:	11/12/2009
Mineral Owner:	Private
Surface Owner:	Private
Permit Specialist Assigned:	MAC

#### FLYING W PIT 27

# LARIMER (County), CO

## MINES:

NES:	
Facility Id:	M2005004
Mine Type:	Surface
Status Description:	Active
Date Status:	10/24/2005
Permittee:	Coulson Excavating Company, Inc.
Permit Type:	112c
Date Permit Issued:	10/24/2005
Permit Acreage:	98
Commodity 2:	Not reported
Annual Fee:	791
Required Surety:	268000
Required I:	48
Actual Surety:	268000
Township:	5
North or South:	Ν
Range:	68
Range Direction:	W
Prime Meridian:	06
Section:	22
Quarter:	SW
Quarter Quarter:	Not reported
Quarter1:	Not reported
UTM X:	500422.2000000001
UTM Y:	4471135
PS X UTM:	500377
PS Y UTM:	4471344
Latitutde:	40.39269000000002
Longitude:	-104.99556
Post Mining:	General Agriculture
Pre Mining:	General Agriculture
Max Allowed Disturbed Acres:	73
Affected Acres:	73
Date Last Inspection:	06/17/2010
Mineral Owner:	Private
Surface Owner:	Private
Permit Specialist Assigned:	MAC

#### CO MINES S112332456 N/A

Database(s) EPA ID Number

CO MINES \$112327401 N/A

# LARIMER (County), CO

MINES Facil

INES:	
Facility Id:	M1974021SG
Mine Type:	Surface
Status Description:	Application Withdrawn
Date Status:	07/10/1981
Permittee:	Colorado Division of Highways
Permit Type:	110c
Date Permit Issued:	Not reported
Permit Acreage:	4
Commodity 2:	Not reported
Annual Fee:	0
Required Surety:	0
Required I:	48
Actual Surety:	0
Township:	5
North or South:	N
Range:	68
Range Direction:	W
Prime Meridian:	06
Section:	22
Quarter:	NW
Quarter Quarter:	Not reported
Quarter1:	Not reported
UTM X:	500245.29999999999
UTM Y:	4470725.299999998
PS X UTM:	500245.29999999999
PS Y UTM:	4470725.299999998
Latitutde:	40.38902000000002
Longitude:	-104.99711000000001
Post Mining:	Not reported
Pre Mining:	Not reported
Max Allowed Disturbed Acres:	0
Affected Acres:	0
Date Last Inspection:	Not reported
Mineral Owner:	Private
Surface Owner:	Private
Permit Specialist Assigned:	Not reported

#### CLOVERLEAF KENNEL CLUB 2527 SE FRONTAGE RD LOVELAND, CO 80537

29

RCRA NonGen / NLR: Date form received by agenc	v: 07/25/1997
Facility name:	CLOVERLEAF KENNEL CLUB
Facility address:	2527 SE FRONTAGE RD
	LOVELAND, CO 80537
EPA ID:	COR00008300
Mailing address:	SE FRONTAGE RD
	LOVELAND, CO 80537
Contact:	Not reported
Contact address:	Not reported
	Not reported
Contact country:	US
Contact telephone:	Not reported
Contact email:	Not reported

#### RCRA NonGen / NLR 1001201470 FINDS COR000008300 ECHO

MAP FINDINGS

1001201470

Database(s) **EPA ID Number** 

## CLOVERLEAF KENNEL CLUB (Continued)

EPA Region:	08
Land type:	Facility is not located on Indian land. Additional information is not known.
Classification:	Non-Generator
Description:	Handler: Non-Generators do not presently generate hazardous waste

#### Handler Activities Summary:

U.S. importer of hazardous waste: Mixed waste (haz. and radioactive):	No No
Recycler of hazardous waste:	No
Transporter of hazardous waste:	No
Treater, storer or disposer of HW:	No
Underground injection activity:	No
On-site burner exemption:	No
Furnace exemption:	No
Used oil fuel burner:	No
Used oil processor:	No
User oil refiner:	No
Used oil fuel marketer to burner:	No
Used oil Specification marketer:	No
Used oil transfer facility:	No
Used oil transporter:	No

#### Facility Has Received Notices of Violations:

uoliity 1103 110001700 1401000 01	
Regulation violated:	SR - 279.22 262.11
Area of violation:	Used Oil - Generators
Date violation determined:	07/28/1997
Date achieved compliance:	09/23/1997
Violation lead agency:	State
Enforcement action:	V3 Conversion Compliance Advisory
Enforcement action date:	07/28/1997
Enf. disposition status:	Not reported
Enf. disp. status date:	Not reported
Enforcement lead agency:	State
Proposed penalty amount:	Not reported
Final penalty amount:	Not reported
Paid penalty amount:	Not reported

## **Evaluation Action Summary:**

•	valuation Action Outlinary.	
	Evaluation date:	10/17/1997
	Evaluation:	FOLLOW-UP INSPECTION
	Area of violation:	Not reported
	Date achieved compliance:	Not reported
	Evaluation lead agency:	State
	Evaluation date:	08/26/1997
	Evaluation:	COMPLIANCE EVALUATION INSPECTION ON-SITE
	Area of violation:	Not reported
	Date achieved compliance:	Not reported
	Evaluation lead agency:	State
	Evaluation date:	07/25/1997
	Evaluation:	NON-FINANCIAL RECORD REVIEW
	Area of violation:	Used Oil - Generators

Evaluation.	NON-FINANCIAL RECORD R
Area of violation:	Used Oil - Generators
Date achieved compliance:	09/23/1997
Evaluation lead agency:	State

EDR ID Number

Database(s) **EPA ID Number CLOVERLEAF KENNEL CLUB (Continued)** 1001201470 FINDS: 110002998249 Registry ID: Environmental Interest/Information System RCRAInfo is a national information system that supports the Resource Conservation and Recovery Act (RCRA) program through the tracking of events and activities related to facilities that generate, transport, and treat, store, or dispose of hazardous waste. RCRAInfo allows RCRA program staff to track the notification, permit, compliance, and corrective action activities required under RCRA. ECHO: Envid: 1001201470 Registry ID: 110002998249 DFR URL: http://echo.epa.gov/detailed\_facility\_report?fid=110002998249 VJ'S DELI U004008168 CO LUST CO UST N/A LOVELAND, CO 80537 LUST: Facility Id: 6011 Status: Closed Event ID: 538 05/20/1992 Confirmed Release: 05/20/1992 Log Date: Click here for COSTIS: CO UST: 6011 Facility ID: Owner: Owner Id: 3850 Virginia M Johnson Owner Name: Virginia M Johnson Owner: Owner Address: 1819 N Garfield Owner City/State/Zip: Loveland, CO 80538 Owner County: Larimer Tank Tag: 6011-1 Permanently Closed Tank Status: Date Tank Installed: 04/09/1967 Not reported Tank Age: Tank Chemical: Diesel Tank Type: UST 6011-2 Tank Tag: Tank Status: Permanently Closed Date Tank Installed: 04/09/1967

30

# 6163 E CR 16

Tank Age:

Tank Type:

Tank Chemical:

Not reported

Gasoline

UST

TC4708388.8s Page 132 of 169

		MAP FINDINGS		
Map ID Direction	Ч			EDR ID Number
Distance Distance (f	t )Site		Database(s)	EPA ID Number
	VJ'S DELI (Continued)			U004008168
	Tank Status:PoDate Tank Installed:04Tank Age:NoTank Chemical:G	011-3 ermanently Closed 4/09/1967 ot reported asoline ST		
	Click here for COSTIS:			
31	TA OPERATING - JOHNSON'S COR 2842 SE FRONTAGE RD JOHNSTOWN, CO 80537	NER	CO LUST TRUST CO AIRS	S102719378 N/A
	CO LUST TRUST: Facility ID: Payee Name: Event ID: RAP ID: Commissioned Date: Cap Status: Eligibility Type Description: Total Percent Reduction: Total Reimbursement for Event: RAP Type Description: RAP Status: RAP Filed Date: Total Reimbursement: Net Reimbursement: FPR Date: Pay Voucher Date: Protest Number: Special Conditions: Fund Analyst: Category: Technical Reviewer: Technical Reviewer Phone: Fund Analyst Phone: Facility ID: Payee Name: Event ID: RAP ID: Commissioned Date: Cap Status: Eligibility Type Description: Total Percent Reduction: Total Percent Reduction: Total Reimbursement for Event: RAP Type Description: RAP Status: RAP Filed Date: Total Reimbursement: Net Reimbursement: FPR Date: Pay Voucher Date: Protest Number: Special Conditions: Fund Analyst: Category:	9880 Johnson's Corners, Inc. 2502 6995 Not reported Tank Owner/Operator 8.0% \$727,754.73 Supplemental Approved 12/24/2002 \$10,127.56 \$9,258.71 03/18/2003 04/03/2003 Not reported Not reported Carolyn Skaggs Retail Gas Station w/ LPG Vinny Secondo (303) 318-8514 303-318-8540 9880 Johnson's Corners, Inc. 2502 11295 Not reported Not reported Not reported Not reported Tank Owner/Operator 8.0% \$727,754.73 eRAP Supplemental Approved 03/22/2005 \$30,275.87 \$27,853.80 07/06/2005 Not reported Not reported		

Database(s) EPA ID Number

S102719378

#### TA OPERATING - JOHNSON'S CORNER (Continued)

**Technical Reviewer:** Vinny Secondo Technical Reviewer Phone: (303) 318-8511 303-318-8540 Fund Analyst Phone: Facility ID: 9880 Johnson's Corners, Inc. Payee Name: Event ID: 2502 RAP ID: 25837 Commissioned Date: Not reported Cap Status: Not reported Eligibility Type Description: Tank Owner/Operator **Total Percent Reduction:** 0.0 Total Reimbursement for Event: \$727,754.73 RAP Type Description: State Lead **RAP Status:** Approved RAP Filed Date: 06/30/2012 \$216,060.80 Total Reimbursement: Net Reimbursement: \$216,060.80 FPR Date: 06/30/2012 Pay Voucher Date: Not reported Protest Number: Not reported **Special Conditions:** ADDRESS CHANGE DUE TO NEW W-9; 8% reduction will be added back if customer pays it Fund Analyst: Joy Shulman Category: Retail Gas Station w/ LPG **Technical Reviewer:** Vinny Secondo **Technical Reviewer Phone:** (303) 318-8511 Fund Analyst Phone: 303-318-8540 Facility ID: 9880 Payee Name: Johnson's Corners, Inc. Event ID: 2502 RAP ID: 25838 Commissioned Date: Not reported Not reported Cap Status: Tank Owner/Operator Eligibility Type Description: **Total Percent Reduction:** 0.0 Total Reimbursement for Event: \$727,754.73 RAP Type Description: State Lead **RAP Status:** Approved RAP Filed Date: 09/30/2012 \$6,091.75 Total Reimbursement: Net Reimbursement: \$12,665.56 FPR Date: 09/30/2012 Pay Voucher Date: Not reported Protest Number: Not reported **Special Conditions:** ADDRESS CHANGE DUE TO NEW W-9; 8% reduction will be added back if customer pays it Fund Analyst: Joy Shulman Retail Gas Station w/ LPG Category: **Technical Reviewer:** Vinny Secondo **Technical Reviewer Phone:** (303) 318-8511 303-318-8540 Fund Analyst Phone: Facility ID: 9880 Pavee Name: Johnson's Corners, Inc. Event ID: 2502

Map ID Direction Distance Distance (ft.)Site

EDR ID Number

Database(s) EPA ID Number

S102719378

#### TA OPERATING - JOHNSON'S CORNER (Continued) RAP ID: 26253 Commissioned Date: Not reported Cap Status: Not reported Tank Owner/Operator Eligibility Type Description: **Total Percent Reduction:** 0.0 Total Reimbursement for Event: \$727,754.73 **RAP** Type Description: State Lead RAP Status: Approved RAP Filed Date: 03/31/2013 Total Reimbursement: \$25,953.71 \$25,953.71 Net Reimbursement: Not reported FPR Date: Pay Voucher Date: Not reported Protest Number: Not reported ADDRESS CHANGE DUE TO NEW W-9; 8% reduction will be added back if **Special Conditions:** customer pays it Fund Analyst: Joy Shulman Category: Retail Gas Station w/ LPG **Technical Reviewer:** Vinny Secondo Technical Reviewer Phone: (303) 318-8511 Fund Analyst Phone: 303-318-8540 9880 Facility ID: Payee Name: Johnson's Corners, Inc. Event ID: 2502 RAP ID: 5136 Commissioned Date: 01/18/2002 Cap Status: Not reported Eligibility Type Description: Tank Owner/Operator **Total Percent Reduction:** 8.0% Total Reimbursement for Event: \$727,754.73 RAP Type Description: Original **RAP Status:** Approved **RAP Filed Date:** 05/23/2001 Total Reimbursement: \$22,918.97 Net Reimbursement: \$11,874.57 01/18/2002 FPR Date: Pay Voucher Date: 01/30/2002 Protest Number: Not reported **Special Conditions:** Not reported **Bev Snodgrass** Fund Analyst: Category: Retail Gas Station w/ LPG **Technical Reviewer:** Vinny Secondo **Technical Reviewer Phone:** (303) 318-8506 Fund Analyst Phone: 303-318-8540 Facility ID: 9880

Payee Name: Johnson's Corners, Inc. Event ID: 2502 RAP ID: 6141 Commissioned Date: Not reported Cap Status: Not reported Tank Owner/Operator Eligibility Type Description: **Total Percent Reduction:** 8.0% Total Reimbursement for Event: \$727,754.73 RAP Type Description: Supplemental **RAP Status:** Approved

05/10/2002

Map ID Direction Distance Distance (ft.)Site

#### EDR ID Number

Database(s) EPA ID Number

#### TA OPERATING - JOHNSON'S CORNER (Continued)

**RAP Filed Date:** 

Total Reimbursement: \$25,538.70 \$23,061.46 Net Reimbursement: 07/24/2002 FPR Date: Pay Voucher Date: 08/07/2002 Protest Number: Not reported **Special Conditions:** Not reported Fund Analyst: Joy Shulman Retail Gas Station w/ LPG Category: **Technical Reviewer:** Vinny Secondo **Technical Reviewer Phone:** (303) 318-8511 Fund Analyst Phone: 303-318-8540 Facility ID: 9880 Payee Name: Johnson's Corners, Inc. Event ID: 2502 RAP ID: 10790 Commissioned Date: Not reported Cap Status: Not reported Eligibility Type Description: Tank Owner/Operator **Total Percent Reduction:** 8.0% \$727,754.73 Total Reimbursement for Event: **RAP** Type Description: eRAP Supplemental **RAP Status**: Approved RAP Filed Date: 01/24/2005 Total Reimbursement: \$28,170.43 Net Reimbursement: \$25,916.80 FPR Date: 05/10/2005 Pay Voucher Date: 05/17/2005 Protest Number: Not reported **Special Conditions:** Not reported Fund Analyst: Joy Shulman Category: Retail Gas Station w/ LPG **Technical Reviewer:** Vinny Secondo (303) 318-8511 Technical Reviewer Phone: 303-318-8540 Fund Analyst Phone: Facility ID: 9880 Payee Name: Johnson's Corners, Inc. Event ID: 2502 RAP ID: 10880 Commissioned Date: Not reported Cap Status: Not reported Eligibility Type Description: Tank Owner/Operator Total Percent Reduction: 8.0% Total Reimbursement for Event: \$727,754.73 **RAP** Type Description: eRAP Supplemental **RAP Status:** Approved **RAP Filed Date:** 02/03/2005 \$81,893.45 Total Reimbursement: Net Reimbursement: \$75,341.97 FPR Date: 05/10/2005 05/17/2005 Pay Voucher Date: Protest Number: Not reported **Special Conditions:** Not reported Fund Analyst: Jov Shulman Category: Retail Gas Station w/ LPG

#### S102719378

Database(s) **EPA ID Number** 

S102719378

#### TA OPERATING - JOHNSON'S CORNER (Continued)

**Technical Reviewer:** Vinny Secondo Technical Reviewer Phone: (303) 318-8511 303-318-8540 Fund Analyst Phone: Facility ID: 9880 Johnson's Corners, Inc. Payee Name: Event ID: 2502 RAP ID: 7958 Commissioned Date: Not reported Cap Status: Not reported Eligibility Type Description: Tank Owner/Operator Total Percent Reduction: 8.0% Total Reimbursement for Event: \$727,754.73 **RAP** Type Description: eRAP Supplemental **RAP Status:** Approved RAP Filed Date: 07/21/2003 \$17,362.30 Total Reimbursement: Net Reimbursement: \$15,973.32 FPR Date: 08/26/2003 Pay Voucher Date: 09/11/2003 Not reported Protest Number: **Special Conditions:** Not reported Fund Analyst: Jov Shulman Category: Retail Gas Station w/ LPG **Technical Reviewer:** Vinny Secondo (303) 318-8511 Technical Reviewer Phone: Fund Analyst Phone: 303-318-8540 Facility ID: 9880 Payee Name: Johnson's Corners, Inc. Event ID: 2502 RAP ID: 8522 Commissioned Date: Not reported Cap Status: Not reported Eligibility Type Description: Tank Owner/Operator **Total Percent Reduction:** 8.0% \$727,754.73 Total Reimbursement for Event: RAP Type Description: eRAP Supplemental **RAP Status:** Approved **RAP Filed Date:** 11/28/2003 Total Reimbursement: \$13,249.34 \$12,189.39 Net Reimbursement: FPR Date: 01/12/2004 Pay Voucher Date: 01/22/2004 Protest Number: Not reported **Special Conditions:** Not reported Fund Analyst: Joy Shulman Category: Retail Gas Station w/ LPG **Technical Reviewer:** Vinny Secondo (303) 318-8511 Technical Reviewer Phone: Fund Analyst Phone: 303-318-8540 9880 Facility ID: Payee Name: Johnson's Corners, Inc. Event ID:

2502 13082 Not reported

RAP ID:

Commissioned Date:

#### Map ID Direction Distance Distance (ft.)Site

#### MAP FINDINGS

EDR ID Number

Database(s) EPA ID Number

S102719378

#### TA OPERATING - JOHNSON'S CORNER (Continued)

Cap Status: Not reported Eligibility Type Description: Tank Owner/Operator **Total Percent Reduction:** 8.0% Total Reimbursement for Event: \$727,754.73 RAP Type Description: eRAP Supplemental **RAP Status:** Approved RAP Filed Date: 12/22/2005 Total Reimbursement: \$65,340.73 \$60,141.83 Net Reimbursement: FPR Date: 02/28/2006 03/24/2006 Pay Voucher Date: Protest Number: Not reported **Special Conditions:** Not reported Fund Analyst: Joy Shulman Category: Retail Gas Station w/ LPG **Technical Reviewer: Technical Reviewer Phone:** Fund Analyst Phone: 9880 Facility ID: Payee Name: Event ID: 2502 RAP ID: 29193 Commissioned Date: Not reported Cap Status: Not reported Eligibility Type Description: **Total Percent Reduction:** 0.0 Total Reimbursement for Event: \$727,754.73 RAP Type Description: State Lead **RAP Status:** Approved **RAP Filed Date:** 04/01/2013 Total Reimbursement: \$16,815.92 \$16,815.92 Net Reimbursement: FPR Date: Not reported Pay Voucher Date: Not reported Protest Number: Not reported **Special Conditions:** Fund Analyst: Joy Shulman Category: Technical Reviewer: **Technical Reviewer Phone:** Fund Analyst Phone: Facility ID: 9880 Payee Name: Event ID: 2502 RAP ID: 29484 Commissioned Date: Not reported Cap Status: Not reported Eligibility Type Description:

**Total Percent Reduction:** 

**RAP** Type Description:

Total Reimbursement:

RAP Status:

RAP Filed Date:

Total Reimbursement for Event:

#### Vinny Secondo (303) 318-8511 303-318-8540 9880 Johnson's Corners, Inc. 2502 29193 Not reported Not reported Tank Owner/Operator 0.0 \$727,754.73 State Lead Approved 04/01/2013 \$16,815.92 \$16,815.92 Not reported Not reported Not reported Not reported ADDRESS CHANGE DUE TO NEW W-9; 8% reduction will be added back if customer pays it Joy Shulman Retail Gas Station w/ LPG Vinny Secondo (303) 318-8511 303-318-8540 9880 Johnson's Corners, Inc. 2502 29484 Not reported Not repo

0.0

\$727,754.73

State Lead

Approved

07/01/2013

\$80,721.14

Map ID Direction Distance Distance (ft.)Site

EDR ID Number

Database(s) EPA ID Number

#### TA OPERATING - JOHNSON'S CORNER (Continued)

S102719378

\$80,721.14 Net Reimbursement: FPR Date: Not reported Not reported Pay Voucher Date: Protest Number: Not reported **Special Conditions:** ADDRESS CHANGE DUE TO NEW W-9; 8% reduction will be added back if customer pays it Fund Analyst: Joy Shulman Retail Gas Station w/ LPG Category: Technical Reviewer: Vinny Secondo Technical Reviewer Phone: (303) 318-8511 Fund Analyst Phone: 303-318-8540 Facility ID: 9880 Payee Name: Johnson's Corners, Inc. Event ID: 2502 RAP ID: 14341 Commissioned Date: Not reported Cap Status: Not reported Eligibility Type Description: Tank Owner/Operator Total Percent Reduction: 8.0% Total Reimbursement for Event: \$727,754.73 **RAP** Type Description: eRAP Supplemental **RAP Status:** Approved **RAP Filed Date:** 07/20/2006 Total Reimbursement: \$6,698.37 \$5,998.62 Net Reimbursement: FPR Date: 10/23/2006 Pay Voucher Date: 11/07/2006 Protest Number: Not reported Not reported **Special Conditions:** Joy Shulman Fund Analyst: Category: Retail Gas Station w/ LPG **Technical Reviewer:** Vinny Secondo **Technical Reviewer Phone:** (303) 318-8511 303-318-8540 Fund Analyst Phone: Facility ID: 9880 Payee Name: Johnson's Corners, Inc. Event ID: 2502 RAP ID: 15675 Commissioned Date: Not reported Cap Status: Not reported Eligibility Type Description: Tank Owner/Operator **Total Percent Reduction:** 8.0% Total Reimbursement for Event: \$727,754.73 eRAP Supplemental **RAP** Type Description: **RAP Status:** Approved **RAP Filed Date:** 04/03/2007 Total Reimbursement: \$19,122.69 Net Reimbursement: \$17,592.88 FPR Date: 05/22/2007 Pay Voucher Date: 06/12/2007 Protest Number: Not reported **Special Conditions:** Not reported Fund Analyst: Joy Shulman Retail Gas Station w/ LPG Category: Technical Reviewer: Vinny Secondo

Database(s) EPA ID Number

#### TA OPERATING - JOHNSON'S CORNER (Continued)

**Technical Reviewer Phone:** (303) 318-8511 303-318-8540 Fund Analyst Phone: 9880 Facility ID: Payee Name: Johnson's Corners, Inc. Event ID: 2502 RAP ID: 10164 Commissioned Date: Not reported Cap Status: Not reported Eligibility Type Description: Tank Owner/Operator **Total Percent Reduction:** 8.0% Total Reimbursement for Event: \$727,754.73 RAP Type Description: eRAP Supplemental **RAP Status:** Approved 09/23/2004 **RAP Filed Date:** Total Reimbursement: \$24,507.83 \$22.547.20 Net Reimbursement: FPR Date: 05/10/2005 Pay Voucher Date: 05/17/2005 Protest Number: Not reported **Special Conditions:** Not reported Fund Analyst: Joy Shulman Retail Gas Station w/ LPG Category: **Technical Reviewer:** Vinny Secondo Technical Reviewer Phone: (303) 318-8511 Fund Analyst Phone: 303-318-8540 Facility ID: 9880 Payee Name: Johnson's Corners, Inc. Event ID: 2502 RAP ID: 17307 Commissioned Date: Not reported Cap Status: Not reported Eligibility Type Description: Tank Owner/Operator **Total Percent Reduction:** 8.0% \$727,754.73 Total Reimbursement for Event: RAP Type Description: eRAP Supplemental **RAP Status:** Approved 03/21/2008 **RAP Filed Date:** Total Reimbursement: \$22,756.29 Net Reimbursement: \$20,935.79 04/14/2008 FPR Date: Pay Voucher Date: 04/24/2008 Protest Number: Not reported Not reported **Special Conditions:** Fund Analyst: Joy Shulman Category: Retail Gas Station w/ LPG **Technical Reviewer:** Vinny Secondo Technical Reviewer Phone: (303) 318-8511 Fund Analyst Phone: 303-318-8540 Facility ID: 9880 Payee Name: Johnson's Corners, Inc. Event ID: 2502 RAP ID: 18079 Commissioned Date: Not reported Cap Status: Not reported

#### S102719378

Map ID Direction Distance Distance (ft.)Site

#### EDR ID Number

Database(s) EPA ID Number

S102719378

### TA OPERATING - JOHNSON'S CORNER (Continued)

Eligibility Type Description: Tank Owner/Operator **Total Percent Reduction:** 8.0% Total Reimbursement for Event: \$727,754.73 eRAP Supplemental **RAP** Type Description: **RAP Status:** Approved **RAP Filed Date:** 09/09/2008 \$17,848.81 Total Reimbursement: Net Reimbursement: \$16,420.90 10/08/2008 FPR Date: Pay Voucher Date: 10/22/2008 Not reported Protest Number: Not reported **Special Conditions:** Fund Analyst: Joy Shulman Category: Retail Gas Station w/ LPG **Technical Reviewer:** Vinny Secondo **Technical Reviewer Phone:** (303) 318-8511 Fund Analyst Phone: 303-318-8540 Facility ID: 9880 Johnson's Corners, Inc. Payee Name: Event ID: 2502 RAP ID: 19131 Commissioned Date: Not reported Cap Status: Not reported Eligibility Type Description: Tank Owner/Operator **Total Percent Reduction:** 8.0% Total Reimbursement for Event: \$727,754.73 **RAP Type Description:** eRAP Supplemental **RAP Status:** Approved 03/24/2009 **RAP Filed Date:** Total Reimbursement: \$14,241.04 Net Reimbursement: \$13,101.76 05/01/2009 FPR Date: Pay Voucher Date: 05/12/2009 Protest Number: Not reported Not reported **Special Conditions:** Fund Analyst: Joy Shulman Category: Retail Gas Station w/ LPG **Technical Reviewer:** Vinny Secondo **Technical Reviewer Phone:** (303) 318-8511 Fund Analyst Phone: 303-318-8540 Facility ID: 9880 Payee Name: Johnson's Corners, Inc. Event ID: 2502 RAP ID: 20250 Commissioned Date: Not reported Cap Status: Not reported Eligibility Type Description: Tank Owner/Operator Total Percent Reduction: 8.0% Total Reimbursement for Event: \$727,754.73 RAP Type Description: eRAP Supplemental **RAP Status:** Approved RAP Filed Date: 11/06/2009 Total Reimbursement: \$19,198.04 \$17.328.60 Net Reimbursement:

11/30/2009

FPR Date:

Map ID Direction Distance Distance (ft.)Site

EDR ID Number

Database(s) EPA ID Number

# S102719378

#### TA OPERATING - JOHNSON'S CORNER (Continued)

12/23/2009 Not reported ADDRESS CHANGE DUE TO NEW W-9 Joy Shulman Retail Gas Station w/ LPG Vinny Secondo (303) 318-8511 303-318-8540

Click here for COSTIS:

Pay Voucher Date:

Special Conditions:

Category: Technical Reviewer:

Fund Analyst Phone:

Technical Reviewer Phone:

Protest Number:

Fund Analyst:

CO AIRS:

O AIRS:	
County/Plant ID:	069-0410
Contact Person:	DENNIS MILAZZO
Contact Phone:	(440)808-3298
Latitude:	402207.38
Longitude:	1045915.19
SIC Primary:	5171
NAICS Primary:	424710
Unique Emmission Unit ID:	001
Construction Permit Number:	05LR0249
Emission Unit Description:	BULK FUEL PLANT
Full Pollutant Name:	BENZENE
Site-wide Estimated Emissions:	0.0000000
Site-wide Estimated Emissions Units:	Tons Per Year
County/Plant ID:	069-0410
Contact Person:	DENNIS MILAZZO
Contact Phone:	(440)808-3298
Latitude:	402207.38
Longitude:	1045915.19
SIC Primary:	5171
NAICS Primary:	424710
Unique Emmission Unit ID:	001
Construction Permit Number:	05LR0249
Emission Unit Description:	BULK FUEL PLANT
Full Pollutant Name:	ETHYL BENZENE
Site-wide Estimated Emissions:	0.0000000
Site-wide Estimated Emissions Units:	Tons Per Year
County/Plant ID:	069-0410
Contact Person:	DENNIS MILAZZO
Contact Phone:	(440)808-3298
Latitude:	402207.38
Longitude:	1045915.19
SIC Primary:	5171
NAICS Primary:	424710
Unique Emmission Unit ID:	001
Construction Permit Number:	05LR0249
Emission Unit Description:	BULK FUEL PLANT
Full Pollutant Name:	HEXANE,N-
Site-wide Estimated Emissions:	0.0000000
Site-wide Estimated Emissions Units:	Tons Per Year
County/Plant ID:	069-0410 DENNIS MILAZZO

Contact Person:DENNIS MILAZZOContact Phone:(440)808-3298

Map ID Direction Distance Distance (ft.)Site

EDR ID Number

Database(s) EPA ID Number

S102719378

TA OPERATING - JOHNSON'S CORNER	(Continued)
Latitude:	402207.38
Longitude:	1045915.19
SIC Primary:	5171
NAICS Primary:	424710
Unique Emmission Unit ID:	001
Construction Permit Number:	05LR0249
Emission Unit Description:	BULK FUEL PLANT
Full Pollutant Name:	PENTANE, 2,2,4-TRIMETHYL-
Site-wide Estimated Emissions:	0.000000
Site-wide Estimated Emissions Units:	Tons Per Year
County/Plant ID:	069-0410
Contact Person:	DENNIS MILAZZO
Contact Phone:	(440)808-3298
Latitude:	402207.38
Longitude:	1045915.19
SIC Primary:	5171
NAICS Primary:	424710
Unique Emmission Unit ID:	001
Construction Permit Number:	05LR0249
Emission Unit Description:	BULK FUEL PLANT
Full Pollutant Name:	TOLUENE
Site-wide Estimated Emissions:	0.000000
Site-wide Estimated Emissions Units:	Tons Per Year
County/Plant ID:	069-0410
Contact Person:	DENNIS MILAZZO
Contact Phone:	(440)808-3298
Latitude:	402207.38
Longitude:	1045915.19
SIC Primary: NAICS Primary:	5171 424710
Unique Emmission Unit ID:	001
Construction Permit Number:	05LR0249
Emission Unit Description:	BULK FUEL PLANT
Full Pollutant Name:	VOLATILE ORGANIC COMPOUNDS
Site-wide Estimated Emissions:	7.1598450
Site-wide Estimated Emissions Units:	Tons Per Year
County/Plant ID:	069-0410
Contact Person:	DENNIS MILAZZO
Contact Phone:	(440)808-3298
Latitude:	402207.38
Longitude:	1045915.19
SIC Primary:	5171
NAICS Primary:	424710
Unique Emmission Unit ID:	001
Construction Permit Number:	05LR0249
Emission Unit Description: Full Pollutant Name:	BULK FUEL PLANT
Full Pollutant Name: Site-wide Estimated Emissions:	XYLENES 0.0000000
Site-wide Estimated Emissions: Site-wide Estimated Emissions Units:	
County/Plant ID:	069-0410
Contact Person:	DENNIS MILAZZO
Contact Phone:	(440)808-3298
Latitude:	402207.38

Map ID Direction Distance Distance (ft.)Site

EDR ID Number

Database(s) EPA ID Number

# S102719378

#### TA OPERATING - JOHNSON'S CORNER (Continued)

Longitude: 1045915.19 SIC Primary: 5171 NAICS Primary: 424710 Unique Emmission Unit ID: 002 Construction Permit Number: 05LR0249 Emission Unit Description: SERVICE STATION GASOLINE Full Pollutant Name: BENZENE Site-wide Estimated Emissions: 0.0000000 Site-wide Estimated Emissions Units: Tons Per Year

County/Plant ID:	069-0410
Contact Person:	DENNIS MILAZZO
Contact Phone:	(440)808-3298
Latitude:	402207.38
Longitude:	1045915.19
SIC Primary:	5171
NAICS Primary:	424710
Unique Emmission Unit ID:	002
Construction Permit Number:	05LR0249
Emission Unit Description:	SERVICE STATION GASOLINE
Full Pollutant Name:	ETHYL BENZENE
Site-wide Estimated Emissions:	0.000000
Site-wide Estimated Emissions Units:	Tons Per Year

County/Plant ID:	069-0410
Contact Person:	DENNIS MILAZZO
Contact Phone:	(440)808-3298
Latitude:	402207.38
Longitude:	1045915.19
SIC Primary:	5171
NAICS Primary:	424710
Unique Emmission Unit ID:	002
Construction Permit Number:	05LR0249
Emission Unit Description:	SERVICE STATION GASOLINE
Full Pollutant Name:	HEXANE,N-
Site-wide Estimated Emissions:	0.0000000
Site-wide Estimated Emissions Units:	Tons Per Year

<u>Click this hyperlink</u> while viewing on your computer to access 4 additional CO AIRS: record(s) in the EDR Site Report.

#### PETRO #399 2842 SE FRONTAGE RD JOHNSTOWN, CO 80534

CO UST: Facility ID:

31

9880

22687

Cuyahoga

9880-11

Currently In Use

TA Operating LLC

24601 Center Ridge Rd

Westlake, OH 44145

Owner: Owner Id: Owner Name: Owner Address: Owner City/State/Zip: Owner County:

> Tank Tag: Tank Status:

CO UST U003977910 CO AST N/A

TC4708388.8s Page 144 of 169

Map ID Direction Distance Distance (ft.)Site

EDR ID Number

ETRO #399 (Continued)		U003977910
Date Tank Installed:	08/05/2004	
Tank Age:	12.0099593480467	
Tank Chemical:	Diesel/Gasoline (Multi-Comp)	
Tank Type:	UST	
raint type.		
Tank Tag:	9880-12	
Tank Status:	Currently In Use	
Date Tank Installed:	08/05/2004	
Tank Age:	12.0099593480467	
Tank Chemical:	Diesel/Gasoline (Multi-Comp)	
Tank Type:	UST	
Tank Tag:	9880-13	
Tank Status:	Currently In Use	
Date Tank Installed:	12/19/2003	
Tank Age:	12.6400963343481	
Tank Chemical:	Diesel	
Tank Type:	UST	
Task Task	0000.44	
Tank Tag: Tank Status:	9880-14	
Date Tank Installed:	Currently In Use 12/19/2003	
Tank Age:	12.6400963343481	
Tank Chemical:	Diesel	
Tank Type:	UST	
Click here for COSTIS:		
AST:	0880	
Facility ID:	9880	
Owner:		
Owner Id:	20202	
Owner Id: Owner Name:	22687	
Owner Name:	TA Operating LLC	
Owner Name: Owner Address:	TA Operating LLC 24601 Center Ridge Rd	
Owner Name: Owner Address: Owner City/State/Zip:	TA Operating LLC 24601 Center Ridge Rd Westlake, OH 44145	
Owner Name: Owner Address: Owner City/State/Zip: Owner County:	TA Operating LLC 24601 Center Ridge Rd Westlake, OH 44145 Cuyahoga	
Owner Name: Owner Address: Owner City/State/Zip:	TA Operating LLC 24601 Center Ridge Rd Westlake, OH 44145 Cuyahoga 9880-1	
Owner Name: Owner Address: Owner City/State/Zip: Owner County:	TA Operating LLC 24601 Center Ridge Rd Westlake, OH 44145 Cuyahoga	
Owner Name: Owner Address: Owner City/State/Zip: Owner County: Tank Tag:	TA Operating LLC 24601 Center Ridge Rd Westlake, OH 44145 Cuyahoga 9880-1	
Owner Name: Owner Address: Owner City/State/Zip: Owner County: Tank Tag: Tank Tag: Tank Status: Date Tank Installed: Tank Age:	TA Operating LLC 24601 Center Ridge Rd Westlake, OH 44145 Cuyahoga 9880-1 Permanently Closed 01/01/1954 Not reported	
Owner Name: Owner Address: Owner City/State/Zip: Owner County: Tank Tag: Tank Tag: Tank Status: Date Tank Installed: Tank Age: Tank Contents:	TA Operating LLC 24601 Center Ridge Rd Westlake, OH 44145 Cuyahoga 9880-1 Permanently Closed 01/01/1954	
Owner Name: Owner Address: Owner City/State/Zip: Owner County: Tank Tag: Tank Tag: Tank Status: Date Tank Installed: Tank Age:	TA Operating LLC 24601 Center Ridge Rd Westlake, OH 44145 Cuyahoga 9880-1 Permanently Closed 01/01/1954 Not reported	
Owner Name: Owner Address: Owner City/State/Zip: Owner County: Tank Tag: Tank Tag: Tank Status: Date Tank Installed: Tank Age: Tank Contents: Tank Type: Tank Tag:	TA Operating LLC 24601 Center Ridge Rd Westlake, OH 44145 Cuyahoga 9880-1 Permanently Closed 01/01/1954 Not reported Gasoline AST 9880-10	
Owner Name: Owner Address: Owner City/State/Zip: Owner County: Tank Tag: Tank Status: Date Tank Installed: Tank Age: Tank Contents: Tank Type: Tank Tag: Tank Tag: Tank Status:	TA Operating LLC 24601 Center Ridge Rd Westlake, OH 44145 Cuyahoga 9880-1 Permanently Closed 01/01/1954 Not reported Gasoline AST 9880-10 Permanently Closed	
Owner Name: Owner Address: Owner City/State/Zip: Owner County: Tank Tag: Tank Status: Date Tank Installed: Tank Age: Tank Contents: Tank Type: Tank Tag: Tank Tag: Tank Status: Date Tank Installed:	TA Operating LLC 24601 Center Ridge Rd Westlake, OH 44145 Cuyahoga 9880-1 Permanently Closed 01/01/1954 Not reported Gasoline AST 9880-10 Permanently Closed Not reported	
Owner Name: Owner Address: Owner City/State/Zip: Owner County: Tank Tag: Tank Status: Date Tank Installed: Tank Age: Tank Contents: Tank Type: Tank Tag: Tank Tag: Tank Status: Date Tank Installed: Tank Age:	TA Operating LLC 24601 Center Ridge Rd Westlake, OH 44145 Cuyahoga 9880-1 Permanently Closed 01/01/1954 Not reported Gasoline AST 9880-10 Permanently Closed Not reported Not reported Not reported	
Owner Name: Owner Address: Owner City/State/Zip: Owner County: Tank Tag: Tank Status: Date Tank Installed: Tank Age: Tank Contents: Tank Type: Tank Tag: Tank Tag: Tank Status: Date Tank Installed: Tank Age: Tank Age: Tank Contents:	TA Operating LLC 24601 Center Ridge Rd Westlake, OH 44145 Cuyahoga 9880-1 Permanently Closed 01/01/1954 Not reported Gasoline AST 9880-10 Permanently Closed Not reported Not reported Not reported Kerosene	
Owner Name: Owner Address: Owner City/State/Zip: Owner County: Tank Tag: Tank Status: Date Tank Installed: Tank Age: Tank Contents: Tank Type: Tank Tag: Tank Tag: Tank Status: Date Tank Installed: Tank Age:	TA Operating LLC 24601 Center Ridge Rd Westlake, OH 44145 Cuyahoga 9880-1 Permanently Closed 01/01/1954 Not reported Gasoline AST 9880-10 Permanently Closed Not reported Not reported Not reported	
Owner Name: Owner Address: Owner City/State/Zip: Owner County: Tank Tag: Tank Status: Date Tank Installed: Tank Age: Tank Contents: Tank Type: Tank Tag: Tank Tag: Tank Status: Date Tank Installed: Tank Age: Tank Age: Tank Contents:	TA Operating LLC 24601 Center Ridge Rd Westlake, OH 44145 Cuyahoga 9880-1 Permanently Closed 01/01/1954 Not reported Gasoline AST 9880-10 Permanently Closed Not reported Not reported Not reported Kerosene	

Map ID Direction Distance Distance (ft.)Site

EDR ID Number

Database(s) EPA ID Number

U003977910

#### PETRO #399 (Continued)

Date Tank Installed: 10/28/2004 Tank Age: Not reported Tank Contents: Gasoline - Mid-Grade (MUL) Tank Type: AST 9880-16 Tank Tag: Tank Status: Permanently Closed Date Tank Installed: 10/28/2004 Tank Age: Not reported Tank Contents: Diesel Tank Type: AST 9880-17 Tank Tag: Tank Status: Permanently Closed Date Tank Installed: 10/28/2004 Tank Age: Not reported Tank Contents: Diesel Tank Type: AST 9880-18 Tank Tag: Tank Status: Permanently Closed Date Tank Installed: 10/28/2004 Tank Age: Not reported Tank Contents: Gasoline - Mid-Grade (MUL) Tank Type: AST Tank Tag: 9880-19 Tank Status: Permanently Closed Date Tank Installed: 10/28/2004 Tank Age: Not reported Gasoline - Unleaded Regular (RUL) Tank Contents: Tank Type: AST Tank Tag: 9880-2 Permanently Closed Tank Status: Date Tank Installed: 01/01/1979 Not reported Tank Age: Tank Contents: Gasoline Tank Type: AST Tank Tag: 9880-20 Tank Status: Currently In Use Date Tank Installed: 08/31/2005 Tank Age: 10.9387264713344 Tank Contents: LPG Tank Type: LPG-AG Tank Tag: 9880-3 Tank Status: Permanently Closed Date Tank Installed: 01/01/1979 Tank Age: Not reported Tank Contents: Diesel Tank Type: AST Tank Tag: 9880-4 Tank Status: Permanently Closed Date Tank Installed: 01/01/1954

Map ID Direction Distance Distance (ft.)Site

#### EDR ID Number

Database(s) EPA ID Number

U003977910

#### PETRO #399 (Continued)

Tank Age: Tank Contents: Tank Type:

Tank Tag: Tank Status: Date Tank Installed: Tank Age: Tank Contents: Tank Type:

Tank Tag: Tank Status: Date Tank Installed: Tank Age: Tank Contents: Tank Type:

Tank Tag: Tank Status: Date Tank Installed: Tank Age: Tank Contents: Tank Type:

Tank Tag: Tank Status: Date Tank Installed: Tank Age: Tank Contents: Tank Type:

Tank Tag: Tank Status: Date Tank Installed: Tank Age: Tank Contents: Tank Type: Diesel AST 9880-5

Not reported

#### Permanently Closed 01/01/1954 Not reported Diesel AST

9880-6 Permanently Closed Not reported Not reported Diesel AST

9880-7 Permanently Closed Not reported Diesel AST

9880-8 Permanently Closed Not reported Not reported Kerosene AST

9880-9 Permanently Closed Not reported Gasoline AST

Click here for COSTIS:

#### JOHNSONS CORNER 2842 SE FRONTAGE RD JOHNSTOWN, CO 80537

31

OHNSTOWN, CO	80537	
LUST:		

Facility Id:	9880
Status:	Closed
Event ID:	10150
Confirmed Release:	07/17/2006
Log Date:	07/17/2006
-	
Facility Id:	9880
Facility Id: Status:	9880 State Lead
,	
Status:	State Lead
Status: Event ID:	State Lead 2502
Status: Event ID: Confirmed Release:	<b>State Lead</b> 2502 01/06/1997

CO LUST S114528917 CO ERNS N/A

TC4708388.8s Page 147 of 169

Database(s) **EPA ID Number** 

#### JOHNSONS CORNER (Continued)

# S114528917

Click here for COSTIS: CO ERNS: Lat/Long: Date Entered: Time Entered: Date Reported: **Reported Time:** Report Taken By: PRP EMail: NRC Number: PRP Name: PRP Contact: PRP Address: PRP City,St,Zip: PRP County: PRP Phone: Phone Extension: PRP Fax: Mile Post: Event Date: Event Time: Material Type: Material1: Quantity1: Unit1: Water Quantity: Water Unit: Material2: Quantity2: Unit2: Water Quantity2: Water Unit2: Material3: Quantity3: Unit3: Water Quantity3: Water unit3: Source: Source Type: Cause: Medium: Waterway Affected: Deaths: Injuries: Evacuation: **Evacuation Num:** Responders: Fixed Facility: Land Impact: Air Impact: SurfWater Impact: Grd Water Impact: Action:

Not reported 11/20/2013 09:10:48 11/20/2013 08:40:00 ANN NEDROW Not reported Not reported SWIFT TRANSPORTATION COLE ARGRAVES (ABOVE) POB 29243 PHOENIX, AZ 85038 Not reported 602-477-7043 Not reported Not reported Not reported 11/20/2013 1899-12-30 OIL DIESEL 100 GALLONS Not reported Highway MOTOR VEHICLE FAILURE EQUIPMENT LAND Not reported Not reported Not reported Not reported Not reported ENVIRONMENTAL RESTORATION False True False False False

Environmental Restoration is en route for clean up. When CURA and Rich Grossman from Larimer County went out, they discovered that only 2-3 gallons had been spilled. Doug Ikenberry agreed that a written report will not be required.

MAP FINDINGS Map ID Direction EDR ID Number Distance Distance (ft.)Site Database(s) **EPA ID Number** JOHNSONS CORNER (Continued) S114528917 Additional Info: Not reported Damage to the fuel line on the tractor trailer resulted in release of Cause Info: 100 gallons of diesel to the gravel parking lot of Johnson's Corner. No impact to storm drains. Comments: Not reported Notified: HMWMD Walter Avramenko, Rob Beierle, Jerry Henderson, Doug Ikenberry, Kathryn Stewart, David Foster ; Larimer County EH: Jerry Blehm, Rich Grossman, Myrna Hansen, Kim Meyer-Lee Responders: Not reported 32 **RV AMERICA** RCRA-CESQG 1014950772 **4777 MARKETPLACE DR** COR000227041 JOHNSTOWN, CO 80534 RCRA-CESQG: Date form received by agency: 04/04/2012 Facility name: **RV AMERICA** Facility address: 4777 MARKETPLACE DR JOHNSTOWN, CO 80534 EPA ID: COR000227041 MARKETPLACE DR Mailing address: JOHNSTOWN, CO 80534 Contact: MARTY VALENCIA MARKETPLACE DR Contact address: JOHNSTOWN, CO 80534 Contact country: US Contact telephone: 970-278-1900 Contact email: Not reported EPA Region: 08 Conditionally Exempt Small Quantity Generator Classification: Description: Handler: generates 100 kg or less of hazardous waste per calendar month, and accumulates 1000 kg or less of hazardous waste at any time; or generates 1 kg or less of acutely hazardous waste per calendar month, and accumulates at any time: 1 kg or less of acutely hazardous waste; or 100 kg or less of any residue or contaminated soil, waste or other debris resulting from the cleanup of a spill, into or on any land or water, of acutely hazardous waste; or generates 100 kg or less of any residue or contaminated soil, waste or other debris resulting from the cleanup of a spill, into or on any land or water, of acutely hazardous waste during any calendar month, and accumulates at any time: 1 kg or less of acutely hazardous waste; or 100 kg or less of any residue or contaminated soil, waste or other debris resulting from the cleanup of a spill, into or on any land or water, of acutely hazardous waste Owner/Operator Summary: Owner/operator name: **RV AMERICA** Not reported Owner/operator address: Not reported Owner/operator country: US Owner/operator telephone: Not reported Legal status: Private Owner/Operator Type: Operator Owner/Op start date: 04/04/2012 Owner/Op end date: Not reported

Owner/operator name:

HARI SACH

lap ID	L			
irection				EDR ID Numb
vistance vistance (ft.)Site			Database(s)	EPA ID Numb
RV	AMERICA (Continued)			1014950772
	Owner/operator address:	Not reported		
		Not reported		
	Owner/operator country:	US		
	Owner/operator telephone:	Not reported		
	Legal status:	Private		
	Owner/Operator Type:	Owner		
	Owner/Op start date:	04/04/2012		
	Owner/Op end date:	Not reported		
L	landler Activities Summary:			
П		vesto: No		
	U.S. importer of hazardous v			
	Mixed waste (haz. and radio	,		
	Recycler of hazardous waste			
	Transporter of hazardous wa			
	Treater, storer or disposer of			
	Underground injection activit			
	On-site burner exemption:	No		
	Furnace exemption:	No		
	Used oil fuel burner:	No		
	Used oil processor:	No		
	User oil refiner:	No		
	Used oil fuel marketer to bur			
	Used oil Specification marke	ter: No		
	Used oil transfer facility:	No		
	Used oil transporter:	No		
	. Waste code:	D001		
	. Waste name:	IGNITABLE WASTE		
	Violation Status:	No violations found		

## 3818 S COUNTY ROAD 5 LOVELAND, CO 80537

EDR Historical Auto Stations:

Name:	LOVELAND AUTO TRANSPORT
Year:	2012
Address:	3818 S COUNTY ROAD 5

#### 34 COLORADO BOAT CENTER 3850 SE FRONTAGE RD LOVELAND, CO 80537

RCRA NonGen / NLR: Date form received by agency: 03/06/2003 COLORADO BOAT CENTER Facility name: Facility address: 3850 SE FRONTAGE RD LOVELAND, CO 80537 EPA ID: COR000205526 Not reported Contact: Contact address: Not reported Not reported Contact country: US Contact telephone: Not reported Contact email: Not reported EPA Region: 80

EDR Hist Auto 1015459623 N/A

RCRA NonGen / NLR 1006806204 FINDS ECHO

COR000205526

EDR ID Number

Database(s) EPA ID Number

1006806204

COLORADO BOAT CE	ENTER (Continu	led)	10068
Land type:	Fac	cility is not located on Indian land. Additional information is not known.	
Classification:	Nor	n-Generator	
Description:	Har	ndler: Non-Generators do not presently generate hazardous waste	
Handler Activities Su	ımmary:		
U.S. importer of h	azardous waste:	No	
Mixed waste (haz	. and radioactive	): No	
Recycler of hazar	dous waste:	No	
Transporter of ha	zardous waste:	No	
Treater, storer or	disposer of HW:	No	
Underground inje	ction activity:	No	
On-site burner ex	emption:	No	
Furnace exemption	on:	No	
Used oil fuel burn	er:	No	
Used oil processo	or:	No	
User oil refiner:		No	
Used oil fuel mark	keter to burner:	No	
Used oil Specifica	ation marketer:	No	
Used oil transfer f	acility:	No	
Used oil transport	er:	No	
Violation Status:	No	violations found	
Evaluation Action Su	immary:		
Evaluation date:	03/0	06/2003	
Evaluation:	CO	MPLIANCE EVALUATION INSPECTION ON-SITE	
Area of violation:	Not	reported	
Date achieved co	mpliance: Not	reported	
Evaluation lead a	gency: Sta	te	
FINDS:			
Registry ID:	110	0014376273	
Environmental Int		•	
		national information system that supports the Resource	
		nd Recovery Act (RCRA) program through the tracking of	
		vities related to facilities that generate, transport,	
		or dispose of hazardous waste. RCRAInfo allows RCRA	
		track the notification, permit, compliance, and	
	corrective action	n activities required under RCRA.	
50110			
ECHO:		1006806204	
Envid:		1006806204	
Registry ID:		110014376273	
DFR URL:		http://echo.epa.gov/detailed_facility_report?fid=110014376273	

MAP FII	NDIN	IGS
---------	------	-----

Contact email:

EPA Region:

Not reported

08

EDR ID Number

Database(s) EPA ID Number

\_ \_\_\_\_

35	NO RESPECT DRUMS 6503 E. HIGHWAY 60 LOVELAND, CO 80537	SEMS-ARCHIVE	1006932046 CON000802206
	SEMS-ARCHIVE:		
	Site ID:	802206	
	EPA ID:	CON00802206	
	Federal Facility:	Ν	
	NPL:	Not on the NPL	
	Non NPL Status:	Removal Only Site (No Site Assessment Work Needed)	
	Following information wa	as gathered from the prior CERCLIS update completed in 10/2013:	
	Site ID:	0802206	
	Federal Facility:	Not a Federal Facility	
	NPL Status:	Not on the NPL	
	Non NPL Status:	Removal Only Site (No Site Assessment Work Needed)	
	CERCLIS-NFRAP Site Conta		
	Contact Sequence ID:	8439093.00000	
	Person ID:	8000056.00000	
	Contact Sequence ID:	13118708.00000	
	Person ID:	8270347.00000	
	CERCLIS-NFRAP Assessme		
	Action:	ARCHIVE SITE	
	Date Started:		
	Date Completed:	09/09/04	
	Priority Level:	Not reported	
	Action:	REMOVAL	
	Date Started:	07/21/03	
	Date Completed:	10/14/03	
	Priority Level:	Cleaned up	
	Action:	REMOVAL ASSESSMENT	
	Date Started:	07/17/03	
	Date Completed:	07/21/03	
	Priority Level:	Not reported	
		•	
35	EPA CLEANUP	RCRA NonGen / NLR	1007091683
	6503 HWY 60		COR000206862
	LOVELAND, CO 80537		
	RCRA NonGen / NLR:		
	Date form received by age	ency: 09/23/2003	
	Facility name:	EPA CLEANUP	
	Facility address:	6503 HWY 60	
		LOVELAND, CO 80537	
	EPA ID:	COR000206862	
	Mailing address:	18TH ST STE 300	
		DENVER, CO 80202	
	Contact:	HAYS GRISWOLD	
	Contact address:	18TH ST STE 300	
		DENVER, CO 80202	
	Contact country:	US	
	Contact telephone:	(303) 312-6809	

t.)Site		Database(s)	EPA ID Number
EPA CLEANUP (Continued)			1007091683
Classification:	Non-Generator		
Description:	Handler: Non-Generators do not presently generate haza	ardous waste	
Owner/Operator Summary:			
Owner/operator name:	NONE - EPA CLEANUP		
Owner/operator address:	Not reported		
·	Not reported		
Owner/operator country:	Not reported		
Owner/operator telephone:	Not reported		
Legal status:	State		
Owner/Operator Type:	Owner		
Owner/Op start date:	09/23/2003		
Owner/Op end date:	Not reported		
Owner/operator name:	EPA CLEANUP		
Owner/operator address:	Not reported		
	Not reported		
Owner/operator country:	Not reported		
Owner/operator telephone:	Not reported		
Legal status:	State		
Owner/Operator Type:	Operator		
Owner/Op start date:	09/23/2003		
Owner/Op end date:	Not reported		
Handler Activities Summary:			
U.S. importer of hazardous	vaste: No		
Mixed waste (haz. and radio			
Recycler of hazardous waste			
Transporter of hazardous wa			
Treater, storer or disposer of			
Underground injection activit			
On-site burner exemption:	No		
Furnace exemption:	No		
Used oil fuel burner:	No		
Used oil processor:	No		
	N		

U.S. importer of hazardous waste:	No
Mixed waste (haz. and radioactive):	No
Recycler of hazardous waste:	No
Transporter of hazardous waste:	No
Treater, storer or disposer of HW:	No
Underground injection activity:	No
On-site burner exemption:	No
Furnace exemption:	No
Used oil fuel burner:	No
Used oil processor:	No
User oil refiner:	No
Used oil fuel marketer to burner:	No
Used oil Specification marketer:	No
Used oil transfer facility:	No
Used oil transporter:	No

Violation Status:

No violations found

#### 36 SOUTHWEST CONCRETE PUMPING 475 BASHER DR BERTHOUD, CO 80513

,	
AST: Facility ID:	15495
,	10400
Owner:	
Owner Id:	19022
Owner Name:	Southwest Concrete Pumping
Owner Address:	2323 W Oxford
Owner City/State/Zip:	Englewood, CO 80110
Owner County:	Arapahoe
Tank Tag:	15495-1

CO AST A100188697 N/A

ManID		MAP FINDINGS	
Map ID Direction Distance			EDR ID Number
Distance (f	t.)Site	Database(s)	EPA ID Number
	SOUTHWEST CONCRETE PUMP	ING (Continued)	A100188697
	Tank Status:	Temporarily Out Of Use	
	Date Tank Installed:	01/08/2002	
	Tank Age:	14.5853018138001	
	Tank Contents:	Diesel/Gasoline (Multi-Comp)	
	Tank Type:	AST	
	Tank Tag:	15495-2	
	Tank Status:	Currently In Use	
	Date Tank Installed:	01/08/2002	
	Tank Age:	14.5853018138001	
	Tank Contents:	Diesel	
	Tank Type:	AST	
	Click here for COSTIS:		
37	GE OIL AND GAS - PRESSURE ( 321 BASHER DR BERTHOUD, CO 80513	CONTROL RCRA-CESQC	6 1015753207 COR000229435
	RCRA-CESQG:		
	Date form received by agence	y:02/01/2013	
	Facility name:	GE OIL AND GAS - PRESSURE CONTROL	
	Facility address:	321 BASHER DR	
		BERTHOUD, CO 80513	
	EPA ID:	COR000229435	
	Mailing address:	BASHER DR	
		BERTHOUD, CO 80513	
	Contact:	RAYMOND A WHITE	
	Contact address:	BASHER DR	
	Contact country	BERTHOUD, CO 80513	
	Contact country:	US 970-985-8149	
	Contact telephone: Contact email:	RAY.WHITE@GE.COM	
	EPA Region:	08	
	Classification:	Conditionally Exempt Small Quantity Generator	
	Description:	Handler: generates 100 kg or less of hazardous waste per calendar	
	Decemption	month, and accumulates 1000 kg or less of hazardous waste at any tim	e:
		or generates 1 kg or less of acutely hazardous waste per calendar	-,
		month, and accumulates at any time: 1 kg or less of acutely hazardous	
		waste; or 100 kg or less of any residue or contaminated soil, waste or	
		other debris resulting from the cleanup of a spill, into or on any	
		land or water, of acutely hazardous waste; or generates 100 kg or less	
		of any residue or contaminated soil, waste or other debris resulting	
		from the cleanup of a spill, into or on any land or water, of acutely	
		hazardous waste during any calendar month, and accumulates at any	
		time: 1 kg or less of acutely hazardous waste; or 100 kg or less of	
		any residue or contaminated soil, waste or other debris resulting from	
		the cleanup of a spill, into or on any land or water, of acutely hazardous waste	
	Owner/Operator Summary:		
	Owner/operator summary.	GE OIL AND GAS - PRESSURE CONTROL	
	Owner/operator address:	BASHER DR	
		BERTHOUD, CO 80513	
	Owner/operator country:	US	
	Owner/operator telephone:	Not reported	
	Legal status:	Private	

EDR ID Number

Database(s) EPA ID Number

1015753207

#### GE OIL AND GAS - PRESSURE CONTROL (Continued)

	· · · ·
Owner/Operator Type:	Operator
Owner/Op start date:	02/01/2013
Owner/Op end date:	Not reported
Owner/operator name:	TTK LLC
Owner/operator address:	SEDGWICK DR
	FORT COLLINS, CO 80525
Owner/operator country:	US
Owner/operator telephone:	Not reported
Legal status:	Private
Owner/Operator Type:	Owner

02/01/2013

Not reported

WASTE

#### Handler Activities Summary:

Owner/Op start date:

Owner/Op end date:

aste: No
ctive): No
No
te: No
IW: No
No
No
No
No
No
No
er: No
er: No
No
No
D001
IGNITABLE

. Waste code:	D007
. Waste name:	CHROMIUM

. Waste code:	D035
. Waste name:	METHYL ETHYL KETONE

#### . Waste code:

. Waste name:

F003 THE FOLLOWING SPENT NONHALOGENATED SOLVENTS: XYLENE, ACETONE, ETHYL ACETATE, ETHYL BENZENE, ETHYL ETHER, METHYL ISOBUTYL KETONE, N-BUTYL ALCOHOL, CYCLOHEXANONE, AND METHANOL; ALL SPENT SOLVENT MIXTURES/BLENDS CONTAINING, BEFORE USE, ONLY THE ABOVE SPENT NONHALOGENATED SOLVENTS; AND ALL SPENT SOLVENT MIXTURES/BLENDS CONTAINING, BEFORE USE, ONE OR MORE OF THE ABOVE NONHALOGENATED SOLVENTS, AND A TOTAL OF TEN PERCENT OR MORE (BY VOLUME) OF ONE OR MORE OF THOSE SOLVENTS LISTED IN F001, F002, F004, AND F005; AND STILL BOTTOMS FROM THE RECOVERY OF THESE SPENT SOLVENTS AND SPENT SOLVENT MIXTURES.

. Waste code: F005

. Waste name:

THE FOLLOWING SPENT NONHALOGENATED SOLVENTS: TOLUENE, METHYL ETHYL KETONE, CARBON DISULFIDE, ISOBUTANOL, PYRIDINE, BENZENE, 2-ETHOXYETHANOL, AND 2-NITROPROPANE; ALL SPENT SOLVENT MIXTURES/BLENDS CONTAINING, BEFORE USE, A TOTAL OF TEN PERCENT OR MORE (BY VOLUME) OF

		1		
p ID		MAP FINDINGS		
ection tance				EDR ID Number
tance (ft	t.)Site		Database(s)	EPA ID Number
	GE OIL AND GAS - PRESSURE	CONTROL (Continued)		1015753207
		ONE OR MORE OF THE ABOVE NONHALOGENA LISTED IN F001, F002, OR F004; AND STILL BOT THESE SPENT SOLVENTS AND SPENT SOLVEN	TOMS FROM THE RE	
	Violation Status:	No violations found		
	JOHNSTOWN FARMS PIT		CO MINES	S112329765
	WELD (County), CO			N/A
	MINES:			
	Facility Id:	M1984092		
	Mine Type:	Surface		
	Status Description:	Terminated		
	Date Status: Permittee:	08/25/1987		
	Permit Type:	Loveland Excavating Company 111		
	Date Permit Issued:	11/09/1984		
	Permit Acreage:	3.2000000499999999		
	Commodity 2:	Not reported		
	Annual Fee:	0		
	Required Surety:	22500		
	Required I:	12		
	Actual Surety:	0		
	Township:	4		
	North or South:	Ν		
	Range:	68		
	Range Direction:	W		
	Prime Meridian:	06		
	Section:	3		
	Quarter:	SE		
	Quarter Quarter:	Not reported		
	Quarter1: UTM X:	Not reported 501352.2000000001		
	UTM Y:	4465139		
	PS X UTM:	501352.2000000001		
	PS Y UTM:	4465139		
	Latitutde:	40.33869		
	Longitude:	-104.9840800000001		
	Post Mining:	Cropland		
	Pre Mining:	Cropland		
	Max Allowed Disturbed Acre			
	Affected Acres:	0		
	Date Last Inspection:	Not reported		
	Mineral Owner:	Private		
	Surface Owner:	Private		
	Permit Specialist Assigned:	DLH		

EDR ID Number

Database(s) **EPA ID Number** 

#### 38 JOHNSTOWN FARMS PIT CO MINES S112329766 N/A WELD (County), CO

MINES: Facility Id: Mine Type: Status Description: Date Status: Permittee: Permit Type: Date Permit Issued: Permit Acreage:	M1984092R Surface Terminated 08/25/1987 Loveland Excavating Company 112c 11/09/1984 27
Commodity 2: Annual Fee:	Not reported 350
Required Surety:	22500
Required Strety.	48
Actual Surety:	0
Township:	4
North or South:	ч N
Range:	68
Range Direction:	W
Prime Meridian:	06
Section:	3
Quarter:	SE
Quarter Quarter:	Not reported
Quarter1:	Not reported
UTM X:	501352.2000000001
UTM Y:	4465139
PS X UTM:	501352.2000000001
PS Y UTM:	4465139
Latitutde:	40.33869
Longitude:	-104.9840800000001
Post Mining:	General Agriculture
Pre Mining:	General Agriculture
Max Allowed Disturbed Acres	: 0
Affected Acres:	0
Date Last Inspection:	Not reported
Mineral Owner:	blank - future update
Surface Owner:	blank - future update
Permit Specialist Assigned:	DLH

#### DESCO ACQUISITION LLC DBA BLACKEAGLE ENERGY SERVICES 230 COMMERCE DR BERTHOUD, CO 80513

CORRACTS:

39

EPA ID:	COR000210021
EPA Region:	08
Area Name:	WASTE PAINT PIT
Actual Date:	20050302
Action:	CA400 - Date For Remedy Selection (CM Imposed)
NAICS Code(s):	23712
	Oil and Gas Pipeline and Related Structures Construction
Original schedule date:	Not reported
Schedule end date:	Not reported

COR000210021

EPA ID:

TC4708388.8s Page 157 of 169

CORRACTS 1007879307

RCRA-CESQG COR000210021

EDR ID Number

EPA Region:	08	
Area Name:	WASTE PAINT PIT	
Actual Date:	20050302	
Action:	CA300 - CMS Workplan Approved	
NAICS Code(s):	23712	
	Oil and Gas Pipeline and Related Structures Construction	
Original schedule date:		
Schedule end date:	Not reported	
EPA ID:	COR000210021	
EPA Region:	08	
Area Name:	WASTE PAINT PIT	
Actual Date:	20050302	
Action:	CA050 - RFA Completed	
NAICS Code(s):	23712	
	Oil and Gas Pipeline and Related Structures Construction	
Original schedule date:	Not reported	
Schedule end date:	Not reported	
EPA ID:	COR000210021	
EPA Region:	08	
Area Name:	BEAD BLAST AREA	
Actual Date:	20050302	
Action:	CA100 - RFI Imposition	
NAICS Code(s):	23712	
	Oil and Gas Pipeline and Related Structures Construction	
Original schedule date:	•	
Schedule end date:	Not reported	
EPA ID:	COR000210021	
EPA Region:	08	
Area Name:	TARP ROOM	
Actual Date:	20050302	
Action:	CA100 - RFI Imposition	
NAICS Code(s):	23712	
	Oil and Gas Pipeline and Related Structures Construction	
Original schedule date:	Not reported	
Schedule end date:	Not reported	
EPA ID:	COR000210021	
EPA Region:	08	
Area Name:	WASTE PAINT PIT	
Actual Date:	20050302	
Action:	CA100 - RFI Imposition	
NAICS Code(s):	23712	
	Oil and Gas Pipeline and Related Structures Construction	
Original schedule date:	•	
Schedule end date:	Not reported	
EPA ID:	COR000210021	
EPA Region:	08	
Area Name:	BEAD BLAST AREA	
Actual Date:	20050302	
Action:	CA150 - RFI Workplan Approved	
NAICS Code(s):	23712	
	Oil and Gas Pipeline and Related Structures Construction	

EDR ID Number

Schedule end date:	Not reported	
EPA ID:	COR000210021	
EPA Region:	08	
Area Name:	TARP ROOM	
Actual Date:	20050302	
Action:	CA150 - RFI Workplan Approved	
NAICS Code(s):	23712	
	Oil and Gas Pipeline and Related Structures Construction	
Original schedule date:		
Schedule end date:	Not reported	
EPA ID:	COR000210021	
EPA Region:	08	
Area Name:	WASTE PAINT PIT	
Actual Date:	20050302	
Action:	CA150 - RFI Workplan Approved	
NAICS Code(s):	23712	
	Oil and Gas Pipeline and Related Structures Construction	
Original schedule date:		
Schedule end date:	Not reported	
EPA ID:	COR000210021	
EPA Region:	08	
Area Name:	WASTE PAINT PIT	
Actual Date:	20050302	
Action:	CA180 - RFI Supplemental Implementation Begun	
NAICS Code(s):	23712	
NAICS COUP(S).		
	Oil and Gas Pipeline and Related Structures Construction	
Original schedule date: Schedule end date:		
Schedule end date:	Not reported	
EPA ID:	COR000210021	
EPA Region:	08	
Area Name:	WASTE PAINT PIT	
Actual Date:	20050302	
Action:	CA500 - CMI Workplan Approved	
NAICS Code(s):	23712	
	Oil and Gas Pipeline and Related Structures Construction	
Original schedule date:	Not reported	
Schedule end date:	Not reported	
EPA ID:	COR000210021	
EPA Region:	08	
Area Name:	WASTE PAINT PIT	
Actual Date:	20050302	
Action:	CA450 - Corrective Measures Design Approved	
NAICS Code(s):	23712	
. /	Oil and Gas Pipeline and Related Structures Construction	
Original schedule date:		
Schedule end date:	Not reported	
EPA ID:	COR000210021	
EPA Region:	08	
Area Name:	WASTE PAINT PIT	
Actual Date:	20050302	

EDR ID Number

	DBA BLACKEAGLE ENERGY SERVICES (Continued)	1007879307
NAICS Code(s):	23712 Oil and Gas Pipeline and Related Structures Construction	
Original schedule date:	Not reported	
Schedule end date:	Not reported	
EPA ID:	COR000210021	
EPA Region:	08	
Area Name:	BEAD BLAST AREA	
Actual Date:	20050302	
Action:	CA050 - RFA Completed	
NAICS Code(s):	23712	
	Oil and Gas Pipeline and Related Structures Construction	
Original schedule date:		
Schedule end date:	Not reported	
EPA ID:	COR000210021	
EPA Region:	08	
Area Name:	TARP ROOM	
Actual Date:	20050302	
Action:	CA050 - RFA Completed	
NAICS Code(s):	23712	
	Oil and Gas Pipeline and Related Structures Construction	
Original schedule date:	•	
Schedule end date:	Not reported	
EPA ID:	COR000210021	
EPA Region:	08	
Area Name:	WASTE PAINT PIT	
Actual Date:	20050302	
Action:	CA250 - CMS Imposition	
NAICS Code(s):	23712	
	Oil and Gas Pipeline and Related Structures Construction	
Original schedule date:		
Schedule end date:	Not reported	
EPA ID:	COR000210021	
EPA Region:	08	
Area Name:	WASTE PAINT PIT	
Actual Date:	20050302	
Action:	CA350 - CMS Approved	
NAICS Code(s):	23712	
	Oil and Gas Pipeline and Related Structures Construction	
Original schedule date:	•	
Schedule end date:	Not reported	
EPA ID:	COR000210021	
EPA Region:	08	
Area Name:	TARP ROOM	
Actual Date:	20050503	
Action:	CA200 - RFI Approved	
NAICS Code(s):	23712	
	Oil and Gas Pipeline and Related Structures Construction	
Original schedule date:	•	
Schedule end date:	Not reported	
EPA ID:	COR000210021	

EDR ID Number

CO ACQUISITION LLC	DBA BLACKEAGLE ENERGY SERVICES (Continued)	1007879
Area Name:	BEAD BLAST AREA	
Actual Date:	20050503	
Action:	CA200 - RFI Approved	
NAICS Code(s):	23712	
	Oil and Gas Pipeline and Related Structures Construction	
Original schedule date:		
Schedule end date:	Not reported	
EPA ID:	COR000210021	
EPA Region:	08	
Area Name:	TARP ROOM	
Actual Date:	20050503	
Action:	CA999NF - Corrective Action Process Terminated, No Further Action	
NAICS Code(s):	23712	
	Oil and Gas Pipeline and Related Structures Construction	
Original schedule date:		
Schedule end date:	Not reported	
EPA ID:	COR000210021	
EPA Region:	08	
Area Name:	WASTE PAINT PIT	
Actual Date:	20050503	
Action:	CA999RM - Corrective Action Process Terminated, Remedial Activities	
	Completed	
NAICS Code(s):	23712	
	Oil and Gas Pipeline and Related Structures Construction	
Original schedule date:		
Schedule end date:	Not reported	
EPA ID:	COR000210021	
EPA Region:	08	
Area Name:	BEAD BLAST AREA	
Actual Date:	20050503	
Action:	CA999NF - Corrective Action Process Terminated, No Further Action	
NAICS Code(s):	23712	
	Oil and Gas Pipeline and Related Structures Construction	
Original schedule date:	•	
Schedule end date:	Not reported	
EPA ID:	COR000210021	
EPA Region:	08	
Area Name:	BEAD BLAST AREA	
Actual Date:	20050310	
Action:	CA180 - RFI Supplemental Implementation Begun	
NAICS Code(s):	23712	
	Oil and Gas Pipeline and Related Structures Construction	
Original schedule date:	•	
Schedule end date:	Not reported	
EPA ID:	COR000210021	
EPA Region:	08	
Area Name:	TARP ROOM	
Actual Date:	20050310	
Action:	CA180 - RFI Supplemental Implementation Begun	
NAICS Code(s):	23712 Oil and Gas Pipeline and Related Structures Construction	

Мар Direc Dista Dista

		EDR ID Num
t.)Site	Database	(s) EPA ID Num
DESCO ACQUISITION LLC	DBA BLACKEAGLE ENERGY SERVICES (Continued)	1007879307
Schedule end date:	Not reported	
RCRA-CESQG:		
Date form received by a	agency: 02/11/2015	
Facility name:	DESCO ACQUISITION LLC DBA BLACKEAGLE ENERGY SERVICE	S
Facility address:	230 COMMERCE DR	
	BERTHOUD, CO 80513	
EPA ID:	COR000210021	
Mailing address:	COMMERCE DR	
Maining address.	BERTHOUD, CO 80513	
Contact:	LARRY GOCHANOUR	
Contact address:	COMMERCE DR	
Contact address.	BERTHOUD, CO 80513	
Contact country:	US	
Contact telephone:	970-532-0600	
Telephone ext.:	110	
Contact email:	Not reported	
EPA Region:	08	
Land type:	Private	
Classification:	Conditionally Exempt Small Quantity Generator	
Description:	Handler: generates 100 kg or less of hazardous waste per calendar	
Description.		mo:
	month, and accumulates 1000 kg or less of hazardous waste at any ti	me,
	or generates 1 kg or less of acutely hazardous waste per calendar	-
	month, and accumulates at any time: 1 kg or less of acutely hazardou	
	waste; or 100 kg or less of any residue or contaminated soil, waste or	
	other debris resulting from the cleanup of a spill, into or on any	
	land or water, of acutely hazardous waste; or generates 100 kg or les	S
	of any residue or contaminated soil, waste or other debris resulting	
	from the cleanup of a spill, into or on any land or water, of acutely	
	hazardous waste during any calendar month, and accumulates at any	
	time: 1 kg or less of acutely hazardous waste; or 100 kg or less of	
	any residue or contaminated soil, waste or other debris resulting from	
	the cleanup of a spill, into or on any land or water, of acutely	
	hazardous waste	
Owner/Operator Summary	r.	
Owner/operator name:	MAYO PROPERTIES	
Owner/operator addres	s: COUNTY ROAD 1	
	BERTHOUD, CO 80513	
Owner/operator country		
Owner/operator telepho		
Legal status:	Private	
Owner/Operator Type:	Owner	
Owner/Op start date:	03/12/2008	
Owner/Op end date:	Not reported	
Owner/operator name:	DESCO ACQUISITION LLC DBA BLACKEAGLE ENE	
Owner/operator addres		
	BERTHOUD, 80513	
Owner/operator country		
Owner/operator telepho	one: 970-532-0600	
	Private	
Legal status:		
Legal status: Owner/Operator Type:	Operator	

		MAP FINDINGS		
Map ID Direction	4			EDR ID Number
Distance Distance (ft.)Site			Database(s)	EPA ID Number
DESCO ACQUISITION LLC	DBA BLAC	KEAGLE ENERGY SERVICES (Continued)		1007879307
Handler Activities Summary	/:			
U.S. importer of hazardo		No		
Mixed waste (haz. and r	adioactive):	No		
Recycler of hazardous w		Yes		
Transporter of hazardou		No		
Treater, storer or dispos		No		
Underground injection a		No		
On-site burner exemptio Furnace exemption:	n.	No No		
Used oil fuel burner:		Yes		
Used oil processor:		No		
User oil refiner:		No		
Used oil fuel marketer to	burner:	No		
Used oil Specification m		No		
Used oil transfer facility:		No		
Used oil transporter:		No		
. Waste code:	D001	l		
. Waste name:	IGNI	TABLE WASTE		
Wests and a	DOOR	-		
. Waste code: . Waste name:	D005 BAR			
	DAN			
. Waste code:	D006			
. Waste name:	CAD	MIUM		
. Waste code:	D018	3		
. Waste name:	BEN	ZENE		
. Waste code:	D035	5		
. Waste name:	MET	HYL ETHYL KETONE		
. Waste code:	D039	9		
. Waste name:		RACHLOROETHYLENE		
. Waste code:	D040	J		
. Waste name:		CHLORETHYLENE		
Historical Generators:				
Date form received by a	nencv:05/1	7/2011		
Site name:		CKEAGLE ENERGY SERVICES		
Classification:		litionally Exempt Small Quantity Generator		
. Waste code:	D001			
. Waste code.		TABLE WASTE		
. Waste hame.				
. Waste code:	D005	5		
. Waste name:	BAR	IUM		
. Waste code:	D006	3		
. Waste code.		MUM		
	0.10	-		
. Waste code:	D018	3		
. Waste name:	BEN	ZENE		
		_		
. Waste code:	D035			

EDR ID Number

Database(s) EPA ID Number

		Database(s)	
			1007879307
. Waste name:	METHYL ETHYL KETONE		
. Waste code:	D039		
. Waste name:	TETRACHLOROETHYLENE		
. Waste code:	D040		
. Waste name:	TRICHLORETHYLENE		
Date form received by a	agency: 07/08/2009		
Site name:	HETTINGER MAYO LLC		
Classification:	Conditionally Exempt Small Quantity Generator		
. Waste code:	D001		
. Waste name:	IGNITABLE WASTE		
. Waste code:	D005		
. Waste name:	BARIUM		
. Waste code:	D006		
. Waste name:	CADMIUM		
Wests adds:	D018		
. Waste code: . Waste name:	D018 BENZENE		
. Waste code:	D035		
. Waste name:	METHYL ETHYL KETONE		
. Waste code:	D039		
. Waste name:	TETRACHLOROETHYLENE		
. Waste code:	D040		
. Waste name:	TRICHLORETHYLENE		
Date form received by a	agency: 08/05/2008		
Site name:	HETTINGER MAYO LLC		
Classification:	Conditionally Exempt Small Quantity Generator		
. Waste code:	D001		
. Waste name:	IGNITABLE WASTE		
. Waste code:	D018		
. Waste name:	BENZENE		
. Waste code:	D035		
. Waste name:	METHYL ETHYL KETONE		
Date form received by a	agency: 03/12/2008		
Site name:	HETTINGER MAYO LLC		
Classification:	Conditionally Exempt Small Quantity Generator		
. Waste code:	D001		
. Waste name:	IGNITABLE WASTE		
Date form received by a	agency: 11/06/2006		
Site name:	MAYO INDUSTRIES		
Classification:	Conditionally Exempt Small Quantity Generator		

EDR ID Number

Database(s) EPA ID Number

. Waste code: . Waste name:	D001 IGNITABLE WASTE	
Date form received by a	gency: 12/01/2004	
Site name:	MAYO INDUSTRIES	
Classification:	Not a generator, verified	
rrective Action Summar	<i>y</i> :	
Event date:	03/02/2005	
Event:	RFA Completed	
Event date:	03/02/2005	
Event:	RFI Imposition	
Event date:	03/02/2005	
Event:	CMI Workplan Approved	
Event date:	03/02/2005	
Event:	Corrective Measures Design Approved	
Event date:	03/02/2005	
Event:	Date For Remedy Selection (CM Imposed)	
Event date:	03/02/2005	
Event:	RFI Workplan Approved	
Event date:	03/02/2005	
Event:	RFI Supplemental Implementation Begun	
Event date:	03/02/2005	
Event:	RFI Approved	
Event date:	03/02/2005	
Event:	CMS Imposition	
Event date:	03/02/2005	
Event:	CMS Workplan Approved	
Event date:	03/02/2005	
Event:	CMS Approved	
Event date:	03/10/2005	
Event:	RFI Supplemental Implementation Begun	
Event date:	05/03/2005	
Event:	RFI Approved	
Event date:	05/03/2005	
Event:	Corrective Action Process Terminated, No Further Action	
Event date:	05/03/2005	
Event:	Corrective Action Process Terminated, Remedial Activities Completed	
cility Has Received Notion	cas of Violations	
Regulation violated:	SR - 262.11	
Area of violation:	Generators - General	

EDR ID Number

Database(s) EPA ID Number

Date violation determined:	12/01/2004	
Date achieved compliance:	12/15/2004	
Violation lead agency:	State	
Enforcement action:	FINAL 3008(A) COMPLIANCE ORDER	
Enforcement action date:	08/29/2005	
Enf. disposition status:	Not reported	
Enf. disp. status date:	Not reported	
Enforcement lead agency:	State	
Proposed penalty amount:	Not reported	
Final penalty amount: Paid penalty amount:	9000 Not reported	
Faiu penaity amount.	Not reported	
Regulation violated:	Not reported	
Area of violation:	Listing - General	
Date violation determined:	12/01/2004	
Date achieved compliance:	12/15/2004	
Violation lead agency:	State	
Enforcement action:	FINAL 3008(A) COMPLIANCE ORDER	
Enforcement action date:	08/29/2005	
Enf. disposition status:	Not reported	
Enf. disp. status date:	Not reported	
Enforcement lead agency:	State	
Proposed penalty amount: Final penalty amount:	Not reported 9000	
Paid penalty amount:	Not reported	
Regulation violated:	Not reported	
Area of violation:	State Statute or Regulation	
Date violation determined:	12/01/2004	
Date achieved compliance:	12/15/2004	
Violation lead agency:	State	
Enforcement action:	FINAL 3008(A) COMPLIANCE ORDER	
Enforcement action date:	08/29/2005	
Enf. disposition status:	Not reported	
Enf. disp. status date:	Not reported	
Enforcement lead agency:	State	
Proposed penalty amount:	Not reported	
Final penalty amount:	9000	
Paid penalty amount:	Not reported	
Regulation violated:	SR - 262.11	
Area of violation:	Generators - General	
Date violation determined:	12/01/2004	
Date achieved compliance:	12/15/2004	
Violation lead agency:	State	
Enforcement action:	V3 Conversion Compliance Advisory	
Enforcement action date:	12/01/2004	
Enf. disposition status:	Not reported	
Enf. disp. status date:	Not reported	
Enforcement lead agency:	State	
Proposed penalty amount:	Not reported	
Final penalty amount:	Not reported	
Paid penalty amount:	Not reported	
Regulation violated:	Not reported	
Area of violation:	Listing - General	
Date violation determined:	12/01/2004	

EDR ID Number

Database(s) EPA ID Number

bite		Database(s)	EPA ID NUMBE
			4007070007
	BLACKEAGLE ENERGY SERVICES (Continued)		1007879307
Date achieved compliance:	12/15/2004 State		
Violation lead agency: Enforcement action:	V3 Conversion Compliance Advisory		
Enforcement action date:	12/01/2004		
Enf. disposition status:	Not reported		
Enf. disp. status date:	Not reported		
Enforcement lead agency:	State		
Proposed penalty amount:			
Final penalty amount:	Not reported		
Paid penalty amount:	Not reported		
Regulation violated:	Not reported		
Area of violation:	State Statute or Regulation		
Date violation determined:	12/01/2004		
Date achieved compliance:	12/15/2004		
Violation lead agency:	State		
Enforcement action:	V3 Conversion Compliance Advisory		
Enforcement action date:	12/01/2004		
Enf. disposition status:	Not reported		
Enf. disp. status date:	Not reported		
Enforcement lead agency:	State		
Proposed penalty amount:	•		
Final penalty amount:	Not reported		
Paid penalty amount:	Not reported		
Evaluation Action Summary:			
Evaluation date:	05/03/2006		
Evaluation:	FOCUSED COMPLIANCE INSPECTION		
Area of violation:	Not reported		
Date achieved compliance:	Not reported		
Evaluation lead agency:	State		
Evaluation date:	02/21/2006		
Evaluation:	NON-FINANCIAL RECORD REVIEW		
Area of violation:	Not reported		
Date achieved compliance:	Not reported		
Evaluation lead agency:	State		
Evaluation date:	05/03/2005		
Evaluation:	FOCUSED COMPLIANCE INSPECTION		
Area of violation:	Not reported		
Date achieved compliance: Evaluation lead agency:	Not reported State		
Evaluation date:	03/02/2005		
Evaluation:	FOCUSED COMPLIANCE INSPECTION		
Area of violation:	Not reported		
Date achieved compliance:	Not reported		
Evaluation lead agency:	State		
Evaluation date:	12/02/2004		
Evaluation:	COMPLIANCE EVALUATION INSPECTION ON-SITE		
Area of violation:	Not reported		
Date achieved compliance:	Not reported		
Evaluation lead agency:	State		
Evaluation date:	12/01/2004		

Map ID		MAP FINDINGS		
Direction				EDR ID Number
Distance Distance (fl	t.)Site		Database(s)	EPA ID Number
	DESCO ACQUISITION LLC DB	A BLACKEAGLE ENERGY SERVICES (Continued)		1007879307
	Evaluation:	COMPLIANCE EVALUATION INSPECTION ON-SITE		
	Area of violation:	Listing - General		
	Date achieved compliance:	•		
	Evaluation lead agency:	State		
	Evaluation date:	12/01/2004		
	Evaluation:	COMPLIANCE EVALUATION INSPECTION ON-SITE		
	Area of violation:	Generators - General		
	Date achieved compliance: Evaluation lead agency:	12/15/2004 State		
	Evaluation date:	12/01/2004		
	Evaluation:	COMPLIANCE EVALUATION INSPECTION ON-SITE		
	Area of violation:	State Statute or Regulation		
	Date achieved compliance: Evaluation lead agency:	12/15/2004 State		
		Sidle		
40	LOAF'N JUG #12		CO LUST	U003988982
	67 GATEWAY DR BERTHOUD, CO 80513		CO UST	N/A
	LUST:			
	Facility Id:	17296		
	Status:	Closed		
	Event ID:	11680		
	Confirmed Release:	07/08/2012		
	Log Date:	07/09/2012		
	Click here for COSTIS:			
	CO UST:			
	Facility ID:	17296		
	Owner:			
	Owner Id:	5817		
	Owner Name:	Mini Mart Inc		
	Owner Address:	442 Keeler Pkwy		
	Owner City/State/Zip:	Pueblo, CO 81001		
	Owner County:	Pueblo		
	Tank Tag:	17296-1		
	Tank Status:	Currently In Use		
	Date Tank Installed:	12/13/2004		
	Tank Age:	11.653794964485		
	Tank Chemical: Tank Type:	Gasoline - Unleaded Regular (RUL) UST		
	Toole Tool	47006.0		
	Tank Tag: Tank Status:	17296-2 Currently In Lise		
	Date Tank Installed:	Currently In Use 12/13/2004		
	Tank Age:	11.653794964485		
	Tank Chemical:	Diesel/Gasoline (Multi-Comp)		
	Tank Type:	UST		

Click here for COSTIS:

Map ID		MAP FINDINGS		
Direction				EDR ID Number
Distance Distance (	ft.)Site		Database(s)	EPA ID Number
40	208 GATEWAY DR JOHNSTOWN, CO 80534		EDR Hist Auto	1015315960 N/A
	EDR Historical Auto Station	IS:		

TONYS AUTOMOTIVE & PERFORMANCE

2012

208 GATEWAY DR

Name:

Year:

Address:

TC4708388.8s Page 169 of 169

City	EDR ID	Site Name	Site Address	Zip Database(s)
BERTHOUD	S112207301	I-25 & LITTLE THOMPSON RIVER	I-25 & SH 45	80513 CO NPDES
BERTHOUD	S118355140	GARY CURTIS	1300 S LARIMER CR 21	80513 CO LUST
BERTHOUD	A100166320	LARIMER CO QUARRY	3 MI W OF HWY 287 ON CR 4	80513 CO AST
BRACEWEILL	1006806224	CONOCO PHILLIPS INJECTION STATION	13180 HWY 392	80550 CORRACTS, RCRA NonGen / NLR
FORT COLLINS	S111277701	STATE HIGHWAY 392 & I-25 INTERCHANGE	ST HWY 392 & I-25	80528 CO NPDES
		IMPROVEMENTS		
FORT COLLINS	1001815780	COLORADO DEPT OF TRANSPORTATION	JUNCTION SH68 AND I-25	80528 RCRA NonGen / NLR
JOHNSTOWN	U003197329	U S WEST JOHNSTOWN-MILLIKEN CDO	HWY 257	80534 CO UST
JOHNSTOWN	1000182975	WELD COUNTY JOHNSTOWN SHOP	E 2ND ST	80534 RCRA NonGen / NLR
JOHNSTOWN	A100409403	DUNRITE EXCAVATING	450 BASHER DR	80534 CO AST
NWOTSNHOL	A100409287	GRAND RENTAL STATION	142 GATEWAY CIR	80534 CO AST
NMOTSNHOL	A100395246	O'BRIEN CONCRETE PUMPING	100 GATEWAY CIR	80534 CO AST
JOHNSTOWN	U003197584	WELD COUNTY FACILITY AT JOHNSTOWN	STATE HWY 60	80534 CO UST
LARIMER COUNTY	M300003858	LOVELAND READY MIX CONCRETE, INC.	LARIMER PIT	US MINES
LARIMER COUNTY	M300006465	COLORADO LIEN CO.	OWL CANYON COMPLEX	US MINES
LARIMER COUNTY	M300006466	COLORADO LIEN CO.	OWL CANYON COMPLEX	US MINES
LOVELAND	A100289314	COUNTRY MOUSE CAMPGROUND	RT 3	80537 CO AST
LOVELAND	S102053270	LAKE LOVELAND INVESTMENTS LTD	766 - 790 W EISENHOWER BLVD	80538 CO LUST, CO LUST TRUST
LOVELAND	A100289258	AGLAND INC SERVICE STATION	HWY 87 & N GARFIELD	80537 CO AST
LOVELAND	S118354347	ARM PETROLEUM CO	1100 BROADMOOR	80537 CO LUST
LOVELAND	1004680393	VACANT PROPERTY	SE CORNER OF 8TH & HWY 287	80537 RCRA NonGen / NLR
LOVELAND	S118355198	CDOT RIGHT OF WAY	430 EISENHOWER BLVD	80537 CO LUST
LOVELAND	A100289202	AMERIGAS	I-25 FRONTAGE RD	80537 CO AST
LOVELAND	A100020330	JAMES R HATCH TRUCKING	640 NE FRONTAGE RD	80537 CO AST
LOVELAND	S106022635	HOME STATE BANK	GLADE RD & HWY 34	80537 CO LUST TRUST
LOVELAND	1003877818	UHLMAN DUMP	7143 E. HIGHWAY 402	80537 SEMS-ARCHIVE
LOVELAND	A100348342	ST LOUIS READY MIX	1209 S LARIMER CR 13 C	80537 CO AST
LOVELAND	U003123526	LOVELAND READY MIX CONCRETE INC	644 N LARIMER CR 19E	80537 CO LUST, CO LUST TRUST, CO UST
LOVELAND	S111786706	I-25 CONCRETE BOX CULVERT CLEANOUT	I-25, MILE MARKER 254.826	80537 CO NPDES
LOVELAND	1007091719	EARTHENTERRISES INC DBA WASTE-NOT RECYC	1065 POPLAR ST	80537 RCRA NonGen / NLR
MEAD	1018148686	COUNTY ROAD 5 HYDROGEN SULFIDE	OIL WELL PAD ADJACENT TO CR 5	80513 SEMS
WINDSOR	U004147566	EUGENE HETTINGER PROPERTY	RT 1 BOX 119	80550 CO UST
WINDSOR	S118354585	WELD COUNTY MISSILE PARK	10531 HWY 257	80550 CO LUST
WINDSOR	S118354584	FE WARREN SITE 12	10531 HWY 257	80550 CO LUST
WINDSOR	U003119278	CACTUS HILL RANCH CO	38990 HWY 257	80550 CO UST
WINDSOR	1012176466	VESTAS BLADES AMERICA INC	11140 EASTMAN PARK DR	80550 RCRA-LQG, CO AST
WINDSOR	1001814613	WARREN F.E. AFB ATLAS E MISSILE SITE # 12	THREE MILES SOUTHEAST OF WINDSOR	80550 SEMS, ECHO
WINDSOR	A100289380	SCHRADER COUNTRY STORE	251 WESTGATE	80550 CO AST

**ORPHAN SUMMARY** 

Count: 37 records

To maintain currency of the following federal and state databases, EDR contacts the appropriate governmental agency on a monthly or quarterly basis, as required.

**Number of Days to Update:** Provides confirmation that EDR is reporting records that have been updated within 90 days from the date the government agency made the information available to the public.

### FEDERAL RECORDS

NPL: National Priority List

National Priorities List (Superfund). The NPL is a subset of CERCLIS and identifies over 1,200 sites for priority cleanup under the Superfund Program. NPL sites may encompass relatively large areas. As such, EDR provides polygon coverage for over 1,000 NPL site boundaries produced by EPA's Environmental Photographic Interpretation Center (EPIC) and regional EPA offices.

Date of Government Version: 03/07/2016 Date Data Arrived at EDR: 04/05/2016 Date Made Active in Reports: 04/15/2016 Number of Days to Update: 10 Source: EPA Telephone: N/A Last EDR Contact: 07/07/2016 Next Scheduled EDR Contact: 10/17/2016 Data Release Frequency: Quarterly

NPL Site Boundaries

Sources:

EPA's Environmental Photographic Interpretation Center (EPIC) Telephone: 202-564-7333

EPA Region 1 Telephone 617-918-1143

EPA Region 3 Telephone 215-814-5418

EPA Region 4 Telephone 404-562-8033

EPA Region 5 Telephone 312-886-6686

EPA Region 10 Telephone 206-553-8665 EPA Region 6 Telephone: 214-655-6659

EPA Region 7 Telephone: 913-551-7247

EPA Region 8 Telephone: 303-312-6774

EPA Region 9 Telephone: 415-947-4246

Proposed NPL: Proposed National Priority List Sites

A site that has been proposed for listing on the National Priorities List through the issuance of a proposed rule in the Federal Register. EPA then accepts public comments on the site, responds to the comments, and places on the NPL those sites that continue to meet the requirements for listing.

Date of Government Version: 03/07/2016 Date Data Arrived at EDR: 04/05/2016 Date Made Active in Reports: 04/15/2016 Number of Days to Update: 10 Source: EPA Telephone: N/A Last EDR Contact: 07/07/2016 Next Scheduled EDR Contact: 10/17/2016 Data Release Frequency: Quarterly

### Delisted NPL: National Priority List Deletions

The National Oil and Hazardous Substances Pollution Contingency Plan (NCP) establishes the criteria that the EPA uses to delete sites from the NPL. In accordance with 40 CFR 300.425.(e), sites may be deleted from the NPL where no further response is appropriate.

Date of Government Version: 03/07/2016 Date Data Arrived at EDR: 04/05/2016 Date Made Active in Reports: 04/15/2016 Number of Days to Update: 10

Source: EPA Telephone: N/A Last EDR Contact: 07/07/2016 Next Scheduled EDR Contact: 10/17/2016 Data Release Frequency: Quarterly

#### NPL LIENS: Federal Superfund Liens

Federal Superfund Liens. Under the authority granted the USEPA by CERCLA of 1980, the USEPA has the authority to file liens against real property in order to recover remedial action expenditures or when the property owner received notification of potential liability. USEPA compiles a listing of filed notices of Superfund Liens.

Date of Government Version: 10/15/1991	Source: EPA
Date Data Arrived at EDR: 02/02/1994	Telephone: 202-564-4267
Date Made Active in Reports: 03/30/1994	Last EDR Contact: 08/15/2011
Number of Days to Update: 56	Next Scheduled EDR Contact: 11/28/2011
	Data Release Frequency: No Update Planned

#### SEMS: Superfund Enterprise Management System

SEMS (Superfund Enterprise Management System) tracks hazardous waste sites, potentially hazardous waste sites, and remedial activities performed in support of EPA's Superfund Program across the United States. The list was formerly know as CERCLIS, renamed to SEMS by the EPA in 2015. The list contains data on potentially hazardous waste sites that have been reported to the USEPA by states, municipalities, private companies and private persons, pursuant to Section 103 of the Comprehensive Environmental Response, Compensation, and Liability Act (CERCLA). This dataset also contains sites which are either proposed to or on the National Priorities List (NPL) and the sites which are in the screening and assessment phase for possible inclusion on the NPL.

Date of Government Version: 03/07/2016 Date Data Arrived at EDR: 04/05/2016 Date Made Active in Reports: 04/15/2016 Number of Days to Update: 10 Source: EPA Telephone: 800-424-9346 Last EDR Contact: 07/22/2016 Next Scheduled EDR Contact: 10/31/2016 Data Release Frequency: Quarterly

### SEMS-ARCHIVE: Superfund Enterprise Management System Archive

SEMS-ARCHIVE (Superfund Enterprise Management System Archive) tracks sites that have no further interest under the Federal Superfund Program based on available information. The list was formerly known as the CERCLIS-NFRAP, renamed to SEMS ARCHIVE by the EPA in 2015. EPA may perform a minimal level of assessment work at a site while it is archived if site conditions change and/or new information becomes available. Archived sites have been removed and archived from the inventory of SEMS sites. Archived status indicates that, to the best of EPA's knowledge, assessment at a site has been completed and that EPA has determined no further steps will be taken to list the site on the National Priorities List (NPL), unless information indicates this decision was not appropriate or other considerations require a recommendation for listing at a later time. The decision does not necessarily mean that there is no hazard associated with a given site; it only means that. based upon available information, the location is not judged to be potential NPL site.

Date of Government Version: 03/07/2016 Date Data Arrived at EDR: 04/05/2016 Date Made Active in Reports: 04/15/2016 Number of Days to Update: 10 Source: EPA Telephone: 800-424-9346 Last EDR Contact: 07/22/2016 Next Scheduled EDR Contact: 10/31/2016 Data Release Frequency: Quarterly

#### LIENS 2: CERCLA Lien Information

A Federal CERCLA ('Superfund') lien can exist by operation of law at any site or property at which EPA has spent Superfund monies. These monies are spent to investigate and address releases and threatened releases of contamination. CERCLIS provides information as to the identity of these sites and properties.

Source: Environmental Protection Agency
Telephone: 202-564-6023
Last EDR Contact: 07/29/2016
Next Scheduled EDR Contact: 11/07/2016
Data Release Frequency: Varies

#### CORRACTS: Corrective Action Report

CORRACTS identifies hazardous waste handlers with RCRA corrective action activity.

Date of Government Version: 12/09/2015 Date Data Arrived at EDR: 03/02/2016 Date Made Active in Reports: 04/05/2016 Number of Days to Update: 34 Source: EPA Telephone: 800-424-9346 Last EDR Contact: 06/30/2016 Next Scheduled EDR Contact: 10/10/2016 Data Release Frequency: Quarterly

#### RCRA-TSDF: RCRA - Treatment, Storage and Disposal

RCRAInfo is EPA's comprehensive information system, providing access to data supporting the Resource Conservation and Recovery Act (RCRA) of 1976 and the Hazardous and Solid Waste Amendments (HSWA) of 1984. The database includes selective information on sites which generate, transport, store, treat and/or dispose of hazardous waste as defined by the Resource Conservation and Recovery Act (RCRA). Transporters are individuals or entities that move hazardous waste from the generator offsite to a facility that can recycle, treat, store, or dispose of the waste. TSDFs treat, store, or dispose of the waste.

Date of Government Version: 12/09/2015	Source: Environmental Protection Agency
Date Data Arrived at EDR: 03/02/2016	Telephone: 303-312-6149
Date Made Active in Reports: 04/05/2016	Last EDR Contact: 06/30/2016
Number of Days to Update: 34	Next Scheduled EDR Contact: 10/17/2016
	Data Release Frequency: Quarterly

### RCRA-LQG: RCRA - Large Quantity Generators

RCRAInfo is EPA's comprehensive information system, providing access to data supporting the Resource Conservation and Recovery Act (RCRA) of 1976 and the Hazardous and Solid Waste Amendments (HSWA) of 1984. The database includes selective information on sites which generate, transport, store, treat and/or dispose of hazardous waste as defined by the Resource Conservation and Recovery Act (RCRA). Large quantity generators (LQGs) generate over 1,000 kilograms (kg) of hazardous waste, or over 1 kg of acutely hazardous waste per month.

Date of Government Version: 12/09/2015 Date Data Arrived at EDR: 03/02/2016 Date Made Active in Reports: 04/05/2016 Number of Days to Update: 34

Source: Environmental Protection Agency Telephone: 303-312-6149 Last EDR Contact: 06/30/2016 Next Scheduled EDR Contact: 10/17/2016 Data Release Frequency: Quarterly

## RCRA-SQG: RCRA - Small Quantity Generators

RCRAInfo is EPA's comprehensive information system, providing access to data supporting the Resource Conservation and Recovery Act (RCRA) of 1976 and the Hazardous and Solid Waste Amendments (HSWA) of 1984. The database includes selective information on sites which generate, transport, store, treat and/or dispose of hazardous waste as defined by the Resource Conservation and Recovery Act (RCRA). Small quantity generators (SQGs) generate between 100 kg and 1,000 kg of hazardous waste per month.

Date of Government Version: 12/09/2015 Source: Environmental Protection Agency Date Data Arrived at EDR: 03/02/2016 Telephone: 303-312-6149 Date Made Active in Reports: 04/05/2016 Last EDR Contact: 06/30/2016 Number of Days to Update: 34 Next Scheduled EDR Contact: 10/17/2016 Data Release Frequency: Quarterly

#### RCRA-CESQG: RCRA - Conditionally Exempt Small Quantity Generators

RCRAInfo is EPA's comprehensive information system, providing access to data supporting the Resource Conservation and Recovery Act (RCRA) of 1976 and the Hazardous and Solid Waste Amendments (HSWA) of 1984. The database includes selective information on sites which generate, transport, store, treat and/or dispose of hazardous waste as defined by the Resource Conservation and Recovery Act (RCRA). Conditionally exempt small quantity generators (CESQGs) generate less than 100 kg of hazardous waste, or less than 1 kg of acutely hazardous waste per month.

Date of Government Version: 12/09/2015 Date Data Arrived at EDR: 03/02/2016 Date Made Active in Reports: 04/05/2016 Number of Days to Update: 34

Source: Environmental Protection Agency Telephone: 303-312-6149 Last EDR Contact: 06/30/2016 Next Scheduled EDR Contact: 10/17/2016 Data Release Frequency: Varies

## RCRA NonGen / NLR: RCRA - Non Generators / No Longer Regulated

RCRAInfo is EPA's comprehensive information system, providing access to data supporting the Resource Conservation and Recovery Act (RCRA) of 1976 and the Hazardous and Solid Waste Amendments (HSWA) of 1984. The database includes selective information on sites which generate, transport, store, treat and/or dispose of hazardous waste as defined by the Resource Conservation and Recovery Act (RCRA). Non-Generators do not presently generate hazardous waste.

Date of Government Version: 12/09/2015 Date Data Arrived at EDR: 03/02/2016 Date Made Active in Reports: 04/05/2016 Number of Days to Update: 34	Source: Environmental Protection Agency Telephone: 303-312-6149 Last EDR Contact: 06/30/2016 Next Scheduled EDR Contact: 10/17/2016 Data Release Frequency: Varies
	List blace. Engineering controls include various forms of caps, building b create pathway elimination for regulated substances to enter environmental
Date of Government Version: 09/10/2015 Date Data Arrived at EDR: 09/11/2015 Date Made Active in Reports: 11/03/2015 Number of Days to Update: 53	Source: Environmental Protection Agency Telephone: 703-603-0695 Last EDR Contact: 05/25/2016 Next Scheduled EDR Contact: 09/12/2016 Data Release Frequency: Varies
such as groundwater use restrictions, constru	ols place. Institutional controls include administrative measures, uction restrictions, property use restrictions, and post remediation ure to contaminants remaining on site. Deed restrictions are generally
Date of Government Version: 09/10/2015 Date Data Arrived at EDR: 09/11/2015 Date Made Active in Reports: 11/03/2015 Number of Days to Update: 53	Source: Environmental Protection Agency Telephone: 703-603-0695 Last EDR Contact: 05/25/2016 Next Scheduled EDR Contact: 09/12/2016 Data Release Frequency: Varies
ERNS: Emergency Response Notification System Emergency Response Notification System. E substances.	RNS records and stores information on reported releases of oil and hazardou
Date of Government Version: 03/28/2016 Date Data Arrived at EDR: 03/30/2016 Date Made Active in Reports: 05/20/2016 Number of Days to Update: 51	Source: National Response Center, United States Coast Guard Telephone: 202-267-2180 Last EDR Contact: 06/28/2016 Next Scheduled EDR Contact: 10/10/2016 Data Release Frequency: Annually
HMIRS: Hazardous Materials Information Reportir Hazardous Materials Incident Report System	ng System . HMIRS contains hazardous material spill incidents reported to DOT.
Date of Government Version: 06/24/2015 Date Data Arrived at EDR: 06/26/2015 Date Made Active in Reports: 09/02/2015 Number of Days to Update: 68	Source: U.S. Department of Transportation Telephone: 202-366-4555 Last EDR Contact: 06/28/2016 Next Scheduled EDR Contact: 10/10/2016 Data Release Frequency: Annually
DOT OPS: Incident and Accident Data Department of Transporation, Office of Pipeli	ne Safety Incident and Accident data.
Date of Government Version: 07/31/2012 Date Data Arrived at EDR: 08/07/2012 Date Made Active in Reports: 09/18/2012 Number of Days to Update: 42	Source: Department of Transporation, Office of Pipeline Safety Telephone: 202-366-4595 Last EDR Contact: 08/02/2016 Next Scheduled EDR Contact: 11/14/2016 Data Release Frequency: Varies
web site as a public service. It contains addre	e U.S. Department of Justice ("the Department") provides this esses of some locations where law enforcement agencies reported rated the presence of either clandestine drug laboratories or dumpsites

web site as a public service. It contains addresses of some locations where law enforcement agencies reported they found chemicals or other items that indicated the presence of either clandestine drug laboratories or dumpsites. In most cases, the source of the entries is not the Department, and the Department has not verified the entry and does not guarantee its accuracy. Members of the public must verify the accuracy of all entries by, for example, contacting local law enforcement and local health departments.

Date of Government Version: 05/04/2016 Date Data Arrived at EDR: 06/03/2016 Date Made Active in Reports: 07/13/2016 Number of Days to Update: 40 Source: Drug Enforcement Administration Telephone: 202-307-1000 Last EDR Contact: 05/31/2016 Next Scheduled EDR Contact: 09/12/2016 Data Release Frequency: Quarterly

### US BROWNFIELDS: A Listing of Brownfields Sites

Brownfields are real property, the expansion, redevelopment, or reuse of which may be complicated by the presence or potential presence of a hazardous substance, pollutant, or contaminant. Cleaning up and reinvesting in these properties takes development pressures off of undeveloped, open land, and both improves and protects the environment. Assessment, Cleanup and Redevelopment Exchange System (ACRES) stores information reported by EPA Brownfields grant recipients on brownfields properties assessed or cleaned up with grant funding as well as information on Targeted Brownfields Assessments performed by EPA Regions. A listing of ACRES Brownfield sites is obtained from Cleanups in My Community. Cleanups in My Community provides information on Brownfields properties for which information is reported back to EPA, as well as areas served by Brownfields grant programs.

Date of Government Version: 03/21/2016 Date Data Arrived at EDR: 03/22/2016 Date Made Active in Reports: 07/13/2016 Number of Days to Update: 113 Source: Environmental Protection Agency Telephone: 202-566-2777 Last EDR Contact: 06/22/2016 Next Scheduled EDR Contact: 10/03/2016 Data Release Frequency: Semi-Annually

## DOD: Department of Defense Sites

This data set consists of federally owned or administered lands, administered by the Department of Defense, that have any area equal to or greater than 640 acres of the United States, Puerto Rico, and the U.S. Virgin Islands.

Date of Government Version: 12/31/2005 Date Data Arrived at EDR: 11/10/2006 Date Made Active in Reports: 01/11/2007 Number of Days to Update: 62 Source: USGS Telephone: 888-275-8747 Last EDR Contact: 07/15/2016 Next Scheduled EDR Contact: 10/24/2016 Data Release Frequency: Semi-Annually

#### FUDS: Formerly Used Defense Sites

The listing includes locations of Formerly Used Defense Sites properties where the US Army Corps of Engineers is actively working or will take necessary cleanup actions.

Date of Government Version: 01/31/2015 Date Data Arrived at EDR: 07/08/2015 Date Made Active in Reports: 10/13/2015 Number of Days to Update: 97 Source: U.S. Army Corps of Engineers Telephone: 202-528-4285 Last EDR Contact: 06/10/2016 Next Scheduled EDR Contact: 09/19/2016 Data Release Frequency: Varies

## LUCIS: Land Use Control Information System

LUCIS contains records of land use control information pertaining to the former Navy Base Realignment and Closure properties.

Date of Government Version: 05/28/2015 Date Data Arrived at EDR: 05/29/2015 Date Made Active in Reports: 06/11/2015 Number of Days to Update: 13 Source: Department of the Navy Telephone: 843-820-7326 Last EDR Contact: 08/12/2016 Next Scheduled EDR Contact: 11/28/2016 Data Release Frequency: Varies

### CONSENT: Superfund (CERCLA) Consent Decrees

Major legal settlements that establish responsibility and standards for cleanup at NPL (Superfund) sites. Released periodically by United States District Courts after settlement by parties to litigation matters.

Date of Government Version: 12/31/2014 Date Data Arrived at EDR: 04/17/2015 Date Made Active in Reports: 06/02/2015 Number of Days to Update: 46 Source: Department of Justice, Consent Decree Library Telephone: Varies Last EDR Contact: 07/15/2016 Next Scheduled EDR Contact: 10/10/2016 Data Release Frequency: Varies

### ROD: Records Of Decision

Record of Decision. ROD documents mandate a permanent remedy at an NPL (Superfund) site containing technical and health information to aid in the cleanup.

Date of Government Version: 11/25/2013	Source: EPA
Date Data Arrived at EDR: 12/12/2013	Telephone: 703-416-0223
Date Made Active in Reports: 02/24/2014	Last EDR Contact: 06/07/2016
Number of Days to Update: 74	Next Scheduled EDR Contact: 09/19/2016
	Data Release Frequency: Annually

UMTRA: Uranium Mill Tailings Sites

Uranium ore was mined by private companies for federal government use in national defense programs. When the mills shut down, large piles of the sand-like material (mill tailings) remain after uranium has been extracted from the ore. Levels of human exposure to radioactive materials from the piles are low; however, in some cases tailings were used as construction materials before the potential health hazards of the tailings were recognized.

Date of Government Version: 09/14/2010	Source: Department of Energy
Date Data Arrived at EDR: 10/07/2011	Telephone: 505-845-0011
Date Made Active in Reports: 03/01/2012	Last EDR Contact: 08/23/2016
Number of Days to Update: 146	Next Scheduled EDR Contact: 12/05/2016
	Data Release Frequency: Varies

## DEBRIS REGION 9: Torres Martinez Reservation Illegal Dump Site Locations

A listing of illegal dump sites location on the Torres Martinez Indian Reservation located in eastern Riverside County and northern Imperial County, California.

Date of Government Version: 01/12/2009	Source: EPA, Region 9
Date Data Arrived at EDR: 05/07/2009	Telephone: 415-947-4219
Date Made Active in Reports: 09/21/2009	Last EDR Contact: 07/20/2016
Number of Days to Update: 137	Next Scheduled EDR Contact: 10/07/2016
	Data Release Frequency: No Update Planned

### ODI: Open Dump Inventory

An open dump is defined as a disposal facility that does not comply with one or more of the Part 257 or Part 258 Subtitle D Criteria.

Date of Government Version: 06/30/1985	Source: Environmental Protection Agency
Date Data Arrived at EDR: 08/09/2004	Telephone: 800-424-9346
Date Made Active in Reports: 09/17/2004	Last EDR Contact: 06/09/2004
Number of Days to Update: 39	Next Scheduled EDR Contact: N/A
	Data Release Frequency: No Update Planned

### US MINES 3: Active Mines & Mineral Plants Database Listing

Active Mines and Mineral Processing Plant operations for commodities monitored by the Minerals Information Team of the USGS.

Date of Government Version: 04/14/2011		
Date Data Arrived at EDR: 06/08/2011		
Date Made Active in Reports: 09/13/2011		
Number of Days to Update: 97		

Source: USGS Telephone: 703-648-7709 Last EDR Contact: 06/03/2016 Next Scheduled EDR Contact: 09/12/2016 Data Release Frequency: Varies

#### US MINES: Mines Master Index File

Contains all mine identification numbers issued for mines active or opened since 1971. The data also includes violation information.

Date of Government Version: 02/09/2016	Source: Department of Labor, Mine Safety and Health Administration
Date Data Arrived at EDR: 03/02/2016	Telephone: 303-231-5959
Date Made Active in Reports: 04/15/2016	Last EDR Contact: 06/02/2016
Number of Days to Update: 44	Next Scheduled EDR Contact: 09/12/2016
	Data Release Frequency: Semi-Annually

### US MINES 2: Ferrous and Nonferrous Metal Mines Database Listing This map layer includes ferrous (ferrous metal mines are facilities that extract ferrous metals, such as iron

ore or molybdenum) and nonferrous (Nonferrous metal mines are facilities that extract nonferrous metals, such as gold, silver, copper, zinc, and lead) metal mines in the United States.

Date of Government Version: 12/05/2005	Source: USGS
Date Data Arrived at EDR: 02/29/2008	Telephone: 703-648-7709
Date Made Active in Reports: 04/18/2008	Last EDR Contact: 06/03/2016
Number of Days to Update: 49	Next Scheduled EDR Contact: 09/12/2016
	Data Release Frequency: Varies
TRIS: Toxic Chemical Release Inventory System Toxic Release Inventory System. TRIS identifi land in reportable quantities under SARA Title	es facilities which release toxic chemicals to the air, water and III Section 313.
Date of Government Version: 12/31/2014	Source: EPA
Date Data Arrived at EDR: 11/24/2015	Telephone: 202-566-0250
Date Made Active in Reports: 04/05/2016	Last EDR Contact: 05/24/2016
Number of Days to Update: 133	Next Scheduled EDR Contact: 09/05/2016

TSCA: Toxic Substances Control Act

Toxic Substances Control Act. TSCA identifies manufacturers and importers of chemical substances included on the TSCA Chemical Substance Inventory list. It includes data on the production volume of these substances by plant site.

Date of Government Version: 12/31/2012 Date Data Arrived at EDR: 01/15/2015 Date Made Active in Reports: 01/29/2015 Number of Days to Update: 14 Source: EPA Telephone: 202-260-5521 Last EDR Contact: 06/24/2016 Next Scheduled EDR Contact: 10/03/2016 Data Release Frequency: Every 4 Years

Data Release Frequency: Annually

FTTS: FIFRA/ TSCA Tracking System - FIFRA (Federal Insecticide, Fungicide, & Rodenticide Act)/TSCA (Toxic Substances Control Act) FTTS tracks administrative cases and pesticide enforcement actions and compliance activities related to FIFRA, TSCA and EPCRA (Emergency Planning and Community Right-to-Know Act). To maintain currency, EDR contacts the Agency on a quarterly basis.

Date of Government Version: 04/09/2009 Date Data Arrived at EDR: 04/16/2009 Date Made Active in Reports: 05/11/2009 Number of Days to Update: 25 Source: EPA/Office of Prevention, Pesticides and Toxic Substances Telephone: 202-566-1667 Last EDR Contact: 08/17/2016 Next Scheduled EDR Contact: 12/05/2016 Data Release Frequency: Quarterly

FTTS INSP: FIFRA/ TSCA Tracking System - FIFRA (Federal Insecticide, Fungicide, & Rodenticide Act)/TSCA (Toxic Substances Control Act) A listing of FIFRA/TSCA Tracking System (FTTS) inspections and enforcements.

Date of Government Version: 04/09/2009	Source: EPA
Date Data Arrived at EDR: 04/16/2009	Telephone: 202-566-1667
Date Made Active in Reports: 05/11/2009	Last EDR Contact: 08/17/2016
Number of Days to Update: 25	Next Scheduled EDR Contact: 12/05/2016
	Data Release Frequency: Quarterly

HIST FTTS: FIFRA/TSCA Tracking System Administrative Case Listing

A complete administrative case listing from the FIFRA/TSCA Tracking System (FTTS) for all ten EPA regions. The information was obtained from the National Compliance Database (NCDB). NCDB supports the implementation of FIFRA (Federal Insecticide, Fungicide, and Rodenticide Act) and TSCA (Toxic Substances Control Act). Some EPA regions are now closing out records. Because of that, and the fact that some EPA regions are not providing EPA Headquarters with updated records, it was decided to create a HIST FTTS database. It included records that may not be included in the newer FTTS database updates. This database is no longer updated.

Date of Government Version: 10/19/2006 Date Data Arrived at EDR: 03/01/2007 Date Made Active in Reports: 04/10/2007 Number of Days to Update: 40 Source: Environmental Protection Agency Telephone: 202-564-2501 Last EDR Contact: 12/17/2007 Next Scheduled EDR Contact: 03/17/2008 Data Release Frequency: No Update Planned

HIST FTTS INSP: FIFRA/TSCA Tracking System Inspection & Enforcement Case Listing A complete inspection and enforcement case listing from the FIFRA/TSCA Tracking System (FTTS) for all ten EPA regions. The information was obtained from the National Compliance Database (NCDB). NCDB supports the implementation of FIFRA (Federal Insecticide, Fungicide, and Rodenticide Act) and TSCA (Toxic Substances Control Act). Some EPA regions are now closing out records. Because of that, and the fact that some EPA regions are not providing EPA Headquarters with updated records, it was decided to create a HIST FTTS database. It included records that may not be included in the newer FTTS database updates. This database is no longer updated.

Date of Government Version: 10/19/2006	Source: Environmental Protection Agency
Date Data Arrived at EDR: 03/01/2007	Telephone: 202-564-2501
Date Made Active in Reports: 04/10/2007	Last EDR Contact: 12/17/2008
Number of Days to Update: 40	Next Scheduled EDR Contact: 03/17/2008
	Data Release Frequency: No Update Planned

### SSTS: Section 7 Tracking Systems

Section 7 of the Federal Insecticide, Fungicide and Rodenticide Act, as amended (92 Stat. 829) requires all registered pesticide-producing establishments to submit a report to the Environmental Protection Agency by March 1st each year. Each establishment must report the types and amounts of pesticides, active ingredients and devices being produced, and those having been produced and sold or distributed in the past year.

Date of Government Version: 12/31/2009 Date Data Arrived at EDR: 12/10/2010 Date Made Active in Reports: 02/25/2011 Number of Days to Update: 77 Source: EPA Telephone: 202-564-4203 Last EDR Contact: 07/25/2016 Next Scheduled EDR Contact: 11/07/2016 Data Release Frequency: Annually

#### ICIS: Integrated Compliance Information System

The Integrated Compliance Information System (ICIS) supports the information needs of the national enforcement and compliance program as well as the unique needs of the National Pollutant Discharge Elimination System (NPDES) program.

Date of Government Version: 01/23/2015 Date Data Arrived at EDR: 02/06/2015 Date Made Active in Reports: 03/09/2015 Number of Days to Update: 31 Source: Environmental Protection Agency Telephone: 202-564-5088 Last EDR Contact: 07/07/2016 Next Scheduled EDR Contact: 10/24/2016 Data Release Frequency: Quarterly

### PADS: PCB Activity Database System

PCB Activity Database. PADS Identifies generators, transporters, commercial storers and/or brokers and disposers of PCB's who are required to notify the EPA of such activities.

Date of Government Version: 07/01/2014 Date Data Arrived at EDR: 10/15/2014 Date Made Active in Reports: 11/17/2014 Number of Days to Update: 33 Source: EPA Telephone: 202-566-0500 Last EDR Contact: 07/15/2016 Next Scheduled EDR Contact: 10/24/2016 Data Release Frequency: Annually

#### MLTS: Material Licensing Tracking System

MLTS is maintained by the Nuclear Regulatory Commission and contains a list of approximately 8,100 sites which possess or use radioactive materials and which are subject to NRC licensing requirements. To maintain currency, EDR contacts the Agency on a quarterly basis.

Date of Government Version: 03/07/2016 Date Data Arrived at EDR: 03/18/2016 Date Made Active in Reports: 04/15/2016 Number of Days to Update: 28 Source: Nuclear Regulatory Commission Telephone: 301-415-7169 Last EDR Contact: 09/05/2016 Next Scheduled EDR Contact: 11/21/2016 Data Release Frequency: Quarterly

#### RADINFO: Radiation Information Database

The Radiation Information Database (RADINFO) contains information about facilities that are regulated by U.S. Environmental Protection Agency (EPA) regulations for radiation and radioactivity.

Date of Government Version: 07/07/2015 Date Data Arrived at EDR: 07/09/2015 Date Made Active in Reports: 09/16/2015 Number of Days to Update: 69 Source: Environmental Protection Agency Telephone: 202-343-9775 Last EDR Contact: 07/07/2016 Next Scheduled EDR Contact: 10/17/2016 Data Release Frequency: Quarterly

#### FINDS: Facility Index System/Facility Registry System

Facility Index System. FINDS contains both facility information and 'pointers' to other sources that contain more detail. EDR includes the following FINDS databases in this report: PCS (Permit Compliance System), AIRS (Aerometric Information Retrieval System), DOCKET (Enforcement Docket used to manage and track information on civil judicial enforcement cases for all environmental statutes), FURS (Federal Underground Injection Control), C-DOCKET (Criminal Docket System used to track criminal enforcement actions for all environmental statutes), FFIS (Federal Facilities Information System), STATE (State Environmental Laws and Statutes), and PADS (PCB Activity Data System).

Date of Government Version: 07/20/2015 Date Data Arrived at EDR: 09/09/2015 Date Made Active in Reports: 11/03/2015 Number of Days to Update: 55 Source: EPA Telephone: (303) 312-6312 Last EDR Contact: 06/08/2016 Next Scheduled EDR Contact: 09/19/2016 Data Release Frequency: Quarterly

### RAATS: RCRA Administrative Action Tracking System

RCRA Administration Action Tracking System. RAATS contains records based on enforcement actions issued under RCRA pertaining to major violators and includes administrative and civil actions brought by the EPA. For administration actions after September 30, 1995, data entry in the RAATS database was discontinued. EPA will retain a copy of the database for historical records. It was necessary to terminate RAATS because a decrease in agency resources made it impossible to continue to update the information contained in the database.

Date of Government Version: 04/17/1995 Date Data Arrived at EDR: 07/03/1995 Date Made Active in Reports: 08/07/1995 Number of Days to Update: 35 Source: EPA Telephone: 202-564-4104 Last EDR Contact: 06/02/2008 Next Scheduled EDR Contact: 09/01/2008 Data Release Frequency: No Update Planned

#### RMP: Risk Management Plans

When Congress passed the Clean Air Act Amendments of 1990, it required EPA to publish regulations and guidance for chemical accident prevention at facilities using extremely hazardous substances. The Risk Management Program Rule (RMP Rule) was written to implement Section 112(r) of these amendments. The rule, which built upon existing industry codes and standards, requires companies of all sizes that use certain flammable and toxic substances to develop a Risk Management Program, which includes a(n): Hazard assessment that details the potential effects of an accidental release, an accident history of the last five years, and an evaluation of worst-case and alternative accidental releases; Prevention program that includes safety precautions and maintenance, monitoring, and employee training measures; and Emergency response program that spells out emergency health care, employee training measures and procedures for informing the public and response agencies (e.g the fire department) should an accident occur.

Date of Government Version: 08/01/2015 Date Data Arrived at EDR: 08/26/2015 Date Made Active in Reports: 11/03/2015 Number of Days to Update: 69 Source: Environmental Protection Agency Telephone: 202-564-8600 Last EDR Contact: 07/25/2016 Next Scheduled EDR Contact: 11/07/2016 Data Release Frequency: Varies

### BRS: Biennial Reporting System

The Biennial Reporting System is a national system administered by the EPA that collects data on the generation and management of hazardous waste. BRS captures detailed data from two groups: Large Quantity Generators (LQG) and Treatment, Storage, and Disposal Facilities.

Date of Government Version: 12/31/2013 Date Data Arrived at EDR: 02/24/2015 Date Made Active in Reports: 09/30/2015 Number of Days to Update: 218 Source: EPA/NTIS Telephone: 800-424-9346 Last EDR Contact: 05/27/2016 Next Scheduled EDR Contact: 09/05/2016 Data Release Frequency: Biennially

DOCKET HWC: Hazardous Waste Compliance Docket Listing

A complete list of the Federal Agency Hazardous Waste Compliance Docket Facilities.

Date of Government Version: 03/01/2016	Source: Environmental Protection Agency
Date Data Arrived at EDR: 03/03/2016	Telephone: 202-564-0527
Date Made Active in Reports: 04/05/2016	Last EDR Contact: 08/24/2016
Number of Days to Update: 33	Next Scheduled EDR Contact: 12/12/2016 Data Release Frequency: Varies

### 2020 COR ACTION: 2020 Corrective Action Program List

The EPA has set ambitious goals for the RCRA Corrective Action program by creating the 2020 Corrective Action Universe. This RCRA cleanup baseline includes facilities expected to need corrective action. The 2020 universe contains a wide variety of sites. Some properties are heavily contaminated while others were contaminated but have since been cleaned up. Still others have not been fully investigated yet, and may require little or no remediation. Inclusion in the 2020 Universe does not necessarily imply failure on the part of a facility to meet its RCRA obligations.

Date of Government Version: 04/22/2013 Date Data Arrived at EDR: 03/03/2015 Date Made Active in Reports: 03/09/2015 Number of Days to Update: 6 Source: Environmental Protection Agency Telephone: 703-308-4044 Last EDR Contact: 08/17/2016 Next Scheduled EDR Contact: 11/21/2016 Data Release Frequency: Varies

### LEAD SMELTER 1: Lead Smelter Sites

A listing of former lead smelter site locations.

Date of Government Version: 11/25/2014 Date Data Arrived at EDR: 11/26/2014 Date Made Active in Reports: 01/29/2015 Number of Days to Update: 64 Source: Environmental Protection Agency Telephone: 703-603-8787 Last EDR Contact: 07/08/2016 Next Scheduled EDR Contact: 10/17/2016 Data Release Frequency: Varies

### LEAD SMELTER 2: Lead Smelter Sites

A list of several hundred sites in the U.S. where secondary lead smelting was done from 1931and 1964. These sites may pose a threat to public health through ingestion or inhalation of contaminated soil or dust

Date of Government Version: 04/05/2001 Date Data Arrived at EDR: 10/27/2010 Date Made Active in Reports: 12/02/2010 Number of Days to Update: 36 Source: American Journal of Public Health Telephone: 703-305-6451 Last EDR Contact: 12/02/2009 Next Scheduled EDR Contact: N/A Data Release Frequency: No Update Planned

### PRP: Potentially Responsible Parties

A listing of verified Potentially Responsible Parties

Date of Government Version: 10/25/2013 Date Data Arrived at EDR: 10/17/2014 Date Made Active in Reports: 10/20/2014 Number of Days to Update: 3 Source: EPA Telephone: 202-564-6023 Last EDR Contact: 08/12/2016 Next Scheduled EDR Contact: 11/21/2016 Data Release Frequency: Quarterly

UXO: Unexploded Ordnance Sites

A listing of unexploded ordnance site locations

Date of Government Version: 10/25/2015 Date Data Arrived at EDR: 01/29/2016 Date Made Active in Reports: 04/05/2016 Number of Days to Update: 67	Source: Department of Defense Telephone: 571-373-0407 Last EDR Contact: 06/20/2016 Next Scheduled EDR Contact: 10/03/2016 Data Release Frequency: Varies
US HIST CDL: National Clandestine Laboratory Re A listing of clandestine drug lab locations that Register.	egister have been removed from the DEAs National Clandestine Laboratory
Date of Government Version: 05/04/2016 Date Data Arrived at EDR: 06/03/2016 Date Made Active in Reports: 07/13/2016 Number of Days to Update: 40	Source: Drug Enforcement Administration Telephone: 202-307-1000 Last EDR Contact: 05/31/2016 Next Scheduled EDR Contact: 06/13/2016 Data Release Frequency: No Update Planned
of Superfund Remediation and Technology In drycleaner remediation programs. Currently the	diation of Drycleaners Listing aners was established in 1998, with support from the U.S. EPA Office novation. It is comprised of representatives of states with established ne member states are Alabama, Connecticut, Florida, Illinois, Kansas, South Carolina, Tennessee, Texas, and Wisconsin.
Date of Government Version: 03/07/2011 Date Data Arrived at EDR: 03/09/2011 Date Made Active in Reports: 05/02/2011 Number of Days to Update: 54	Source: Environmental Protection Agency Telephone: 615-532-8599 Last EDR Contact: 08/15/2016 Next Scheduled EDR Contact: 11/28/2016 Data Release Frequency: Varies
FEMA UST: Underground Storage Tank Listing A listing of all FEMA owned underground stor	age tanks.
Date of Government Version: 01/01/2010 Date Data Arrived at EDR: 02/16/2010 Date Made Active in Reports: 04/12/2010 Number of Days to Update: 55	Source: FEMA Telephone: 202-646-5797 Last EDR Contact: 07/07/2016 Next Scheduled EDR Contact: 10/24/2016 Data Release Frequency: Varies
COAL ASH EPA: Coal Combustion Residues Surfa A listing of coal combustion residues surface	ace Impoundments List impoundments with high hazard potential ratings.
Date of Government Version: 07/01/2014 Date Data Arrived at EDR: 09/10/2014 Date Made Active in Reports: 10/20/2014 Number of Days to Update: 40	Source: Environmental Protection Agency Telephone: N/A Last EDR Contact: 06/10/2016 Next Scheduled EDR Contact: 09/19/2016 Data Release Frequency: Varies
FEDERAL FACILITY: Federal Facility Site Information listing A listing of National Priority List (NPL) and Base Realignment and Closure (BRAC) sites found in the Comprehensive Environmental Response, Compensation and Liability Information System (CERCLIS) Database where EPA Federal Facilities Restoration and Reuse Office is involved in cleanup activities.	
Date of Government Version: 11/13/2015 Date Data Arrived at EDR: 01/06/2016 Date Made Active in Reports: 05/20/2016 Number of Days to Update: 135	Source: Environmental Protection Agency Telephone: 703-603-8704 Last EDR Contact: 07/06/2016 Next Scheduled EDR Contact: 10/17/2016 Data Release Frequency: Varies

COAL ASH DOE: Steam-Electric Plant Operation Data

A listing of power plants that store ash in surface ponds.

Date of Government Version: 12/31/2005 Date Data Arrived at EDR: 08/07/2009 Date Made Active in Reports: 10/22/2009 Number of Days to Update: 76 Source: Department of Energy Telephone: 202-586-8719 Last EDR Contact: 06/09/2016 Next Scheduled EDR Contact: 09/19/2016 Data Release Frequency: Varies

US AIRS (AFS): Aerometric Information Retrieval System Facility Subsystem (AFS)

The database is a sub-system of Aerometric Information Retrieval System (AIRS). AFS contains compliance data on air pollution point sources regulated by the U.S. EPA and/or state and local air regulatory agencies. This information comes from source reports by various stationary sources of air pollution, such as electric power plants, steel mills, factories, and universities, and provides information about the air pollutants they produce. Action, air program, air program pollutant, and general level plant data. It is used to track emissions and compliance data from industrial plants.

Date of Government Version: 10/20/2015	Source: EPA
Date Data Arrived at EDR: 10/27/2015	Telephone: 202-564-2496
Date Made Active in Reports: 01/04/2016	Last EDR Contact: 06/22/2016
Number of Days to Update: 69	Next Scheduled EDR Contact: 10/10/2016
	Data Release Frequency: Annually

US AIRS MINOR: Air Facility System Data A listing of minor source facilities.

> Date of Government Version: 10/20/2015 Date Data Arrived at EDR: 10/27/2015 Date Made Active in Reports: 01/04/2016 Number of Days to Update: 69

Source: EPA Telephone: 202-564-2496

Last EDR Contact: 06/22/2016 Next Scheduled EDR Contact: 10/10/2016 Data Release Frequency: Annually

### US FIN ASSUR: Financial Assurance Information

All owners and operators of facilities that treat, store, or dispose of hazardous waste are required to provide proof that they will have sufficient funds to pay for the clean up, closure, and post-closure care of their facilities.

Date of Government Version: 09/01/2015 Date Data Arrived at EDR: 09/03/2015 Date Made Active in Reports: 11/03/2015 Number of Days to Update: 61 Source: Environmental Protection Agency Telephone: 202-566-1917 Last EDR Contact: 08/17/2016 Next Scheduled EDR Contact: 11/28/2016 Data Release Frequency: Quarterly

#### EPA WATCH LIST: EPA WATCH LIST

EPA maintains a "Watch List" to facilitate dialogue between EPA, state and local environmental agencies on enforcement matters relating to facilities with alleged violations identified as either significant or high priority. Being on the Watch List does not mean that the facility has actually violated the law only that an investigation by EPA or a state or local environmental agency has led those organizations to allege that an unproven violation has in fact occurred. Being on the Watch List does not represent a higher level of concern regarding the alleged violations that were detected, but instead indicates cases requiring additional dialogue between EPA, state and local agencies - primarily because of the length of time the alleged violation has gone unaddressed or unresolved.

Date of Government Version: 08/30/2013 Date Data Arrived at EDR: 03/21/2014 Date Made Active in Reports: 06/17/2014 Number of Days to Update: 88 Source: Environmental Protection Agency Telephone: 617-520-3000 Last EDR Contact: 08/08/2016 Next Scheduled EDR Contact: 11/21/2016 Data Release Frequency: Quarterly

### FUSRAP: Formerly Utilized Sites Remedial Action Program

DOE established the Formerly Utilized Sites Remedial Action Program (FUSRAP) in 1974 to remediate sites where radioactive contamination remained from Manhattan Project and early U.S. Atomic Energy Commission (AEC) operations.

Date of Government Version: 03/11/2016 Date Data Arrived at EDR: 03/15/2016 Date Made Active in Reports: 06/03/2016 Number of Days to Update: 80 Source: Department of Energy Telephone: 202-586-3559 Last EDR Contact: 07/26/2016 Next Scheduled EDR Contact: 11/21/2016 Data Release Frequency: Varies

PCB TRANSFORMER: PCB Transformer Registration Database The database of PCB transformer registrations that includes all PCB registration submittals.		
Date of Government Version: 02/01/2011 Date Data Arrived at EDR: 10/19/2011 Date Made Active in Reports: 01/10/2012 Number of Days to Update: 83	Source: Environmental Protection Agency Telephone: 202-566-0517 Last EDR Contact: 07/29/2016 Next Scheduled EDR Contact: 11/07/2016 Data Release Frequency: Varies	
FUELS PROGRAM: EPA Fuels Program Registered Listing This listing includes facilities that are registered under the Part 80 (Code of Federal Regulations) EPA Fuels Programs. All companies now are required to submit new and updated registrations.		

Date of Government Version: 05/24/2016 Date Data Arrived at EDR: 05/25/2016 Date Made Active in Reports: 07/13/2016 Number of Days to Lindate: 49	Source: EPA Telephone: 800-385-6164 Last EDR Contact: 08/23/2016 Next Scheduled EDR Contact: 12/05/2016
Number of Days to Update: 49	Next Scheduled EDR Contact: 12/05/2016
	Data Release Frequency: Quarterly

ECHO: Enforcement & Compliance History Information

ECHO provides integrated compliance and enforcement information for about 800,000 regulated facilities nationwide.

Date of Government Version: 09/20/2015	Source: Environmental Protection Agency
Date Data Arrived at EDR: 09/23/2015	Telephone: 202-564-2280
Date Made Active in Reports: 01/04/2016	Last EDR Contact: 06/22/2016
Number of Days to Update: 103	Next Scheduled EDR Contact: 10/03/2016
	Data Release Frequency: Quarterly

### STATE AND LOCAL RECORDS

SHWS: This state does not maintain a SHWS list. See the Federal CERCLIS list and Federal NPL list. State Hazardous Waste Sites. State hazardous waste site records are the states' equivalent to CERCLIS. These sites may or may not already be listed on the federal CERCLIS list. Priority sites planned for cleanup using state funds (state equivalent of Superfund) are identified along with sites where cleanup will be paid for by potentially responsible parties. Available information varies by state.

Date of Government Version: N/A Date Data Arrived at EDR: N/A Date Made Active in Reports: N/A Number of Days to Update: N/A Source: Department of Public Health & Environment Telephone: 303-692-3300 Last EDR Contact: 08/10/2016 Next Scheduled EDR Contact: 11/28/2016 Data Release Frequency: N/A

METHANE SITE: Methane Site Investigations - Jefferson County 1980

The objectives of the study are to define as closely as possible the boundaries of methane producing solid waste landfills.

Date of Government Version: 12/31/1980 Date Data Arrived at EDR: 02/13/1995 Date Made Active in Reports: 04/04/1995 Number of Days to Update: 50 Source: Jefferson County Health Department Telephone: 303-239-7175 Last EDR Contact: 01/27/1995 Next Scheduled EDR Contact: N/A Data Release Frequency: No Update Planned

SWF/LF: Solid Waste Sites & Facilities

Solid Waste Facilities/Landfill Sites. SWF/LF type records typically contain an inventory of solid waste disposal facilities or landfills in a particular state. Depending on the state, these may be active or inactive facilities or open dumps that failed to meet RCRA Subtitle D Section 4004 criteria for solid waste landfills or disposal sites.

Date of Government Version: 12/04/2014 Date Data Arrived at EDR: 02/13/2015 Date Made Active in Reports: 03/04/2015 Number of Days to Update: 19

Source: Department of Public Health & Environment Telephone: 303-692-3300 Last EDR Contact: 08/12/2016 Next Scheduled EDR Contact: 11/21/2016 Data Release Frequency: Annually

#### METHANE INVESTIGATION: Methane Gas & Swamp Findings

The primary objective of this study was to assess methane gas related hazards at selected landfill sites in Colorado. These sites were selected by the Colorado Department of Health following evaluation of responses received from County and Municipal agencies about completed and existing landfills within their jurisdiction.

	Date of Government Version: 03/15/1979 Date Data Arrived at EDR: 02/13/1995 Date Made Active in Reports: 04/04/1995 Number of Days to Update: 50	Source: Department of Health Telephone: 303-640-3335 Last EDR Contact: 01/27/1995 Next Scheduled EDR Contact: N/A Data Release Frequency: No Update Planned
HIST	ORICAL LANDFILL: Historical Landfill List Abandoned/Inactive Landfills.	
	Date of Government Version: 01/31/1993 Date Data Arrived at EDR: 04/24/1994 Date Made Active in Reports: 05/30/1994 Number of Days to Update: 36	Source: Department of Public Health & Environment Telephone: 303-692-3300 Last EDR Contact: 09/05/1996 Next Scheduled EDR Contact: N/A Data Release Frequency: No Update Planned
SWRCY: Registered Recyclers Listing A listing of registered recycler locations in the state of Colorado.		
	Date of Government Version: 06/06/2016 Date Data Arrived at EDR: 06/13/2016 Date Made Active in Reports: 08/01/2016 Number of Days to Update: 49	Source: Department of Public Health & Environment Telephone: 303-692-3337 Last EDR Contact: 06/09/2016 Next Scheduled EDR Contact: 09/26/2016 Data Release Frequency: Varies
LUST: Leaking Underground Storage Tank List Leaking Underground Storage Tank Incident Reports. LUST records contain an inventory of reported leaking underground storage tank incidents. Not all states maintain these records, and the information stored varies by state.		
	Date of Government Version: 06/21/2016 Date Data Arrived at EDR: 06/24/2016 Date Made Active in Reports: 08/01/2016 Number of Days to Update: 38	Source: Department of Labor and Employment, Oil Inspection Section Telephone: 303-318-8521 Last EDR Contact: 06/15/2016 Next Scheduled EDR Contact: 09/19/2016 Data Release Frequency: Quarterly
TRUST: Lust Trust Sites Reimbursement application package. The 1989 Colorado General Assembly established Colorado's Petroleum Storage Tank Fund. The Fund reimburses eligible applicants for allowable costs incurred in cleaning up petroleum contamination from underground and aboveground petroleum storage tanks, as well as for third-party liability expenses. Remediation of contamination caused by railroad or aircraft fuel is not eligible for reimbursement. The Fund satisfies federal		

of contamination caused by railroad or aircraft fuel is not eligible for reimbursement. The Fund satisfies federal Environmental Protection Agency financial assurance requirements. Monies in the Fund come from various sources, predominantly the state environmental surcharge imposed on all petroleum products except railroad or aircraft fuel.

Date of Government Version: 07/07/2016 Date Data Arrived at EDR: 07/11/2016 Date Made Active in Reports: 08/01/2016 Number of Days to Update: 21 Source: Department of Labor and Employment, Oil Inspection Section Telephone: 303-318-8521 Last EDR Contact: 06/24/2016 Next Scheduled EDR Contact: 10/10/2016 Data Release Frequency: Varies

### UST: Underground Storage Tank Database

Registered Underground Storage Tanks. UST's are regulated under Subtitle I of the Resource Conservation and Recovery Act (RCRA) and must be registered with the state department responsible for administering the UST program. Available information varies by state program.

	Date of Government Version: 06/21/2016 Date Data Arrived at EDR: 06/24/2016 Date Made Active in Reports: 08/16/2016 Number of Days to Update: 53	Source: Department of Labor and Employment, Oil Inspection Section Telephone: 303-318-8521 Last EDR Contact: 06/15/2016 Next Scheduled EDR Contact: 09/19/2016 Data Release Frequency: Quarterly
	LAST: Leaking Aboveground Storage Tank Listing A listing of leaking aboveground storage tanks	sites.
	Date of Government Version: 06/21/2016 Date Data Arrived at EDR: 06/24/2016 Date Made Active in Reports: 08/01/2016 Number of Days to Update: 38	Source: Department of Labor & Employment Telephone: 303-318-8525 Last EDR Contact: 06/15/2016 Next Scheduled EDR Contact: 09/19/2016 Data Release Frequency: Varies
	AST: Aboveground Tank List Aboveground storage tank locations.	
	Date of Government Version: 06/21/2016 Date Data Arrived at EDR: 06/24/2016 Date Made Active in Reports: 08/16/2016 Number of Days to Update: 53	Source: Department of Labor and Employment, Oil Inspection Section Telephone: 303-318-8521 Last EDR Contact: 06/15/2016 Next Scheduled EDR Contact: 09/19/2016 Data Release Frequency: Semi-Annually
	CO ERNS: Spills Database State reported spills.	
	Date of Government Version: 06/30/2016 Date Data Arrived at EDR: 07/05/2016 Date Made Active in Reports: 08/16/2016 Number of Days to Update: 42	Source: Department of Public Health and Environmental Telephone: 303-692-2000 Last EDR Contact: 06/30/2016 Next Scheduled EDR Contact: 10/17/2016 Data Release Frequency: Quarterly
AUL: Environmental Real Covenants List Senate Bill 01-145 gave authority to the Colorado Department of Public Health and Environment to approve req to restrict the future use of a property using an enforceable agreement called an environmental covenant. When a contaminated site is not cleaned up completely, land use restrictions may be used to ensure that the selected cleanup remedy is adequately protective of human health and the environment.		enforceable agreement called an environmental covenant. When ely, land use restrictions may be used to ensure that the selected
	Date of Government Version: 05/03/2016 Date Data Arrived at EDR: 05/06/2016 Date Made Active in Reports: 05/23/2016 Number of Days to Update: 17	Source: Department of Public Health & Environment Telephone: 303-692-3331 Last EDR Contact: 07/27/2016 Next Scheduled EDR Contact: 11/14/2016 Data Release Frequency: Varies
VCP: Voluntary Cleanup & Redevelopment Act Application Tracking Report The Voluntary Cleanup and Redevelopment Act is intended to permit and encourage voluntary cleanups by a method to determine clean-up responsibilities in planning the reuse of property. The VCRA was intended which were not covered by existing regulatory programs.		ct is intended to permit and encourage voluntary cleanups by providing is in planning the reuse of property. The VCRA was intended for sites
	Date of Government Version: 12/16/2015	Source: Department of Public Health and Environmental

Date of Government Version: 12/16/2015 Date Data Arrived at EDR: 01/13/2016 Date Made Active in Reports: 03/04/2016 Number of Days to Update: 51 Source: Department of Public Health and Environmental Telephone: 303-692-3331 Last EDR Contact: 07/15/2016 Next Scheduled EDR Contact: 10/24/2016 Data Release Frequency: Semi-Annually

DRYCLEANERS: Drycleaner Facilities A listing of drycleaning facilities.

Date of Government Version: 06/06/2016 Date Data Arrived at EDR: 06/07/2016 Date Made Active in Reports: 08/01/2016 Number of Days to Update: 55	Source: Department of Public Health & Environment Telephone: 303-692-3213 Last EDR Contact: 06/02/2016 Next Scheduled EDR Contact: 09/19/2016 Data Release Frequency: Varies	
BROWNFIELDS: Brownfields Sites Listing Brownfields Sites Listing		
Date of Government Version: 07/21/2016 Date Data Arrived at EDR: 07/25/2016 Date Made Active in Reports: 08/16/2016 Number of Days to Update: 22	Source: Department of Public Health & Environment Telephone: 303-692-3331 Last EDR Contact: 07/20/2016 Next Scheduled EDR Contact: 10/07/2016 Data Release Frequency: Varies	
CDL: Meth Lab Locations Meth lab locations that were reported to the D	epartment of Public Health & Environment.	
Date of Government Version: 06/30/2016 Date Data Arrived at EDR: 07/05/2016 Date Made Active in Reports: 08/16/2016 Number of Days to Update: 42	Source: Department of Public Health and Environment Telephone: 303-692-3023 Last EDR Contact: 06/30/2016 Next Scheduled EDR Contact: 10/17/2016 Data Release Frequency: Quarterly	
NPDES: Permitted Facility Listing A listing of permitted facilities from the Water Quality Control Division.		
Date of Government Version: 04/29/2016 Date Data Arrived at EDR: 05/03/2016 Date Made Active in Reports: 05/23/2016 Number of Days to Update: 20	Source: Department of Public Health & Environment Telephone: 303-692-3611 Last EDR Contact: 08/10/2016 Next Scheduled EDR Contact: 11/14/2016 Data Release Frequency: Varies	
AIRS: Permitted Facility & Emissions Listing A listing of Air Pollution Control Division permi	ts and emissions data.	
Date of Government Version: 06/06/2016 Date Data Arrived at EDR: 06/09/2016 Date Made Active in Reports: 08/01/2016 Number of Days to Update: 53	Source: Department of Public Health & Environment Telephone: 303-692-3213 Last EDR Contact: 06/02/2016 Next Scheduled EDR Contact: 09/19/2016 Data Release Frequency: Varies	
UMTRA: Uranium Mill Tailings Sites There were nine uranium mill tailings sites in Colorado designated for cleanup under the federal Uranium Mill Tailings Radiation Control Act. These nine sites, know commonly as UMTRA sites, were remediated jointly by the State of Colorado and the U.S. Department of Energy during the late 1980's and early 1990's. Mill tailings were removed from 8 of the mill sites and relocated in engineered disposal cells. A disposal cell is designed to encapsulat the material, reduce radon emanation, and prevent the movement of water through the material. At one site, Maybell CO, the tailings were stabilized in-place at the mill site. After remediation of the tailings was completed, the State and DOE began to investigate the residual impacts to groundwater at the mill sites. The groundwater phase of the UMTRA program is on-going.		
Date of Government Version: 11/23/2004 Date Data Arrived at EDR: 03/21/2007 Date Made Active in Reports: 05/02/2007 Number of Days to Update: 42	Source: Department of Public Health & Environment Telephone: 970-248-7164 Last EDR Contact: 08/17/2016 Next Scheduled EDR Contact: 12/05/2016 Data Release Frequency: Varies	

ASBESTOS: Asbestos Abatement & Demolition Projects Asbestos abatement and demolition projects by the contractor.

Date of Government Version: 12/31/2015 Date Data Arrived at EDR: 02/10/2016 Date Made Active in Reports: 03/04/2016 Number of Days to Update: 23 Source: Department of Public Health & Environment Telephone: 303-692-3100 Last EDR Contact: 08/09/2016 Next Scheduled EDR Contact: 11/21/2016 Data Release Frequency: Semi-Annually

MINES: Permitted Mines Listing

This dataset represents permitted mines in the State of Colorado

Date of Government Version: 07/27/2015	Source: Division of Reclamation Mining and safety
Date Data Arrived at EDR: 04/19/2016	Telephone: 303-866-3567
Date Made Active in Reports: 05/23/2016	Last EDR Contact: 07/22/2016
Number of Days to Update: 34	Next Scheduled EDR Contact: 10/31/2016
	Data Release Frequency: Varies

### TRIBAL RECORDS

INDIAN RESERV: Indian Reservations

This map layer portrays Indian administered lands of the United States that have any area equal to or greater than 640 acres.

Date of Government Version: 12/31/2005	Source: USGS
Date Data Arrived at EDR: 12/08/2006	Telephone: 202-208-3710
Date Made Active in Reports: 01/11/2007	Last EDR Contact: 07/15/2016
Number of Days to Update: 34	Next Scheduled EDR Contact: 10/24/2016
	Data Release Frequency: Semi-Annually

INDIAN ODI: Report on the Status of Open Dumps on Indian Lands Location of open dumps on Indian land.

Date of Government Version: 12/31/1998 Date Data Arrived at EDR: 12/03/2007 Date Made Active in Reports: 01/24/2008 Number of Days to Update: 52 Source: Environmental Protection Agency Telephone: 703-308-8245 Last EDR Contact: 08/05/2016 Next Scheduled EDR Contact: 11/14/2016 Data Release Frequency: Varies

INDIAN LUST R9: Leaking Underground Storage Tanks on Indian Land LUSTs on Indian land in Arizona, California, New Mexico and Nevada

Date of Government Version: 02/25/2016
Date Data Arrived at EDR: 04/27/2016
Date Made Active in Reports: 06/03/2016
Number of Days to Update: 37

Source: Environmental Protection Agency Telephone: 415-972-3372 Last EDR Contact: 07/27/2016 Next Scheduled EDR Contact: 11/07/2016 Data Release Frequency: Quarterly

INDIAN LUST R10: Leaking Underground Storage Tanks on Indian Land LUSTs on Indian land in Alaska, Idaho, Oregon and Washington.

Date of Government Version: 01/07/2016 Date Data Arrived at EDR: 01/08/2016 Date Made Active in Reports: 02/18/2016 Number of Days to Update: 41 Source: EPA Region 10 Telephone: 206-553-2857 Last EDR Contact: 07/27/2016 Next Scheduled EDR Contact: 11/07/2016 Data Release Frequency: Quarterly

INDIAN LUST R7: Leaking Underground Storage Tanks on Indian Land LUSTs on Indian land in Iowa, Kansas, and Nebraska

Date of Government Version: 10/09/2015	Source: EPA Region 7
Date Data Arrived at EDR: 02/12/2016	Telephone: 913-551-7003
Date Made Active in Reports: 06/03/2016	Last EDR Contact: 07/27/2016
Number of Days to Update: 112	Next Scheduled EDR Contact: 11/07/2016
	Data Release Frequency: Varies

INDIAN LUST R6: Leaking Underground Storage Tanks on Indian Land LUSTs on Indian land in New Mexico and Oklahoma.		
Date of Government Version: 12/11/2015 Date Data Arrived at EDR: 02/19/2016 Date Made Active in Reports: 06/03/2016 Number of Days to Update: 105	Source: EPA Region 6 Telephone: 214-665-6597 Last EDR Contact: 07/27/2016 Next Scheduled EDR Contact: 11/07/2016 Data Release Frequency: Varies	
INDIAN LUST R8: Leaking Underground Storage Tanks on Indian Land LUSTs on Indian land in Colorado, Montana, North Dakota, South Dakota, Utah and Wyoming.		
Date of Government Version: 10/13/2015 Date Data Arrived at EDR: 10/23/2015 Date Made Active in Reports: 02/18/2016 Number of Days to Update: 118	Source: EPA Region 8 Telephone: 303-312-6271 Last EDR Contact: 07/27/2016 Next Scheduled EDR Contact: 11/07/2016 Data Release Frequency: Quarterly	
INDIAN LUST R5: Leaking Underground Storage Tanks on Indian Land Leaking underground storage tanks located on Indian Land in Michigan, Minnesota and Wisconsin.		
Date of Government Version: 02/17/2016 Date Data Arrived at EDR: 04/27/2016 Date Made Active in Reports: 06/03/2016 Number of Days to Update: 37	Source: EPA, Region 5 Telephone: 312-886-7439 Last EDR Contact: 07/27/2016 Next Scheduled EDR Contact: 11/07/2016 Data Release Frequency: Varies	
INDIAN LUST R1: Leaking Underground Storage Tanks on Indian Land A listing of leaking underground storage tank locations on Indian Land.		
Date of Government Version: 10/27/2015 Date Data Arrived at EDR: 10/29/2015 Date Made Active in Reports: 01/04/2016 Number of Days to Update: 67	Source: EPA Region 1 Telephone: 617-918-1313 Last EDR Contact: 07/29/2016 Next Scheduled EDR Contact: 11/07/2016 Data Release Frequency: Varies	
INDIAN LUST R4: Leaking Underground Storage Tanks on Indian Land LUSTs on Indian land in Florida, Mississippi and North Carolina.		
Date of Government Version: 02/05/2016 Date Data Arrived at EDR: 04/29/2016 Date Made Active in Reports: 06/03/2016 Number of Days to Update: 35	Source: EPA Region 4 Telephone: 404-562-8677 Last EDR Contact: 07/26/2016 Next Scheduled EDR Contact: 11/07/2016 Data Release Frequency: Semi-Annually	
INDIAN UST R10: Underground Storage Tanks on Indian Land The Indian Underground Storage Tank (UST) database provides information about underground storage tanks on Indian Iand in EPA Region 10 (Alaska, Idaho, Oregon, Washington, and Tribal Nations).		
Date of Government Version: 01/07/2016 Date Data Arrived at EDR: 01/08/2016 Date Made Active in Reports: 02/18/2016 Number of Days to Update: 41	Source: EPA Region 10 Telephone: 206-553-2857 Last EDR Contact: 07/27/2016 Next Scheduled EDR Contact: 11/07/2016 Data Release Frequency: Quarterly	

INDIAN UST R1: Underground Storage Tanks on Indian Land

The Indian Underground Storage Tank (UST) database provides information about underground storage tanks on Indian land in EPA Region 1 (Connecticut, Maine, Massachusetts, New Hampshire, Rhode Island, Vermont and ten Tribal Nations).

Date of Government Version: 10/20/2015 Date Data Arrived at EDR: 10/29/2015 Date Made Active in Reports: 01/04/2016 Number of Days to Update: 67	Source: EPA, Region 1 Telephone: 617-918-1313 Last EDR Contact: 07/29/2016 Next Scheduled EDR Contact: 11/07/2016 Data Release Frequency: Varies
	ndian Land database provides information about underground storage tanks on Indian rgia, Kentucky, Mississippi, North Carolina, South Carolina, Tennessee
Date of Government Version: 02/05/2016 Date Data Arrived at EDR: 04/29/2016 Date Made Active in Reports: 06/03/2016 Number of Days to Update: 35	Source: EPA Region 4 Telephone: 404-562-9424 Last EDR Contact: 07/26/2016 Next Scheduled EDR Contact: 11/07/2016 Data Release Frequency: Semi-Annually
INDIAN UST R5: Underground Storage Tanks on Indian Land The Indian Underground Storage Tank (UST) database provides information about underground storage tanks on Indian land in EPA Region 5 (Michigan, Minnesota and Wisconsin and Tribal Nations).	
Date of Government Version: 11/05/2015 Date Data Arrived at EDR: 11/13/2015 Date Made Active in Reports: 01/04/2016 Number of Days to Update: 52	Source: EPA Region 5 Telephone: 312-886-6136 Last EDR Contact: 07/27/2016 Next Scheduled EDR Contact: 11/07/2016 Data Release Frequency: Varies
INDIAN UST R6: Underground Storage Tanks on Indian Land The Indian Underground Storage Tank (UST) database provides information about underground storage tanks on Indian land in EPA Region 6 (Louisiana, Arkansas, Oklahoma, New Mexico, Texas and 65 Tribes).	
Date of Government Version: 12/03/2015 Date Data Arrived at EDR: 02/04/2016 Date Made Active in Reports: 06/03/2016 Number of Days to Update: 120	Source: EPA Region 6 Telephone: 214-665-7591 Last EDR Contact: 07/27/2016 Next Scheduled EDR Contact: 11/07/2016 Data Release Frequency: Semi-Annually
INDIAN UST R7: Underground Storage Tanks on Indian Land The Indian Underground Storage Tank (UST) database provides information about underground storage tanks on Indian Iand in EPA Region 7 (Iowa, Kansas, Missouri, Nebraska, and 9 Tribal Nations).	
Date of Government Version: 09/23/2014 Date Data Arrived at EDR: 11/25/2014 Date Made Active in Reports: 01/29/2015 Number of Days to Update: 65	Source: EPA Region 7 Telephone: 913-551-7003 Last EDR Contact: 07/27/2016 Next Scheduled EDR Contact: 11/07/2016 Data Release Frequency: Varies
	ndian Land database provides information about underground storage tanks on Indian orth Dakota, South Dakota, Utah, Wyoming and 27 Tribal Nations).
Date of Government Version: 01/26/2016 Date Data Arrived at EDR: 02/05/2016 Date Made Active in Reports: 06/03/2016 Number of Days to Update: 119	Source: EPA Region 8 Telephone: 303-312-6137 Last EDR Contact: 07/27/2016 Next Scheduled EDR Contact: 11/07/2016 Data Release Frequency: Quarterly
INDIAN UST R9: Underground Storage Tanks on I The Indian Underground Storage Tank (UST)	ndian Land database provides information about underground storage tanks on Indian

The Indian Underground Storage Tank (UST) database provides information about underground storage tanks o land in EPA Region 9 (Arizona, California, Hawaii, Nevada, the Pacific Islands, and Tribal Nations).

Date of Government Version: 02/25/2016 Date Data Arrived at EDR: 04/27/2016 Date Made Active in Reports: 06/03/2016 Number of Days to Update: 37

Source: EPA Region 9 Telephone: 415-972-3368 Last EDR Contact: 07/27/2016 Next Scheduled EDR Contact: 11/07/2016 Data Release Frequency: Quarterly

INDIAN VCP R7: Voluntary Cleanup Priority Lisitng

A listing of voluntary cleanup priority sites located on Indian Land located in Region 7.

Date of Government Version: 03/20/2008	5
Date Data Arrived at EDR: 04/22/2008	٦
Date Made Active in Reports: 05/19/2008	L
Number of Days to Update: 27	1
	_

Source: EPA, Region 7 Telephone: 913-551-7365 Last EDR Contact: 04/20/2009 Next Scheduled EDR Contact: 07/20/2009 Data Release Frequency: Varies

INDIAN VCP R1: Voluntary Cleanup Priority Listing

A listing of voluntary cleanup priority sites located on Indian Land located in Region 1.

Date of Government Version: 07/27/2015	Source: EPA, Region 1
Date Data Arrived at EDR: 09/29/2015	Telephone: 617-918-1102
Date Made Active in Reports: 02/18/2016	Last EDR Contact: 07/01/2016
Number of Days to Update: 142	Next Scheduled EDR Contact: 10/10/2016
	Data Release Frequency: Varies

### EDR PROPRIETARY RECORDS

### EDR MGP: EDR Proprietary Manufactured Gas Plants

The EDR Proprietary Manufactured Gas Plant Database includes records of coal gas plants (manufactured gas plants) compiled by EDR's researchers. Manufactured gas sites were used in the United States from the 1800's to 1950's to produce a gas that could be distributed and used as fuel. These plants used whale oil, rosin, coal, or a mixture of coal, oil, and water that also produced a significant amount of waste. Many of the byproducts of the gas production, such as coal tar (oily waste containing volatile and non-volatile chemicals), sludges, oils and other compounds are potentially hazardous to human health and the environment. The byproduct from this process was frequently disposed of directly at the plant site and can remain or spread slowly, serving as a continuous source of soil and groundwater contamination.

Date of Government Version: N/A Date Data Arrived at EDR: N/A Date Made Active in Reports: N/A Number of Days to Update: N/A

Source: EDR, Inc. Telephone: N/A Last EDR Contact: N/A Next Scheduled EDR Contact: N/A Data Release Frequency: No Update Planned

### EDR Hist Auto: EDR Exclusive Historic Gas Stations

EDR has searched selected national collections of business directories and has collected listings of potential gas station/filling station/service station sites that were available to EDR researchers. EDR's review was limited to those categories of sources that might, in EDR's opinion, include gas station/filling station/service station establishments. The categories reviewed included, but were not limited to gas, gas station, gasoline station, filling station, auto, automobile repair, auto service station, service station, etc. This database falls within a category of information EDR classifies as "High Risk Historical Records", or HRHR. EDR's HRHR effort presents unique and sometimes proprietary data about past sites and operations that typically create environmental concerns, but may not show up in current government records searches.

Date of Government Version: N/A Date Data Arrived at EDR: N/A Date Made Active in Reports: N/A Number of Days to Update: N/A

Source: EDR, Inc. Telephone: N/A Last EDR Contact: N/A Next Scheduled EDR Contact: N/A Data Release Frequency: Varies

### EDR Hist Cleaner: EDR Exclusive Historic Dry Cleaners

EDR has searched selected national collections of business directories and has collected listings of potential dry cleaner sites that were available to EDR researchers. EDR's review was limited to those categories of sources that might, in EDR's opinion, include dry cleaning establishments. The categories reviewed included, but were not limited to dry cleaners, cleaners, laundry, laundromat, cleaning/laundry, wash & dry etc. This database falls within a category of information EDR classifies as "High Risk Historical Records", or HRHR, EDR's HRHR effort presents unique and sometimes proprietary data about past sites and operations that typically create environmental concerns, but may not show up in current government records searches.

Date of Government Version: N/A Date Data Arrived at EDR: N/A Date Made Active in Reports: N/A Number of Days to Update: N/A Source: EDR, Inc. Telephone: N/A Last EDR Contact: N/A Next Scheduled EDR Contact: N/A Data Release Frequency: Varies

RGA LF: Recovered Government Archive Solid Waste Facilities List

The EDR Recovered Government Archive Landfill database provides a list of landfills derived from historical databases and includes many records that no longer appear in current government lists. Compiled from Records formerly available from the Department of Public Health & Environment in Colorado.

Date of Government Version: N/A Date Data Arrived at EDR: 07/01/2013 Date Made Active in Reports: 01/15/2014 Number of Days to Update: 198 Source: Department of Public Health & Environment Telephone: N/A Last EDR Contact: 06/01/2012 Next Scheduled EDR Contact: N/A Data Release Frequency: Varies

RGA LUST: Recovered Government Archive Leaking Underground Storage Tank

The EDR Recovered Government Archive Leaking Underground Storage Tank database provides a list of LUST incidents derived from historical databases and includes many records that no longer appear in current government lists. Compiled from Records formerly available from the Department of Labor and Employment, Oil Inspection Section in Colorado.

Date of Government Version: N/A Date Data Arrived at EDR: 07/01/2013 Date Made Active in Reports: 01/02/2014 Number of Days to Update: 185 Source: Department of Labor and Employment, Oil Inspection Section Telephone: N/A Last EDR Contact: 06/01/2012 Next Scheduled EDR Contact: N/A Data Release Frequency: Varies

# COUNTY RECORDS

### ADAMS COUNTY:

Summary Report on Methane Gas Hazards and Surveys Conducted on Domestic and Demolition Landfills in Adams County As of May 8, 1978, all known landfills or dumping sites in the Adams County area have been surveyed.

Date of Government Version: 05/08/1978 Date Data Arrived at EDR: 02/16/1995 Date Made Active in Reports: 04/04/1995 Number of Days to Update: 47 Source: Tri-County Health Department Telephone: 303-761-1340 Last EDR Contact: 01/27/1995 Next Scheduled EDR Contact: N/A Data Release Frequency: No Update Planned

### ARAPAHOE COUNTY:

#### A Survey of Landfills in Arapahoe County

A survey of Arapahoe County was conducted from August through November, 1977, of all open and closed landfills and dumpsites in the county. Each of the sites found was classified as domestic or demolition.

Date of Government Version: 12/31/1978 Date Data Arrived at EDR: 02/16/1995 Date Made Active in Reports: 04/04/1995 Number of Days to Update: 47 Source: Tri-County Health Department Telephone: 303-761-1340 Last EDR Contact: 01/27/1995 Next Scheduled EDR Contact: N/A Data Release Frequency: No Update Planned

BOULDER COUNTY:

#### Old Landfill Sites

Landfill sites in Boulder county.

Date of Government Version: 05/01/1986 Date Data Arrived at EDR: 11/14/1995 Date Made Active in Reports: 12/07/1995 Number of Days to Update: 23 Source: Boulder County Health Department Telephone: 303-441-1182 Last EDR Contact: 01/30/1998 Next Scheduled EDR Contact: N/A Data Release Frequency: No Update Planned

### DENVER COUNTY:

Landfills in Denver County Landfill sites in the city and county of Denver.

> Date of Government Version: 02/13/2014 Date Data Arrived at EDR: 05/16/2014 Date Made Active in Reports: 06/13/2014 Number of Days to Update: 28

Source: City and County of Denver Telephone: 720-913-4839 Last EDR Contact: 06/24/2016 Next Scheduled EDR Contact: 10/03/2016 Data Release Frequency: No Update Planned

#### Investigation of Methane Gas Hazards

The purpose of this study was to assess the actual and potential generation, migration, explosive and related problem associated with specified old landfills, and to identify existing and potential problems, suggested strategies to prevent, abate, and control such problems and recommend investigative and monitoring functions as may be deemed necessary. Eight sites determined to be priorities due to population density and potential hazards to population and property were selected by the Colorado Department of Health.

Date of Government Version: 01/01/1981 Date Data Arrived at EDR: 01/29/2013 Date Made Active in Reports: 03/08/2013 Number of Days to Update: 38 Source: City and County of Denver Department of Environmental Health Telephone: 720-865-5522 Last EDR Contact: 01/15/2013 Next Scheduled EDR Contact: N/A Data Release Frequency: No Update Planned

#### DOUGLAS COUNTY:

Douglas County Landfill Key Landfill sites in Douglas county.

> Date of Government Version: 06/12/1991 Date Data Arrived at EDR: 02/16/1995 Date Made Active in Reports: 04/04/1995 Number of Days to Update: 47

Source: Tri-County Health Department Telephone: 303-761-1340 Last EDR Contact: 01/27/1995 Next Scheduled EDR Contact: N/A Data Release Frequency: No Update Planned

### PUEBLO COUNTY:

Designated Disposal & Landfill Sites

Only inert materials. Asphalt, cement, dirt & rock unless otherwise specified. These sites are no longer active.

Date of Government Version: 04/30/1990 Date Data Arrived at EDR: 11/16/1995 Date Made Active in Reports: 12/07/1995 Number of Days to Update: 21 Source: Pueblo City-County Health Department Telephone: 719-583-4300 Last EDR Contact: 11/13/1995 Next Scheduled EDR Contact: N/A Data Release Frequency: No Update Planned

TRI COUNTY:

Tri-County Area Solid Waste Facilities List (Adams, Arapahoe and Douglas Counties)

Closed Domestic Landfills in Adams County, Closed Domestic Landfills in Arapahoe County, Closed Demolition Landfills in Arapahoe County, Closed Domestic Landfills in Douglas County.

Date of Government Version: 10/15/1983 Date Data Arrived at EDR: 02/16/1995 Date Made Active in Reports: 04/04/1995 Number of Days to Update: 47 Source: Tri-County Health Department Telephone: 303-761-1340 Last EDR Contact: 01/27/1995 Next Scheduled EDR Contact: N/A Data Release Frequency: No Update Planned

### WELD COUNTY:

Solid Waste Facilities in Weld County Solid Waste Facilities in Weld County.

> Date of Government Version: 12/05/2014 Date Data Arrived at EDR: 12/12/2014 Date Made Active in Reports: 01/07/2015 Number of Days to Update: 26

Source: Weld County Department of Public Health Telephone: 970-304-6415 Last EDR Contact: 08/12/2016 Next Scheduled EDR Contact: 11/21/2016 Data Release Frequency: No Update Planned

## OTHER DATABASE(S)

Depending on the geographic area covered by this report, the data provided in these specialty databases may or may not be complete. For example, the existence of wetlands information data in a specific report does not mean that all wetlands in the area covered by the report are included. Moreover, the absence of any reported wetlands information does not necessarily mean that wetlands do not exist in the area covered by the report.

CT MANIFEST: Hazardous Waste Manifest Data

Facility and manifest data. Manifest is a document that lists and tracks hazardous waste from the generator through transporters to a tsd facility.

Date of Government Version: 07/30/2013
Date Data Arrived at EDR: 08/19/2013
Date Made Active in Reports: 10/03/2013
Number of Days to Update: 45

Source: Department of Energy & Environmental Protection Telephone: 860-424-3375 Last EDR Contact: 08/10/2016 Next Scheduled EDR Contact: 11/28/2016 Data Release Frequency: No Update Planned

### NY MANIFEST: Facility and Manifest Data

Manifest is a document that lists and tracks hazardous waste from the generator through transporters to a TSD facility.

Date of Government Version: 05/01/2016 Date Data Arrived at EDR: 05/06/2016 Date Made Active in Reports: 06/17/2016 Number of Days to Update: 42 Source: Department of Environmental Conservation Telephone: 518-402-8651 Last EDR Contact: 08/03/2016 Next Scheduled EDR Contact: 11/14/2016 Data Release Frequency: Annually

PA MANIFEST: Manifest Information Hazardous waste manifest information.

> Date of Government Version: 12/31/2014 Date Data Arrived at EDR: 07/24/2015 Date Made Active in Reports: 08/18/2015 Number of Days to Update: 25

Source: Department of Environmental Protection Telephone: 717-783-8990 Last EDR Contact: 07/18/2016 Next Scheduled EDR Contact: 10/31/2016 Data Release Frequency: Annually

#### WI MANIFEST: Manifest Information Hazardous waste manifest information.

Date of Government Version: 12/31/2015 Date Data Arrived at EDR: 04/14/2016 Date Made Active in Reports: 06/03/2016 Number of Days to Update: 50 Source: Department of Natural Resources Telephone: N/A Last EDR Contact: 06/13/2016 Next Scheduled EDR Contact: 09/26/2016 Data Release Frequency: Annually

### **Oil/Gas Pipelines**

Source: PennWell Corporation

Petroleum Bundle (Crude Oil, Refined Products, Petrochemicals, Gas Liquids (LPG/NGL), and Specialty Gases (Miscellaneous)) N = Natural Gas Bundle (Natural Gas, Gas Liquids (LPG/NGL), and Specialty Gases (Miscellaneous)). This map includes information copyrighted by PennWell Corporation. This information is provided on a best effort basis and PennWell Corporation does not guarantee its accuracy nor warrant its fitness for any particular purpose. Such information has been reprinted with the permission of PennWell.

### Electric Power Transmission Line Data

Source: PennWell Corporation

This map includes information copyrighted by PennWell Corporation. This information is provided on a best effort basis and PennWell Corporation does not guarantee its accuracy nor warrant its fitness for any particular purpose. Such information has been reprinted with the permission of PennWell.

Sensitive Receptors: There are individuals deemed sensitive receptors due to their fragile immune systems and special sensitivity to environmental discharges. These sensitive receptors typically include the elderly, the sick, and children. While the location of all sensitive receptors cannot be determined, EDR indicates those buildings and facilities - schools, daycares, hospitals, medical centers, and nursing homes - where individuals who are sensitive receptors are likely to be located.

#### AHA Hospitals:

Source: American Hospital Association, Inc.

Telephone: 312-280-5991

The database includes a listing of hospitals based on the American Hospital Association's annual survey of hospitals.

Medical Centers: Provider of Services Listing

Source: Centers for Medicare & Medicaid Services

Telephone: 410-786-3000

A listing of hospitals with Medicare provider number, produced by Centers of Medicare & Medicaid Services,

a federal agency within the U.S. Department of Health and Human Services.

Nursing Homes

Source: National Institutes of Health

Telephone: 301-594-6248

Information on Medicare and Medicaid certified nursing homes in the United States.

Public Schools

Source: National Center for Education Statistics

Telephone: 202-502-7300

The National Center for Education Statistics' primary database on elementary

and secondary public education in the United States. It is a comprehensive, annual, national statistical database of all public elementary and secondary schools and school districts, which contains data that are comparable across all states.

Private Schools

Source: National Center for Education Statistics

Telephone: 202-502-7300

The National Center for Education Statistics' primary database on private school locations in the United States.

Daycare Centers: Daycare Listing

Source: Department of Human Services

Telephone: 303-866-5958

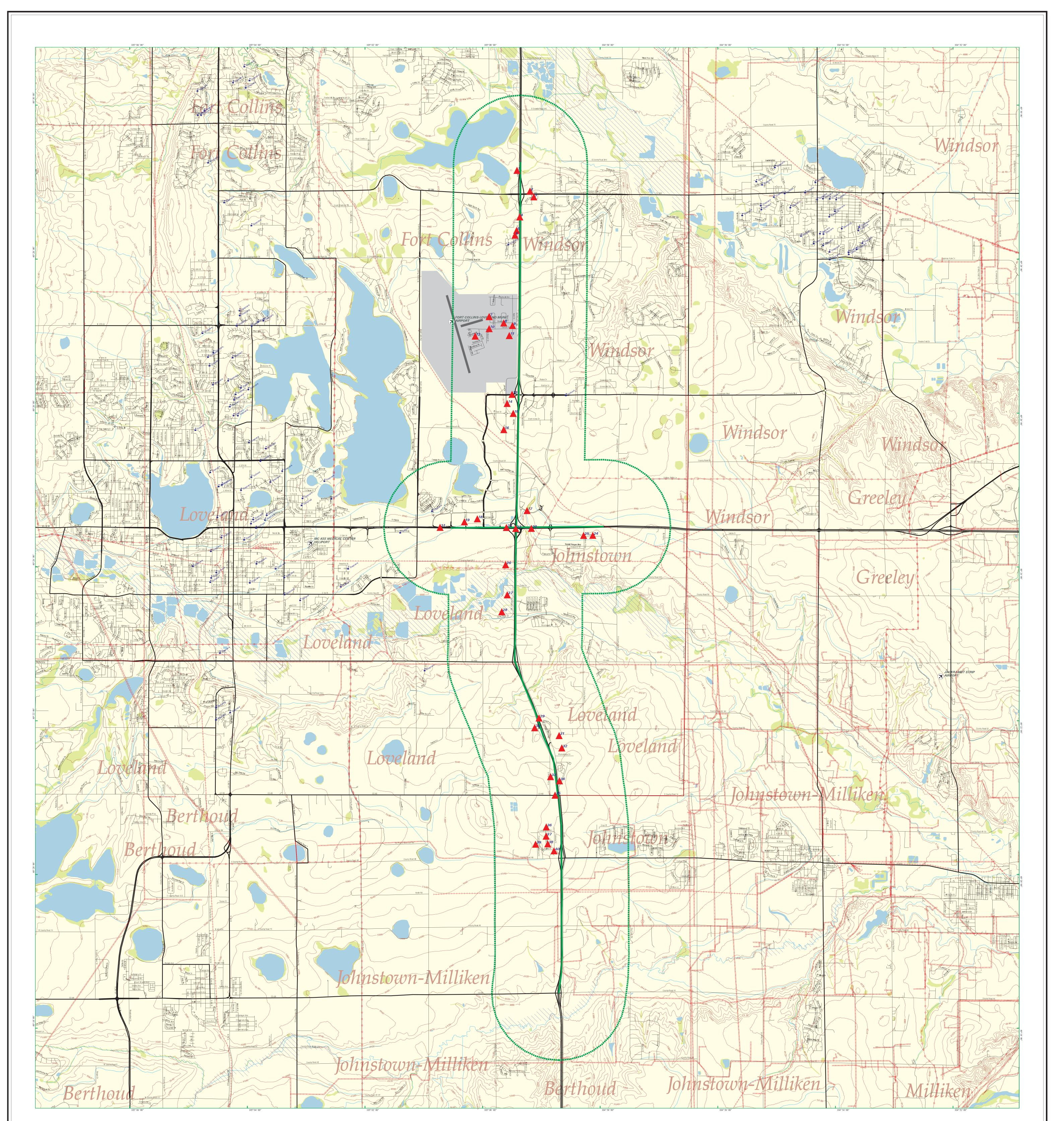
Flood Zone Data: This data, available in select counties across the country, was obtained by EDR in 2003 & 2011 from the Federal Emergency Management Agency (FEMA). Data depicts 100-year and 500-year flood zones as defined by FEMA.

NWI: National Wetlands Inventory. This data, available in select counties across the country, was obtained by EDR in 2002, 2005 and 2010 from the U.S. Fish and Wildlife Service.

State Wetlands Data: Riparian Vegetation Data Source: Division of Wildlife Telephone: 970-416-3360

# STREET AND ADDRESS INFORMATION

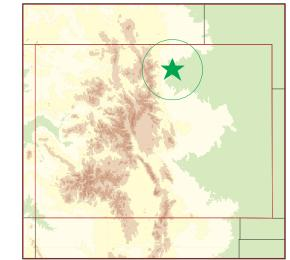
© 2015 TomTom North America, Inc. All rights reserved. This material is proprietary and the subject of copyright protection and other intellectual property rights owned by or licensed to Tele Atlas North America, Inc. The use of this material is subject to the terms of a license agreement. You will be held liable for any unauthorized copying or disclosure of this material.



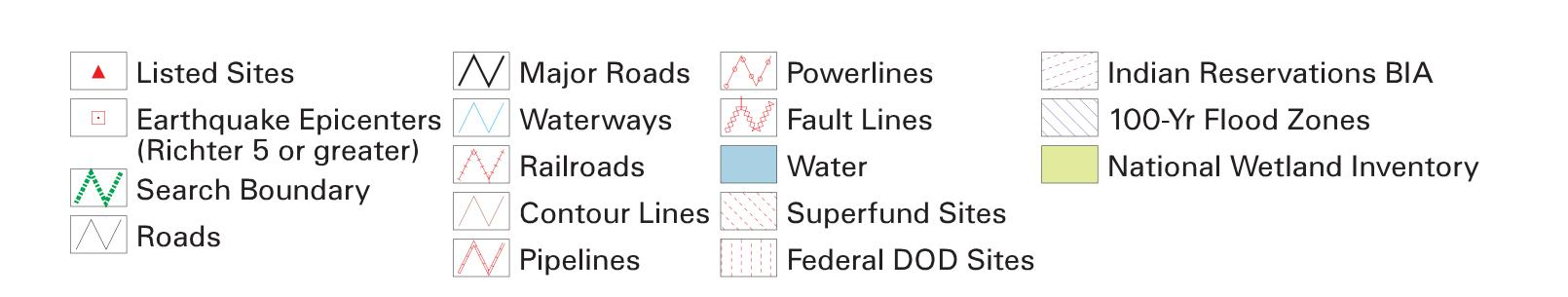


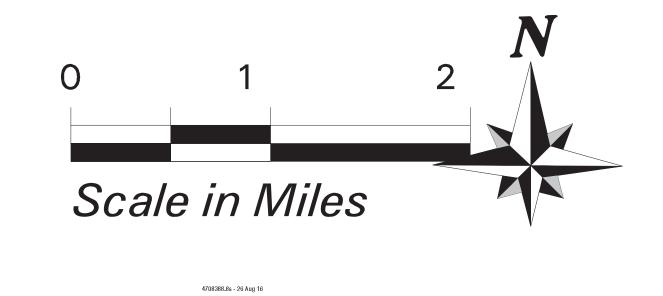
EDR DataMap® - Corridor Study





Loveland, CO





Copyright © 2016 EDR, Inc. © 2015 TomTom Rei. 2015.