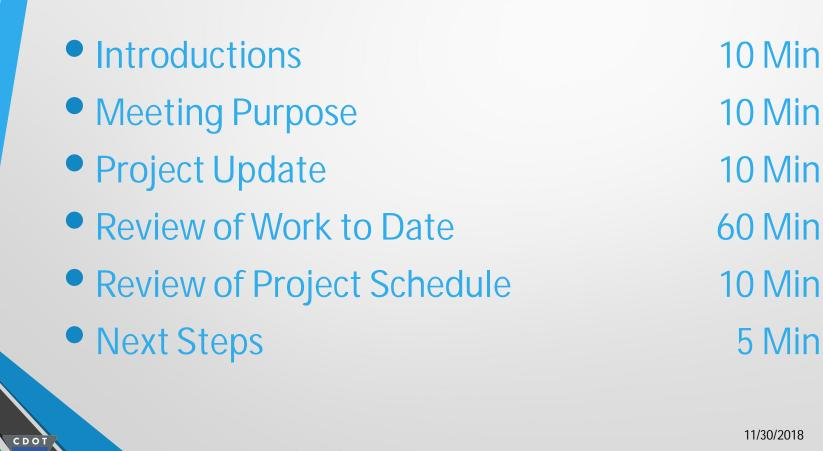
I70 Exit 203 and EB Aux Lane Feasibility Study

Project Leadership Team #2

30 November 2018



Agenda



2

Meeting Purpose





Work To Date


- Traffic
- Planning
- Environmental
- Roadway


CDOI

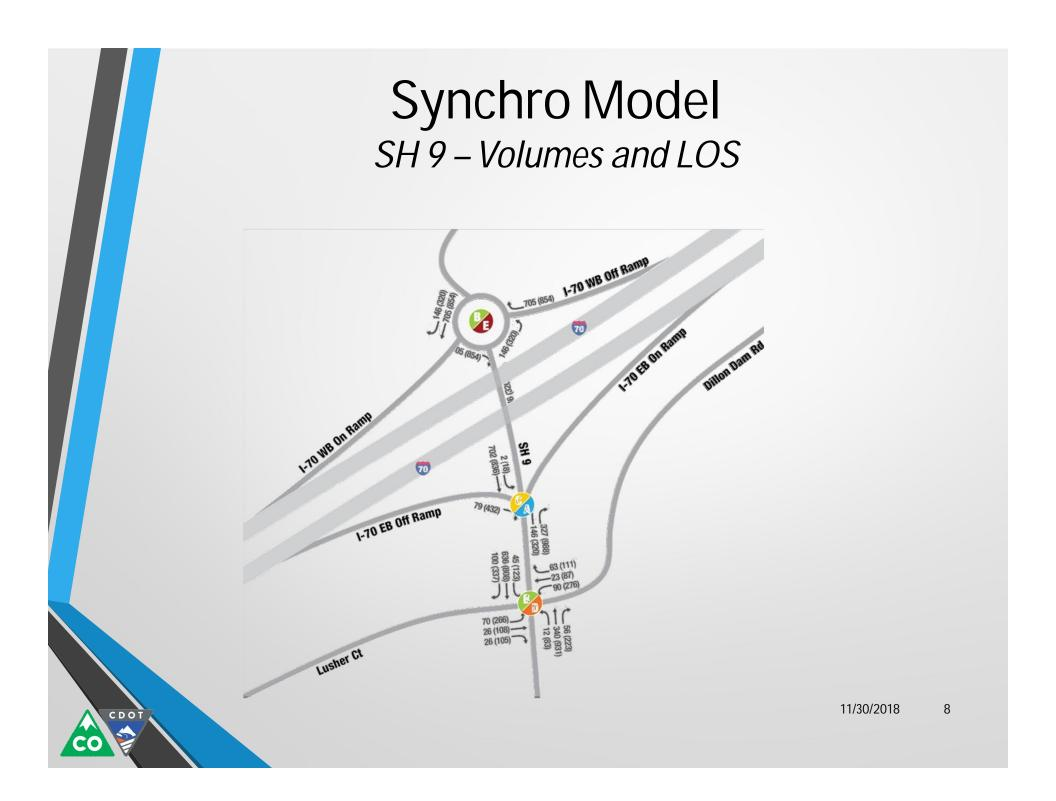
Work To Date TRAFFIC

Current Operations
Exit 203
Interstate 70
Lane Balance

CDC







Work To Date PLANNING

Safety Assessment

 DRAFT Travel Demand Forecasting Approach

CDC



Work To Date ENVIRONMENTAL

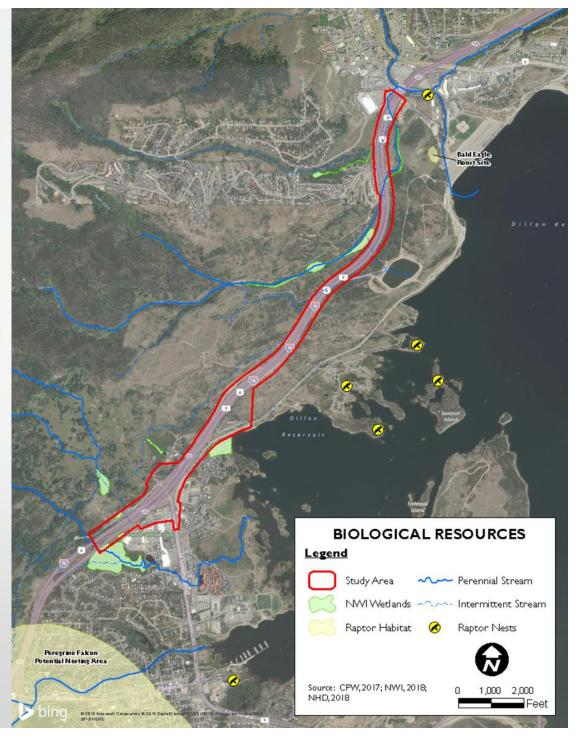
- DRAFT Environmental Overview Memo
 - Biological Resources
 - Hazardous Materials
 - Historic Resources
 - Recreational Resources



DRAFT

Biological Resources

CDOI

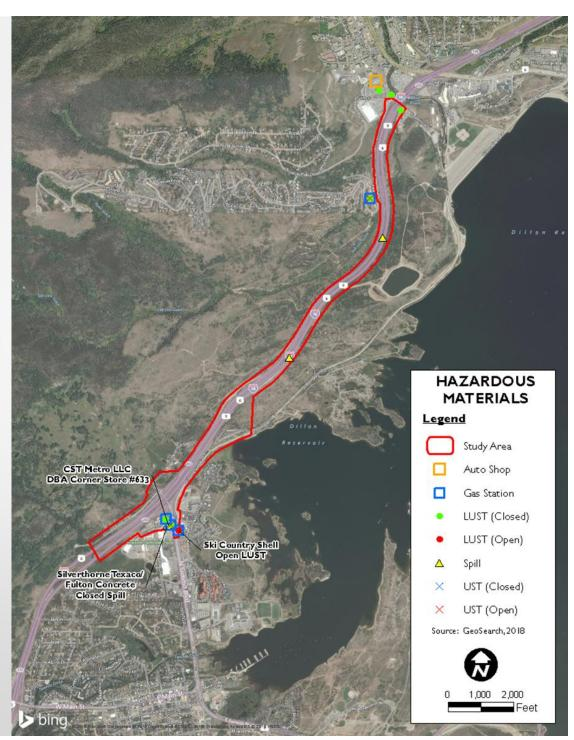


DRAFT

Hazardous Materials

CDOT

CO



DRAFT

Historic Resources

CDOT



DRAFT UPPER SALT LICK GULCH P **Recreational Resources Recreational Properties** Legend Campground 0 Trailhead Study Area Section 6(f) Property Existing Trail - - - Proposed Trail CDOI


N 1,000

2,000

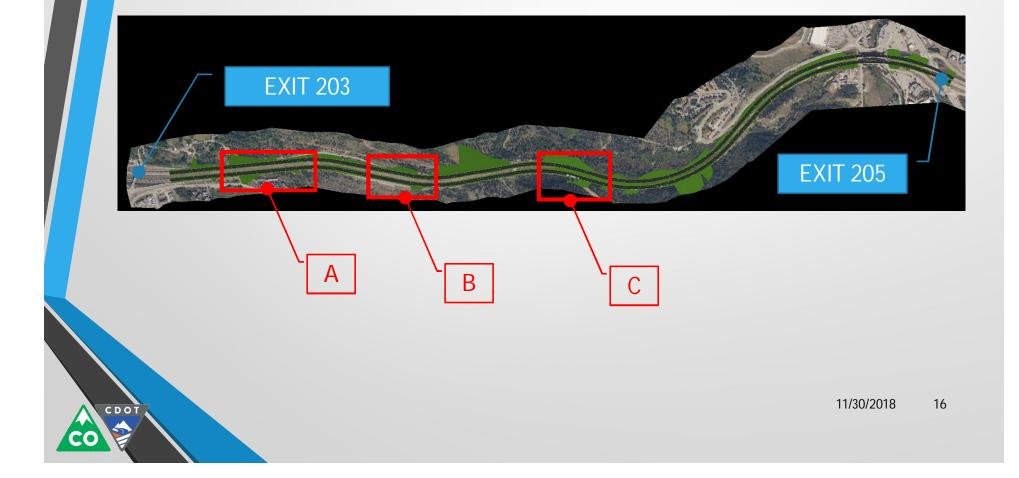
Work To Date ROADWAY

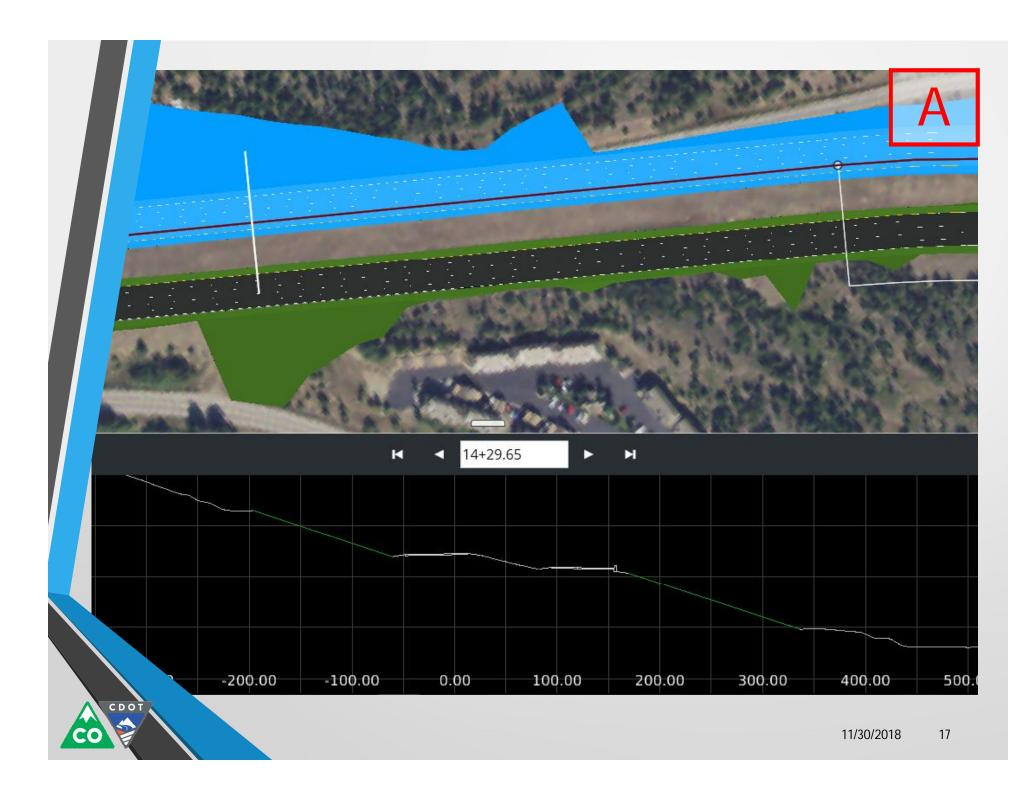
Concepts
EB Aux Lane
Chain Up
Discussion
Interchange
Intersection

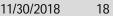
СDС

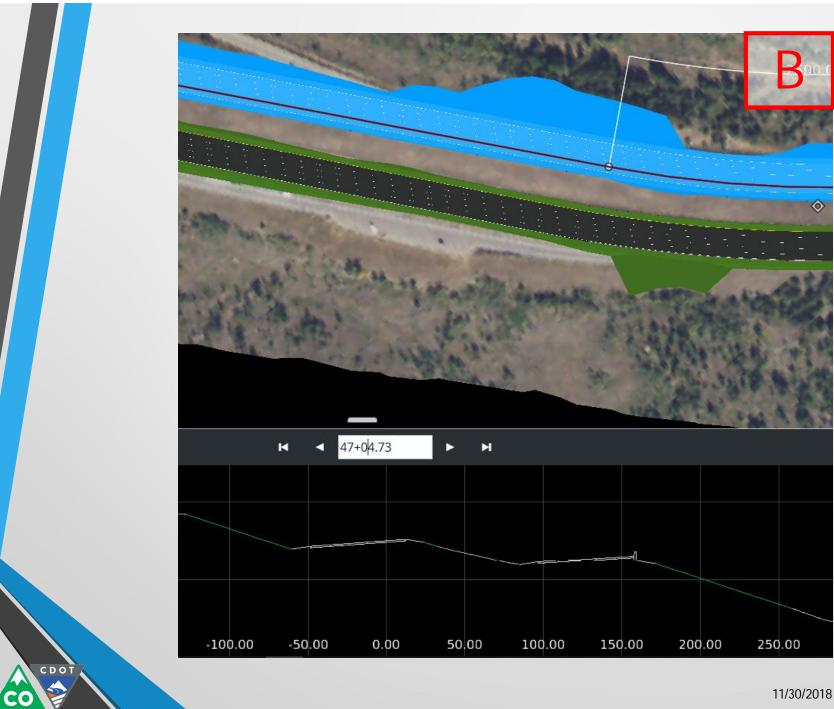


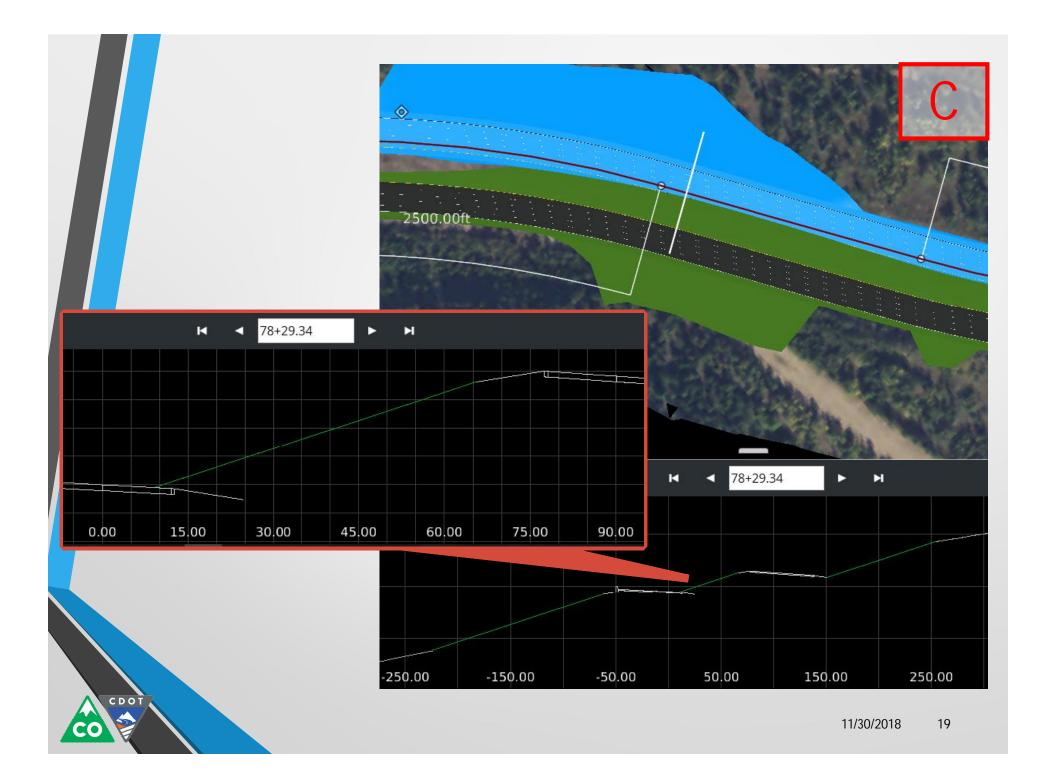
EB Auxiliary Lane












Chain Up Area OPTION 1



CDO

Chain Up Area OPTION 2



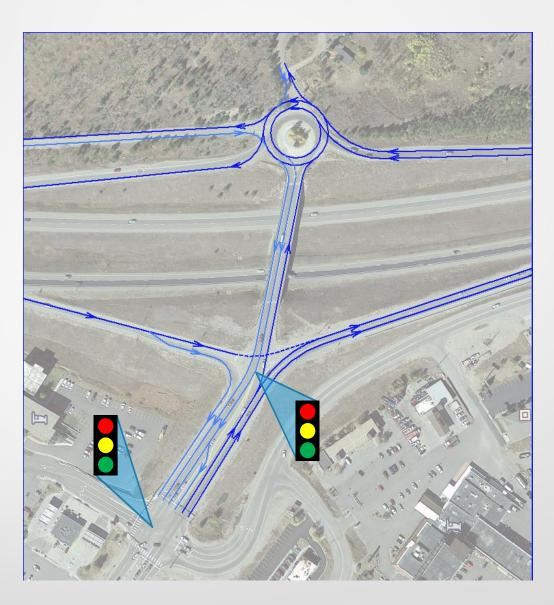
CDO

Chain Up Area OPTION 3



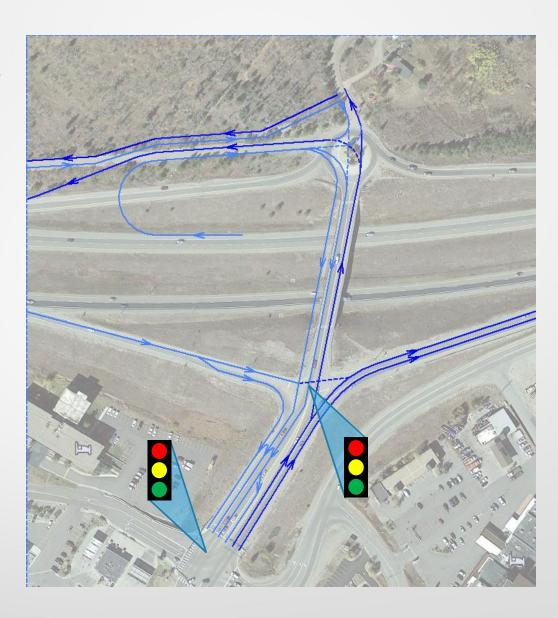
Interchange Concepts DUAL LANE ROUNDABOUT WITH SIGNAL

CDO



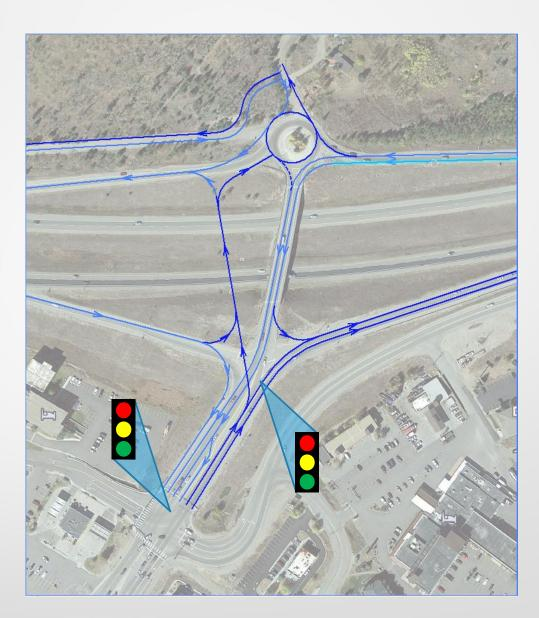
Interchange Concepts JUGHANDLE WITH SIGNAL

CDO




Interchange Concepts *MODIFIED DIVERGING DIAMOND INTERCHANGE*

сро




Intersection Options DILLON DAM ROAD RIGHT-IN/RIGHT-OUT

СРО



Intersection Options DILLON DAM ROAD

сро



Intersection Options DILLON DAM ROAD CONTINUOUS FLOW INTERSECTION

СРС

Project Schedule

Task	Nov	Dec	Jan	Feb
PLT Meetings	t		t	t
Traffic Counts		t		
TDF Memo			t	
EO Memo		t		
Ops Analysis				
Alternatives				
Design Survey				èè

CDO

