

Welcome to the

I-70 Floyd Hill To Veterans Memorial Tunnels

Public Meeting

June 12, 2018

5:00-5:30 p.m. Sign-in and Open House
5:30-6:00 p.m. Presentation, Questions, and Answers
6:00-7:00 p.m. Open House

Project staff can be identified by their name tags and are available to answer any questions.

Don't forget to stop by our comment station to write down your comments!



Project Background

I-70 Mountain Corridor Programmatic EIS* and ROD**

The ROD outlines the following improvements specific to the Floyd Hill area:

Six-lane component from Floyd Hill through the Veterans Memorial Tunnels including a bike trail and frontage roads from Idaho Springs to Hidden Valley and Hidden Valley to US 6

* Environmental Impact Statement ** Record of Decision Concept Development Process Floyd Hill Environmental Assessment (EA)

We are here

Three roadway concepts were recommended for further investigation through the Concept Development Process:

▲ Off Alignment

North Alignment

▲ South Alignment

Additionally, multiple interchange access concepts were considered for further investigation After further analysis of the concepts, the North Alignment moved forward with multiple options to be fully analyzed in the EA (see Preliminary Proposed Action Map Boards)



Context Sensitive Solutions Process

The I-70 Mountain Corridor Context Sensitive Solutions (CSS) process is a required part of every project on the I-70 Mountain Corridor. It includes establishment of a Project Leadership Team, a Technical Team, and Issue Task Forces as needed. It also includes the following six-step decision-making process:



Floyd Hill Project Stakeholders

Project Leadership Team (PLT)

Central City Clear Creek County Colorado Department of Transportation Consultant Team Federal Highway Administration Gilpin County I-70 Coalition City of Idaho Springs Town of Empire US Forest Service

Technical Team (TT)

	Central City	Colorado Parks and Wildlife
	City of Blackhawk	Consultant Team
ortation	City of Idaho Springs	Denver Regional Council of Governments
	Clear Creek Bikeway User Group	Federal Highway Administration
ı	Clear Creek County	Floyd Hill Community
	Clear Creek County Open Space	Gilpin County
	Clear Creek County School District/Board	I-70 Coalition
	Clear Creek Greenway Authority	Jefferson County
	Clear Creek Watershed Foundation	Law Enforcement and Emergency Services
	Colorado Department of Transportation	Trout Unlimited
	Colorado Motor Carriers Association	US Forest Service



Issue Task Force

Issue Task Forces (ITF) are multidisciplinary teams that include stakeholders and experts in the Core Values surrounding a single issue.

A Landscape Level Inventory of Valued Ecosystem Components (ALIVE)

A Memorandum of Understanding established a program of cooperation for the purpose of early and full implementation of corrective actions to solve roadway crossing problems and streamline the consultation process. The ALIVE ITF is convened during Tier 2 NEPA processes to address issues related to improving wildlife movement and reducing habitat fragmentation.



Section 106

A Programmatic Agreement developed principles and stipulations for complying with Section 106 of the National Historic Preservation Act in the I-70 Mountain Corridor. The Section 106 ITF is convened during Tier 2 NEPA processes to identify historic properties, determine effects on historic properties, and consult on measures to avoid, minimize, or mitigate any adverse effects.

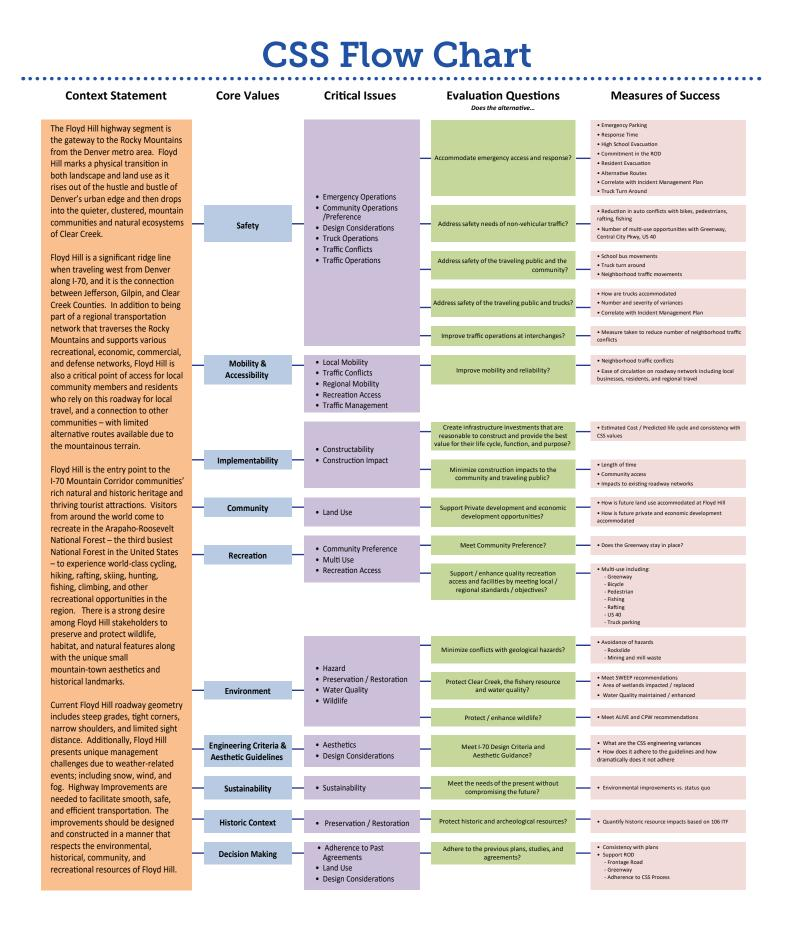


Stream and Wetland Ecological Enhancement Program (SWEEP)

A Memorandum of Understanding established a framework for cooperation and formed the foundation of mitigation for aquatic resource impacts during projects along the I-70 Mountain Corridor. The SWEEP ITF is convened during Tier 2 NEPA processes to address issues related to water quality, stream and riparian habitats, and aquatic life and, where applicable, identifies opportunities to improve stream conditions.





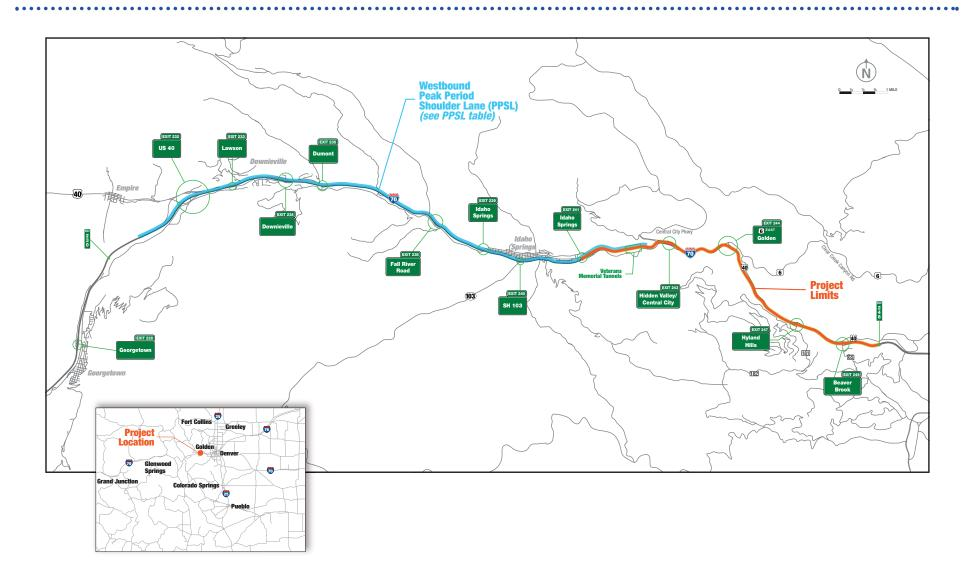


PUBLIC MEETING - JUNE 12, 2018

JUNE 12, 2018



Project Location





NEPA Process Overview

- ▲ A Tier 1 National Environmental Policy Act (NEPA) process was completed in 2011 for the I-70 Mountain Corridor from C-470 in Golden to Glenwood Springs. Tier 1 NEPA processes focus on strategies for an entire corridor to make broad policy decisions. The I-70 Mountain Corridor Tier 1 NEPA process made decisions on general location, mode, and capacity.
- ▲ A Tier 1 ROD was approved for the I-70 Mountain Corridor that provided a long-term vision for the 144-mile corridor that includes a program of transit, highway, safety, and other improvements to increase capacity, improve accessibility and mobility, and decrease congestion. This decision provided a framework for implementation of specific projects, which are then evaluated through Tier 2 NEPA processes.
- ▲ Tier 2 NEPA processes can then focus on analyzing project-specific impacts and issues since the broad decisions are made at the Tier 1 level. The Floyd Hill to Veterans Memorial Tunnels project is currently being evaluated through a Tier 2 NEPA process (EA).





Project's Purpose

The purpose of the project is to improve travel time reliability, safety, and mobility, and address the deficient infrastructure on westbound I-70 through the Floyd Hill area of the I-70 Mountain Corridor. The project advances improvements on the I-70 Mountain Corridor that were identified in the 2011 I-70 Mountain Corridor ROD.

An additional purpose to the project is to address tight horizontal curves on eastbound I-70 causing safety concerns.

This project also addresses two improvements included in the ROD from US 6 to Hidden Valley and Hidden Valley to Idaho Springs. The purpose of these improvements is to improve multimodal connectivity and to provide an alternate route parallel to the interstate mainline in case of emergency or severe weather conditions.

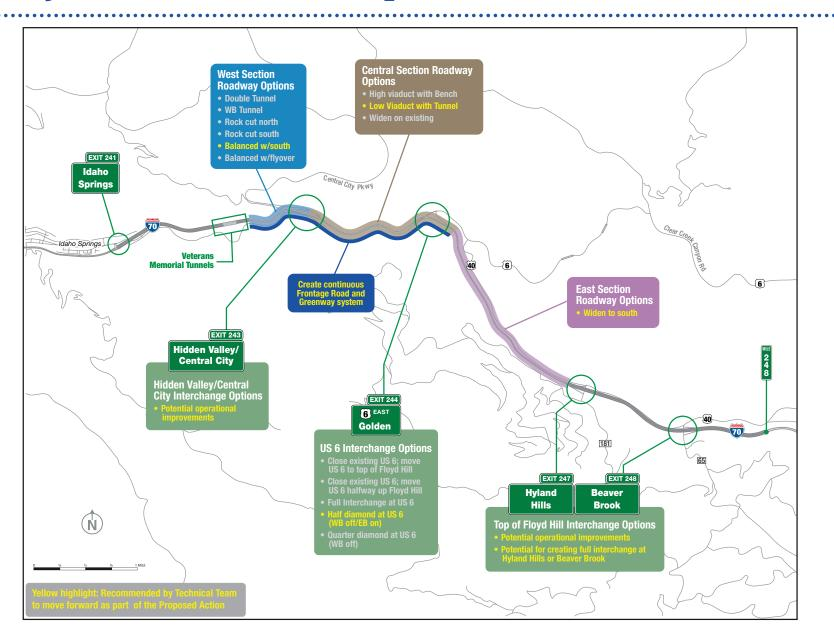
Project's Needs

- ▲ High traffic volumes and limited capacity on I-70 in the westbound direction which affects regional and local mobility and accessibility
- Unreliable travel times and frequent delays due to traffic congestion on I-70 in the westbound direction
- Occasional severe weather conditions causing closures on the interstate which results in congestion, mobility, and local accessibility challenges
- Safety concerns due to congestion, substandard geometry with tight curves, and steep grades
- ▲ Aging and deficient infrastructure
- Insufficient infrastructure for pedestrian and bicycle users between US 6 and Idaho Springs
- ▲ Lack of road redundancy and parallel routes between US 6 and Idaho Springs which hinders emergency response times in case of emergencies



Major Elements of Proposed Action Considered

.





Top of Floyd Hill



egend
Proposed Roadway
Advanced Guideway System (AGS) underground, not pictured
(not part of this project)

UBLIC MEETING - JUNE 12, 2018



East Section: Widen to South



North

Legend Proposed Roadway Advanced Guideway System (AGS) (not part of this project)

PUBLIC MEETING - JUNE 12, 2011



Central Section: Low Viaduct with Tunnel





West Section: Balanced with South







Legend
Proposed Roadway
Frontage Road
Greenway
Advanced Guideway System (AGS) (not part of this project)



PUBLIC MEETING - JUNE 12, 2011



Resources Being Evaluated

The following resources will be evaluated as part of the EA:



Water Resources



Air Quality & Traffic Noise



Archaeological & Historic Resources



Land Use & Park Land



Social & Community Impacts



Section 4(f) & Section 6(f)



Vegetation & Wildlife



Threatened & Endangered Species



Indirect & Cumulative Impacts



Hazardous

Materials



Transportation/ Multimodal



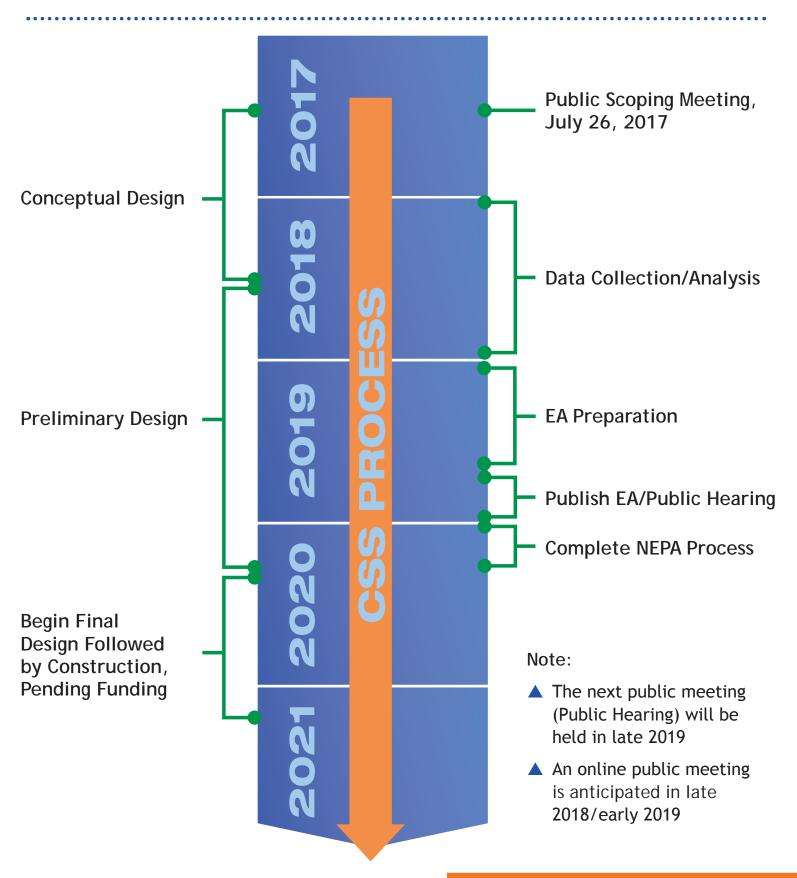
Geological & Paleontological Resources

There will be a public review period with a public hearing once the EA is completed.

Please fill out a comment form if you have any concerns that should be considered during the resource evaluation process.



Project Schedule





Stay Involved



Subscribe to email list: bit.ly/FloydHill



Leave a voicemail: 303-512-4408



Send an email: cdot_floydhillproject@state.co.us



Send a letter: 425A Corporate Circle Golden, CO 80401 Attn: Floyd Hill Project Team

Or simply stop by the comment station to write down your comments!

