

Welcome

I-70 Floyd Hill Project Public Meeting

This evening we want you to walk away with a better understanding of these three points:

This project is sorely needed to address congestion, improve safety and update aging infrastructure.

There will be some short-term closures of I-70 for safety critical work, but the highway won't shut down for long periods of time and you'll be able to get to where you need to go.

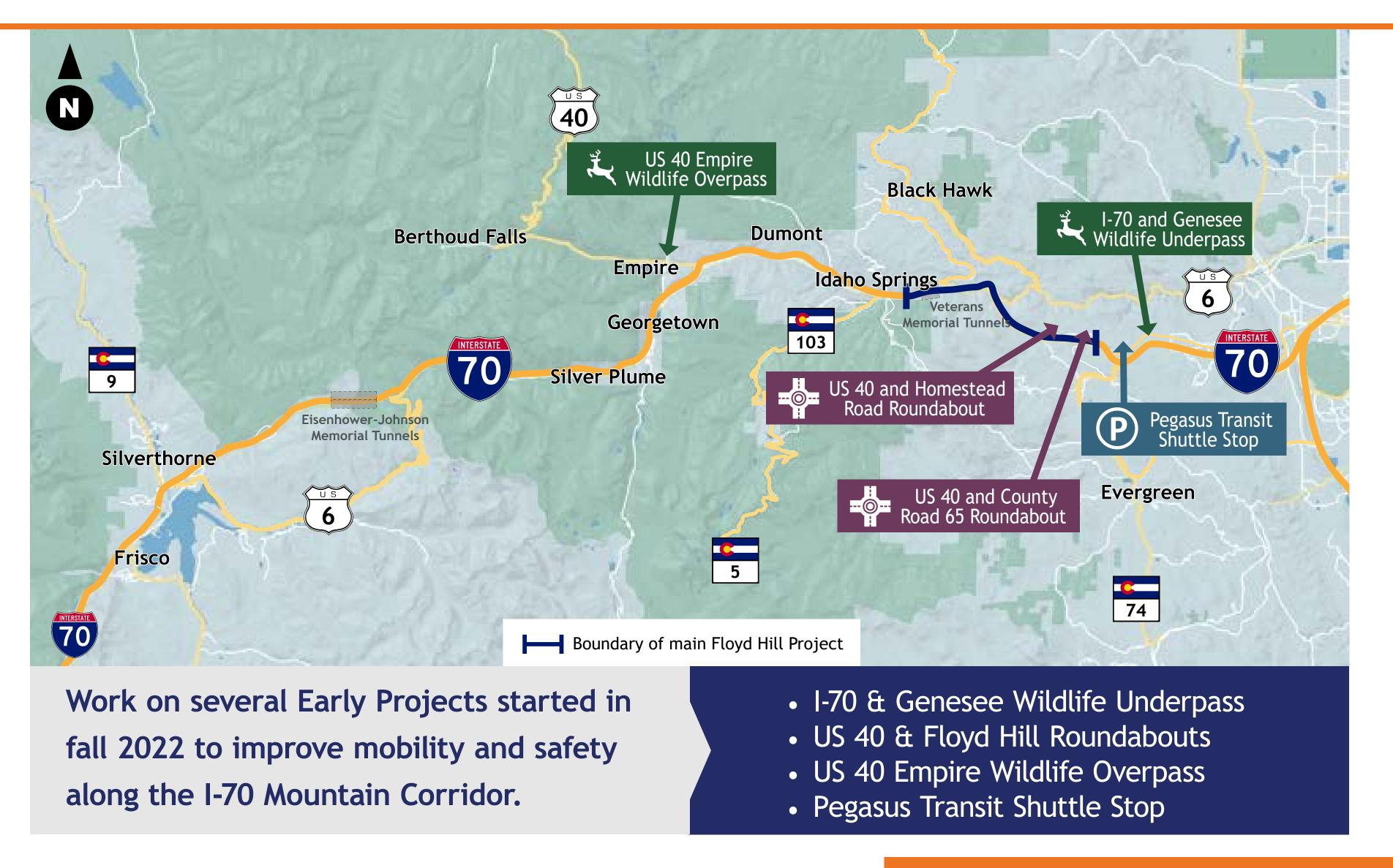


Many individuals and organizations have been involved in helping CDOT plan this project, improve travel time reliability.



Floyd Hill Project

Early Projects Summary





Need for This Project

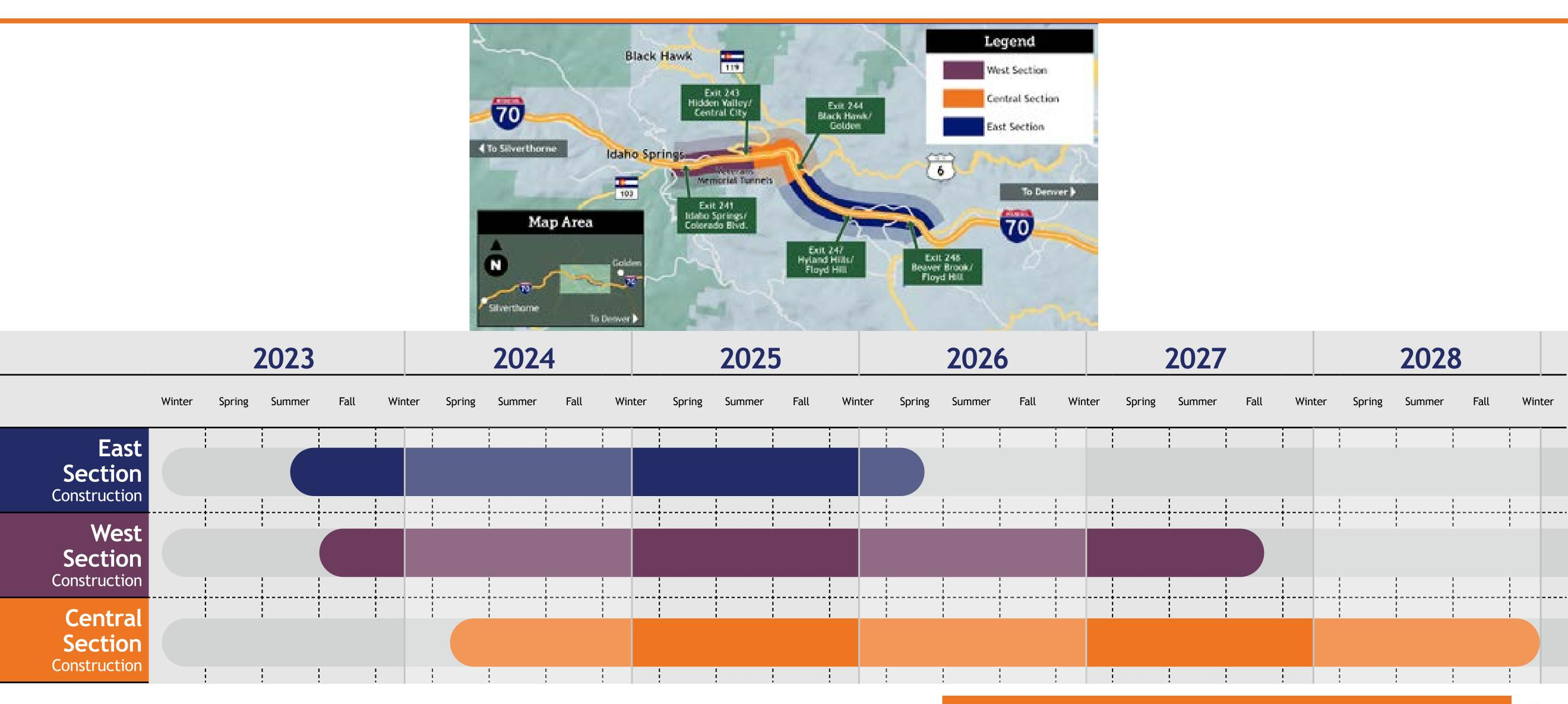
This project will:

- Address congestion on I-70 at Floyd Hill to improve travel time reliability.
- Rebuild bridges due to age, wear and tear and heavy usage.
- Build a frontage road between US 6 and the Hidden Valley/Central City Parkway interchange and straighten curves on I-70 to improve safety.

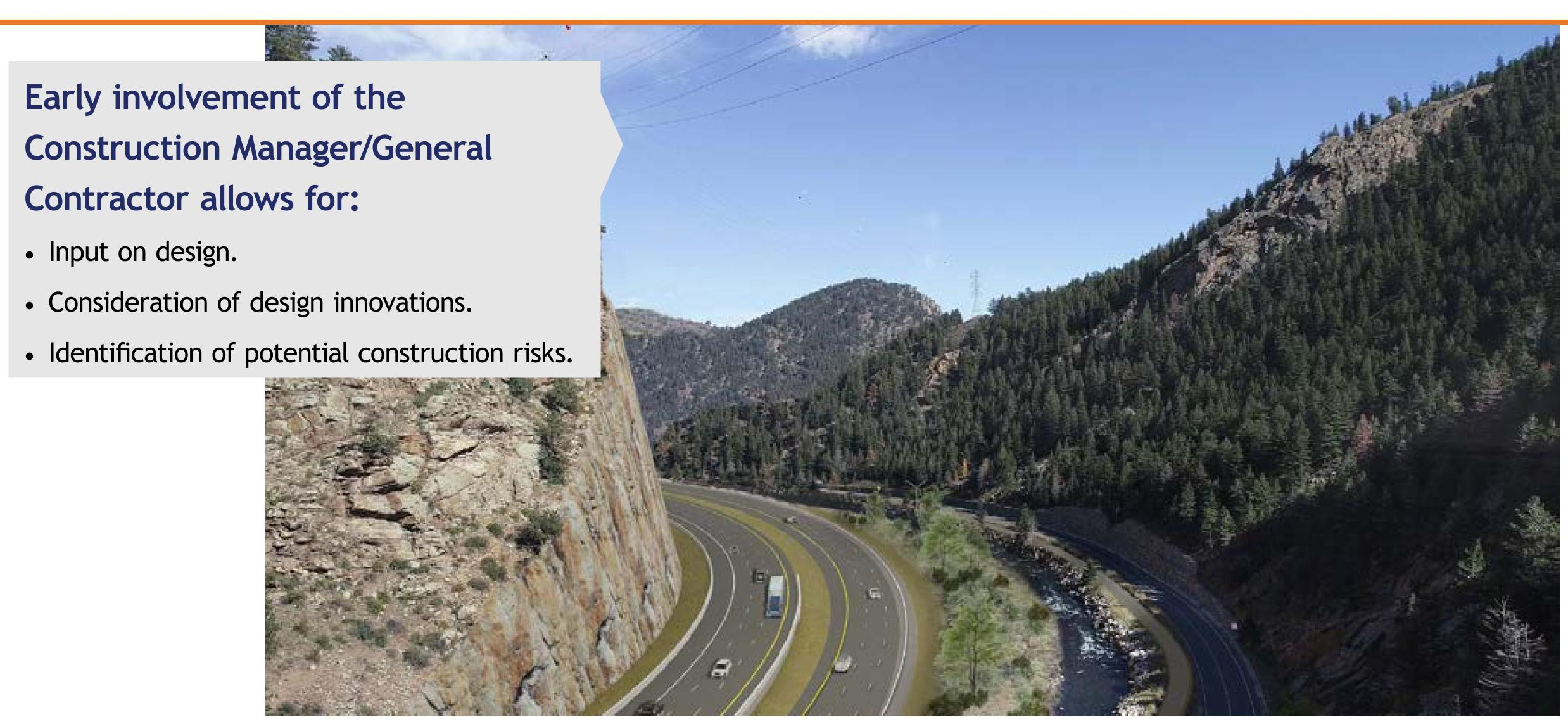




Floyd Hill Construction Timeline










Project Improvements

This project includes:

- Adding a third westbound travel lane in this two-lane bottleneck of I-70. This new lane will be a full-time tolled Express Lane.
- Constructing a frontage road between US 6 and the Hidden Valley/ Central City Parkway interchange.
- Adding an extended on-ramp from US 6 to eastbound I-70, giving trucks room to merge.
- Improving the Clear Creek Greenway trail.
- Implementing environmental mitigations to enhance safe wildlife movements, air and water quality, stream conditions and recreation.










Environmental Construction Mitigations

Mitigation commitments to minimize the project's impact on the surrounding environment include:

- Minimizing dust.
- Protecting sensitive water resources.
- Installing air quality monitors.
- Minimizing rockfall potential.






General Traffic Impacts

During construction, motorists can expect:

- Occasional traffic holds during rock blasting and rock scaling operations.
- Overnight lane closures.
- Temporary lane shifts.
- Periodic, temporary on- and off-ramp closures.
- Periodic, overnight detours in the I-70/US 6 interchange and shortterm closures of I-70 for safety critical work.
- Temporary closures of the Clear Creek Greenway trail.










CDOT Safety Efforts

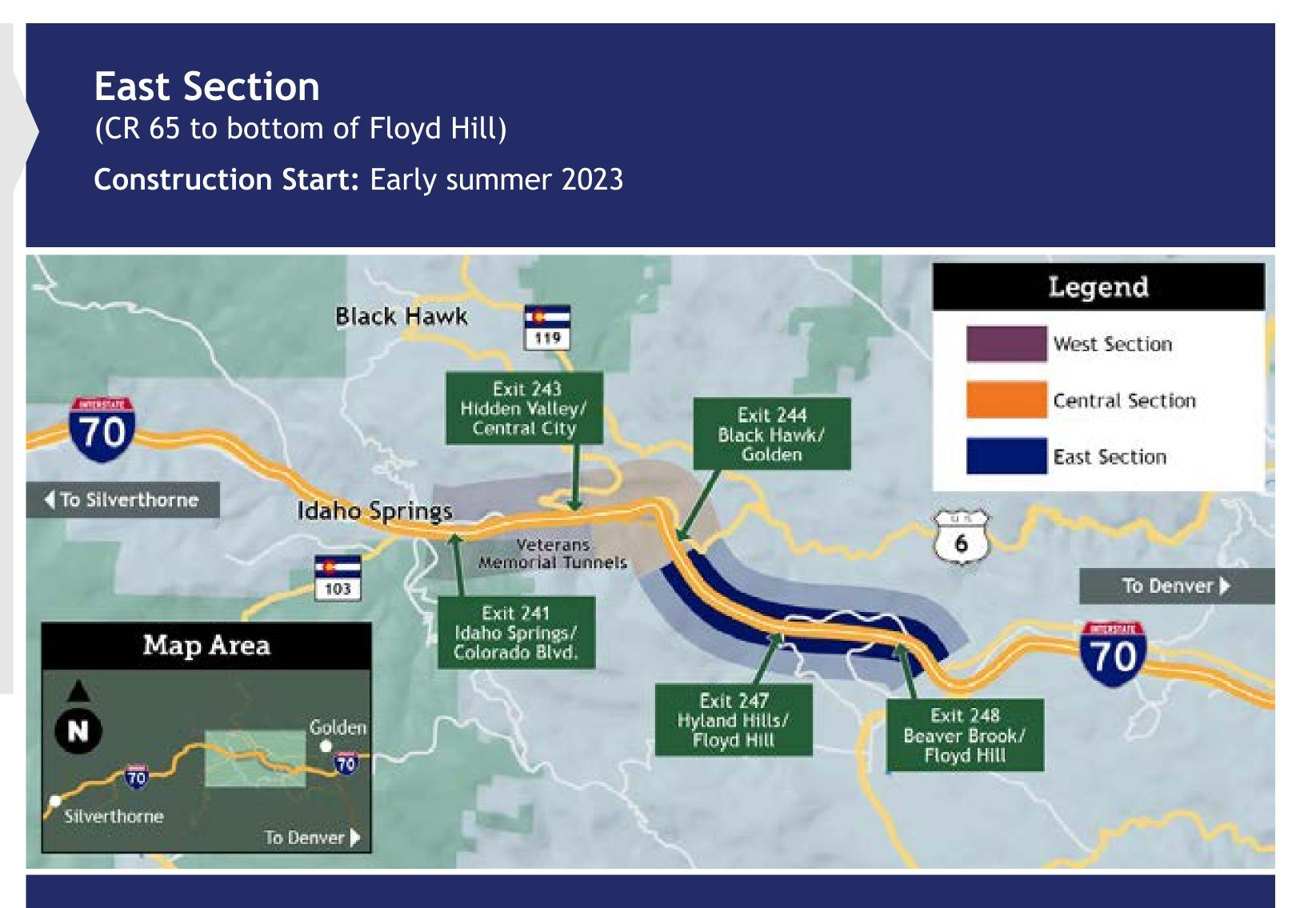


- Emergency pull off areas.
- Traffic stops during rock blasting/ scaling.
- Construction activities behind barriers.
- Reduced speed limits.
- Coordination with emergency response agencies.
- Notifications to recreation groups to maintain safe access to Clear Creek.



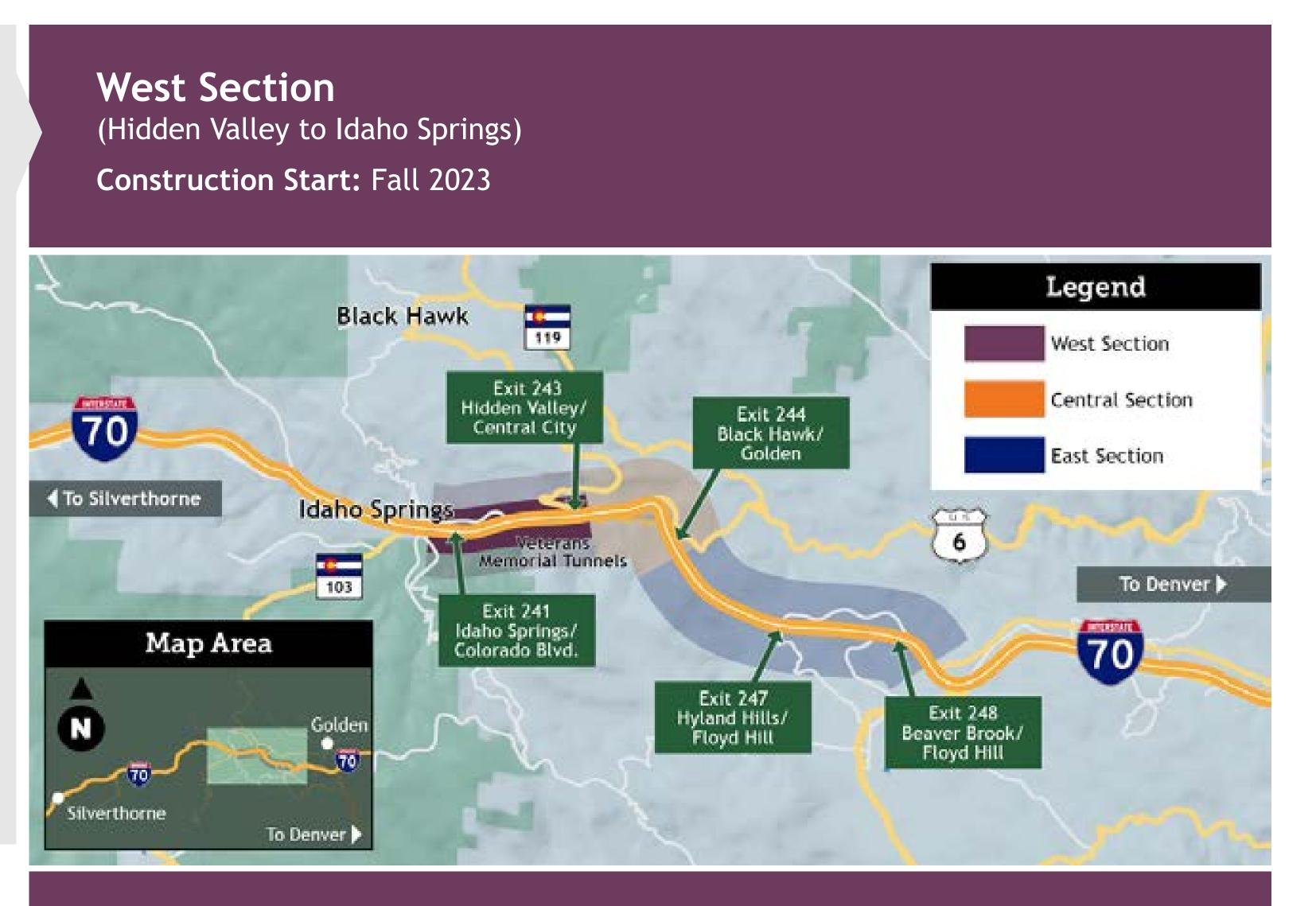
Overview:

- Improve operations by adding an extended on-ramp from US 6 to eastbound I-70, giving trucks room to merge.
- Improve drainage and add water quality features.
- Build a third travel lane on westbound I-70 that will operate as a full-time, tolled Express Lane from the top of Floyd Hill to the Veterans Memorial Tunnels.
- Install wildlife fencing between Hyland Hills/Floyd Hill (Exit 247) and Soda Creek Road (east of Exit 248).



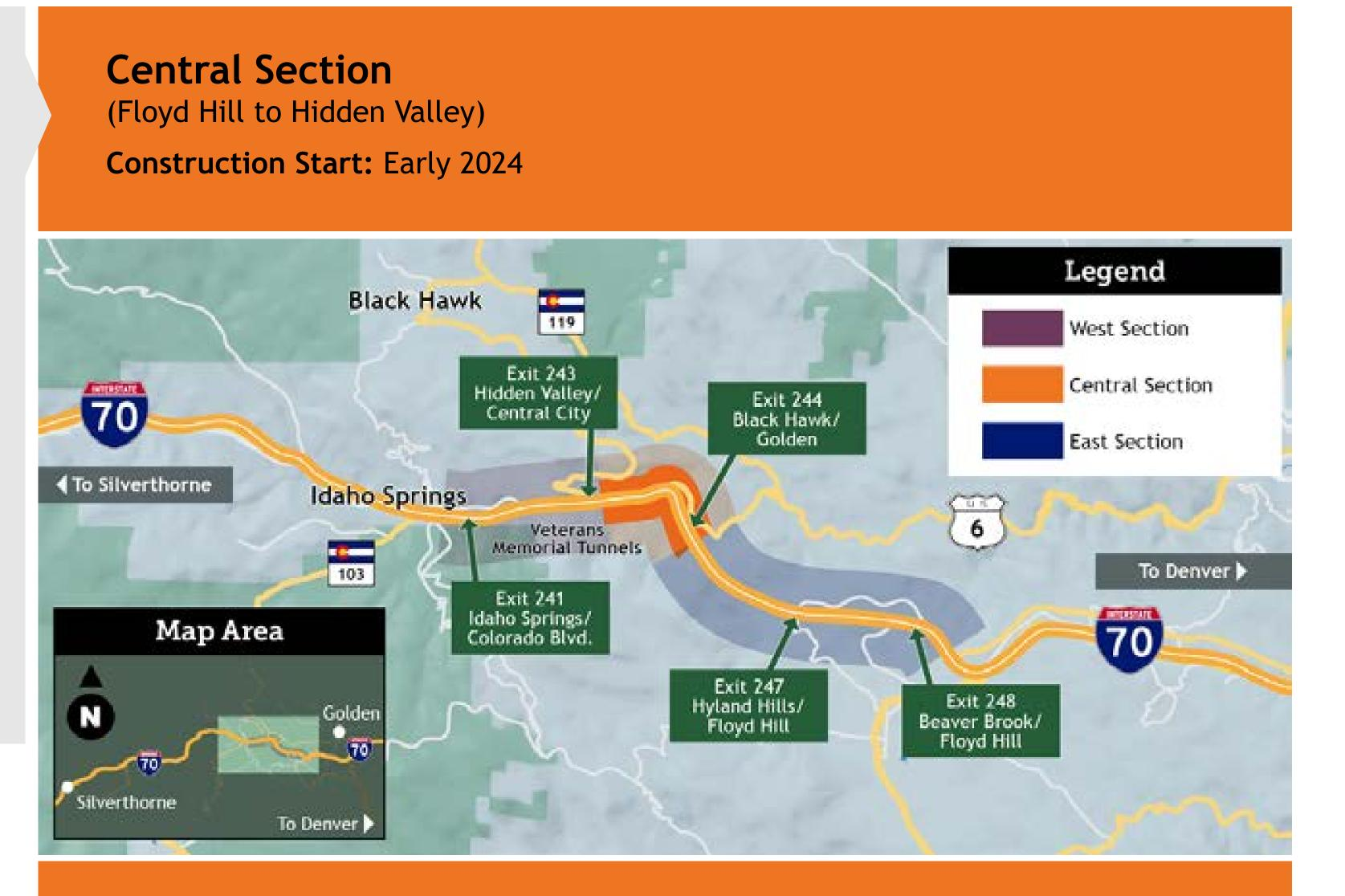
Overview:

- Straighten I-70 curves to improve safety and achieve a 55 MPH design speed.
- Rebuild the bridges over Clear Creek, just west of Hidden Valley.
- Resurface/reconstruct the Clear Creek Greenway trail from the Hidden Valley interchange to the Veterans Memorial Tunnels.
- Install a noise wall east of Idaho Springs at Idaho Springs/Colorado Blvd. (Exit 241).
- Avoids impacts to County Road 314, which will remain open during construction.



Overview:

- Complete construction of the westbound I-70 Express Lane.
- Elevate I-70 above Clear Creek Canyon.
- Straighten curves on I-70 to improve safety and achieve a 55 MPH design speed.
- Construct a new on-ramp to eastbound I-70 from the bottom of Floyd Hill/US 6, which will connect to the new eastbound I-70 extended on-ramp for heavy commercial or slow-moving vehicles.
- Reconstruct the Clear Creek Greenway trail from the bottom of Floyd Hill to County Road 314.





Explore Better Travel Options

Make your trip along the I-70 mountain corridor easier:

- Carpool using TreadShare.
 Download the app and pair with a rider or driver to share the trip.
- Use regional transit. Take Bustang, Snowstang, Outrider or Pegasus along I-70 and use local transit options to get around.
- Change your peak travel time. Use the Gol70.com travel forecast to plan your trip and avoid traffic.







Follow @goi70_co on Instagram or Gol70.com on Facebook to learn more!



Stay Informed



Sign up for text messaging service:

Text floydhill to 21000





Visit the project website:

codot.gov/projects/i70floydhill





Leave a voicemail:

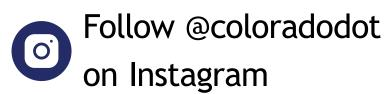
720-994-2368 (CDOT)



Check **COtrip.org** for real-time lane closures and traffic impacts.



For statewide transportation information:







Please visit the boards to meet with project staff and ask questions!

