



Figure 4-32. Rail with IMC Alternative Visual Simulation
View Looking Southwest over Georgetown Colorado




Tier 1 Draft PEIS, December 2004

Page 4-66

Back to Table of Contents










Figure 4-34. Rail with IMC Alternative Visual Simulation
View Looking Northwest over Idaho Springs

Chapter 4. Cumulative Impacts Analysis












Figure 4-35. Advanced Guideway System Alternative Visual Simulation
View Looking Northwest over Idaho Springs

Page 4-68






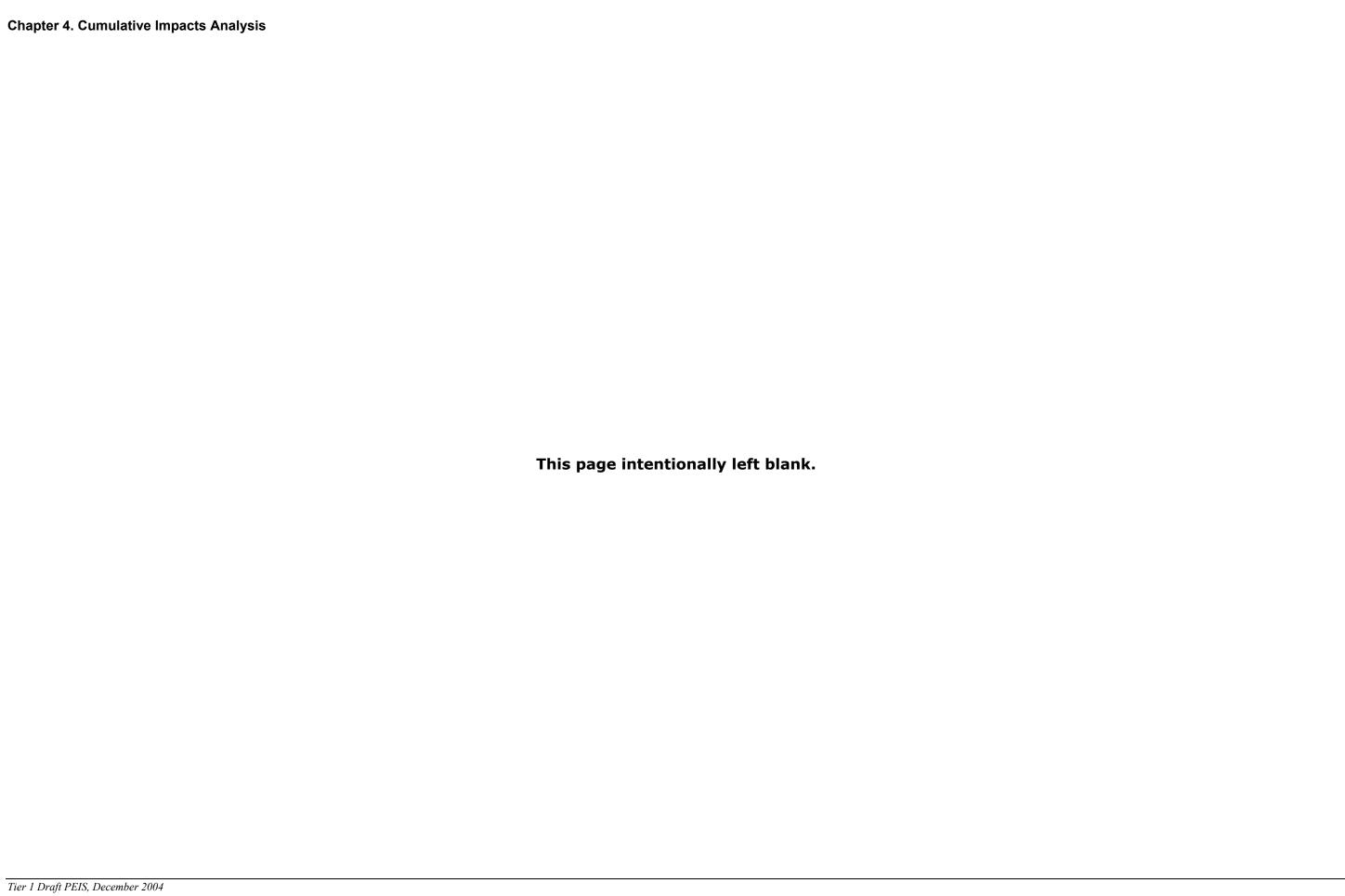


Figure 4-36. Six-Lane Highway Alternative Visual Simulation
View Looking Northwest over Idaho Springs



Page 4-70