
# I-70 MOUNTAIN CORRIDOR WORKSHOP FOR VISUAL AND AESTHETIC GUIDANCE





#### I-70 MOUNTAIN CORRIDOR, CSS PROCESS



- FOCUS OF THE WORKSHOP.
- WHAT WILL THE AESTHETICS GUIDANCE SECTION ADDRESS?
- EXPECTED RESULT FROM PARTICIPANTS.
- PREVIOUS WORKSHOPS AND ESTABLISHMENT OF CORE VALUES.





- LIVING WEB-BASED CSS GUIDANCE CREATED WITH THE WORKING GROUPS.
- AESTHETIC GUIDANCE EFFORT OVER THE NEXT 6 MONTHS.
- OVERVIEW OF WHAT WILL BE ADDRESSED.





### OCTOBER 2008 WORKSHOP





#### I-70 MOUNTAIN CORRIDOR, CSS PROCESS

1-70 Nountain Corridor CSS Partnerships Powered by Context

**AESTHETICS**, INSPIRED BY THE SURROUNDINGS, WILL PROTECT SCENIC INTEGRITY AND INCORPORATE THE CONTEXT OF PLACE. TIMELESS DESIGN CONTINUES THE CORRIDOR'S LEGACY.

THIS IS WHAT WE HEARD:

- WHEN THE ENTIRE I-70 MOUNTAIN CORRIDOR IS CONSIDERED, AESTHETICS APPLY THROUGHOUT.
- IT IS AN OBJECTIVE TO UNIFY AND CONSISTENTLY MANAGE TO AVOID PIECE MEAL DESIGN IMPLEMENTATION OVER THE NEXT THIRTY YEARS.
- CALL OUT THE SPECIAL AND UNIQUE CHARACTER WITHIN THE TOTAL CORRIDOR.



ENTIRE CORRIDOR VISION

I-70 MOUNTAIN CORRIDOR, CSS PROCESS

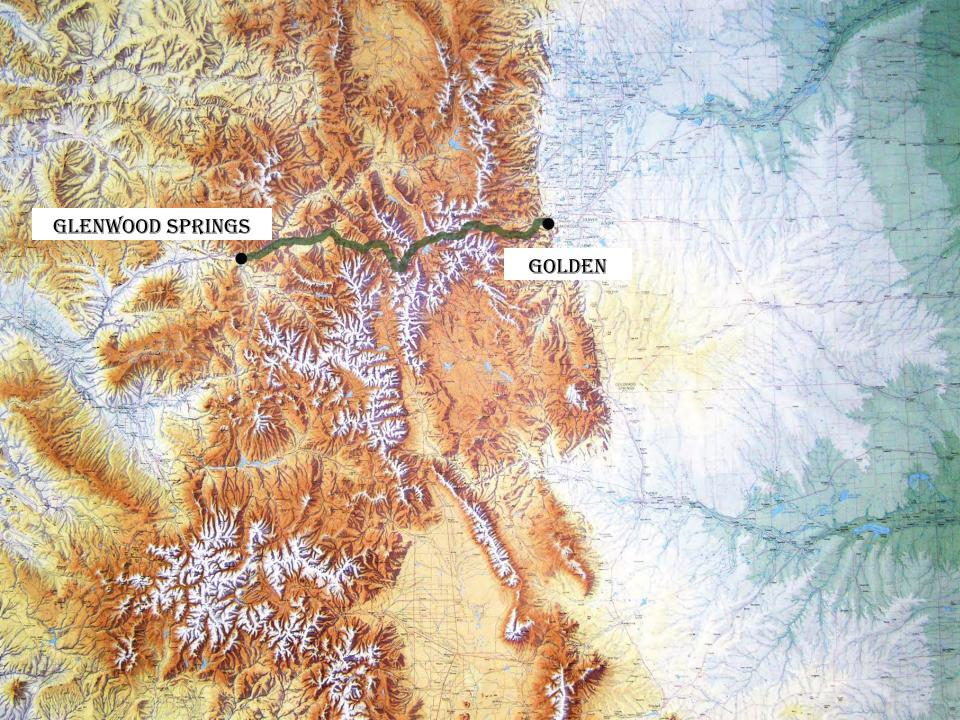


- CONNECT TO THE SETTING, HARMONIZE WITH THE SURROUNDINGS AND BE A LIGHT TOUCH ON THE LAND, SUBSERVIENT TO THE LANDSCAPE.
- REFLECT I-70 AS A MAJOR REGIONAL AND NATIONAL TRANSPORTATION CORRIDOR. CELEBRATE CROSSING THE ROCKY MOUNTAINS WITH A HIGH COUNTRY EXPERIENCE.
- RESPECT URBAN, RURAL AND NATURAL SETTINGS.
- DRAW UPON AND REGENERATE THE CONTEXT OF PLACE.

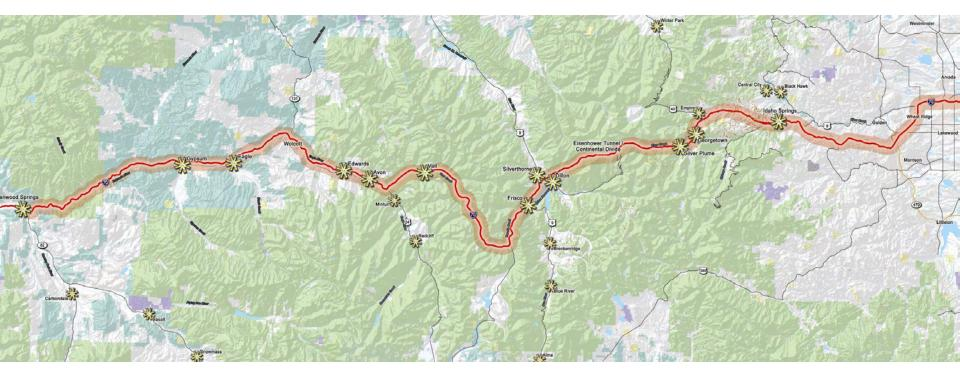


- AESTHETIC TREATMENTS SHALL:
  - SUPPORT SAFETY AND MOBILITY. "ENJOY THE JOURNEY WITHOUT UNEXPECTED DESIGN."
  - SUPPORT COMMUNITIES AND REGIONAL DESTINATIONS BY PROVIDING DIRECT AND SUBLIMINAL MESSAGING FOR GATEWAYS, CONNECTIONS, ACCESS AND IDENTIFICATION.
  - MAINTAIN A SENSE OF THE GREATER WHOLE.
  - RESPECT THE CURRENT TIME AND PLACE.
  - INTEGRATE WITH FUNCTIONAL ELEMENTS.
  - BORROW MATERIALS FROM THE LANDSCAPE.
  - SHOWCASE KEY VIEWS WHILE BUFFERING INCONSISTENT VIEWS.



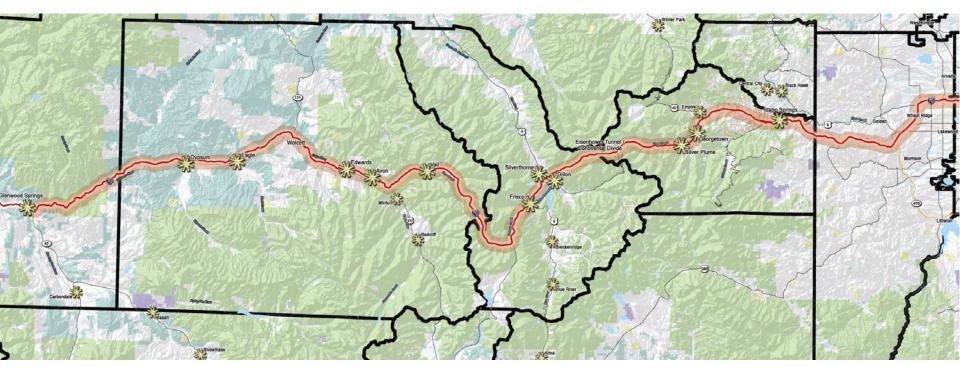



### I-70 MOUNTAIN CORRIDOR



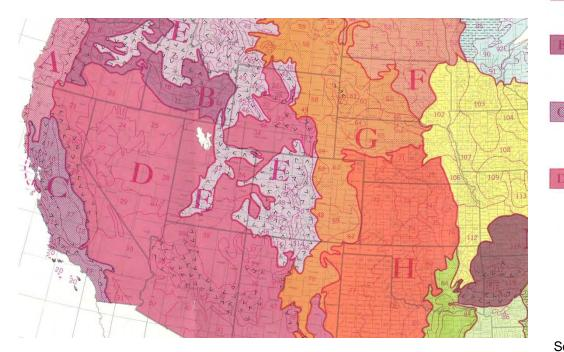


### I-70 MOUNTAIN CORRIDOR





# LANDSCAPE TYPE, SETTLEMENT PATTERN, CULTURAL AND VISUAL CHARACTERISTICS DEFINE THE SEGMENTS.







### DESIGN SEGMENTS


#### I-70 MOUNTAIN CORRIDOR, CSS PROCESS



Partnerships Powered by Contex

-70 Mountain Corridor

### HISTORIC SETTLEMENT PATTERNS





#### I-70 MOUNTAIN CORRIDOR, CSS PROCESS



### HISTORIC SETTLEMENT PATTERNS










### SETTLEMENT P&TTERNS





#### I-70 MOUNTAIN CORRIDOR, CSS PROCESS



### LIFE ZONES



ALPINE



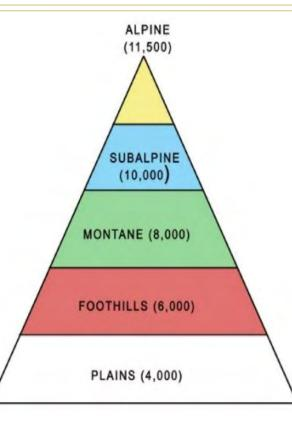
SUBALPINE



### MONTANE



#### I-70 MOUNTAIN CORRIDOR, CSS PROCESS





### RIPARIAN



### FOOTHILLS



PLAINS



### I-70 MOUNTAIN CORRIDOR





1-70 Mountain Corridor CSS Partnerships Powered by Context

# WESTSLOPE CANYONS AND PLATEAU DESIGN SEGMENT

• FROM GLENWOOD SPRINGS TO AVON





WESTSLOPE CANYONS AND PLATEAU DESIGN SEGMENT

I-70 MOUNTAIN CORRIDOR, CSS PROCESS




- HIGH DESERT PLATEAUS AND CANYON.
- COLORADO RIVER.
- TRADITIONALLY SETTLED AS RANCHING.
- LONG TERM COMMUNITIES.
- ARID LANDSCAPE.
- SAGEBRUSH AND PINYON/JUNIPER PLANT COMMUNITIES.



WESTSLOPE CANYONS AND PLATEAU DESIGN SEGMENT

I-70 MOUNTAIN CORRIDOR, CSS PROCESS







WESTSLOPE CANYONS AND PLATEAU DESIGN SEGMENT

I-70 MOUNTAIN CORRIDOR, CSS PROCESS



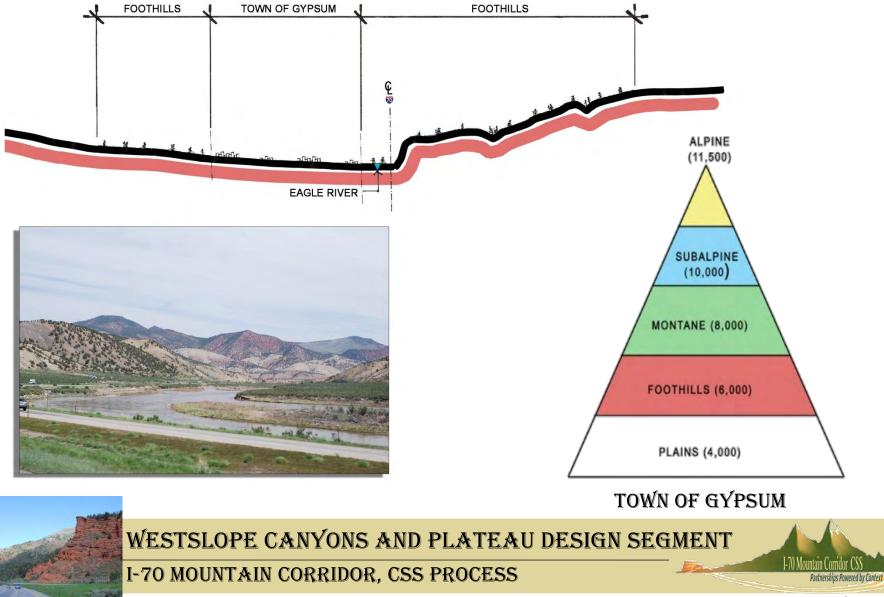


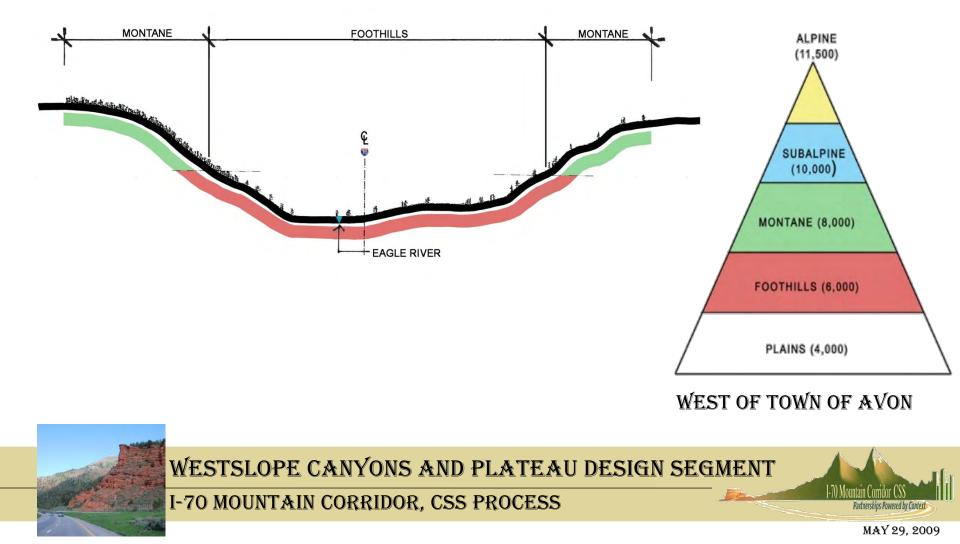


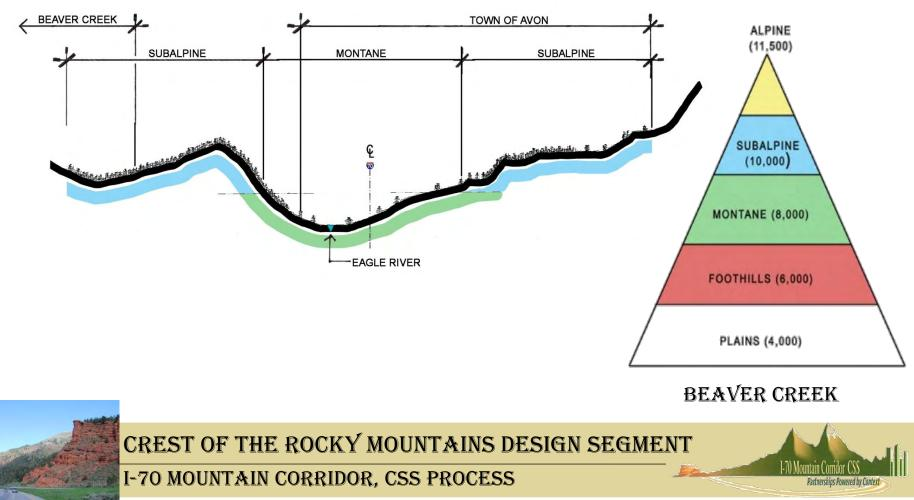
WESTSLOPE CANYONS AND PLATEAU DESIGN SEGMENT

I-70 MOUNTAIN CORRIDOR, CSS PROCESS









## SPECIAL SEGMENT WITHIN GLENWOOD CANYON

- A FOUR LANE HIGHWAY ELEVATED ON BRIDGES AND STRUCTURES.
- UNIFORM DESIGN &PPLIED TO HIGHWAY.
- RECREATIONAL USE INTEGRATED.
- RE-CONSTRUCTED LANDSCAPE OF ROCK, TALUS, AND NATIVE PLANTS.



GLENWOOD CANYON

I-70 MOUNTAIN CORRIDOR, CSS PROCESS







GLENWOOD CANYON

#### I-70 MOUNTAIN CORRIDOR, CSS PROCESS

