Interstate 70

Roads

Creeks

Trails

--- Vail Recreation Trail

Potential Wetlands

I-70 Vail Pass Historic District

Mileposts

(184)

Environmental Resources

Winter Tracks Observed

Tracks Observed

Wildlife Cameras

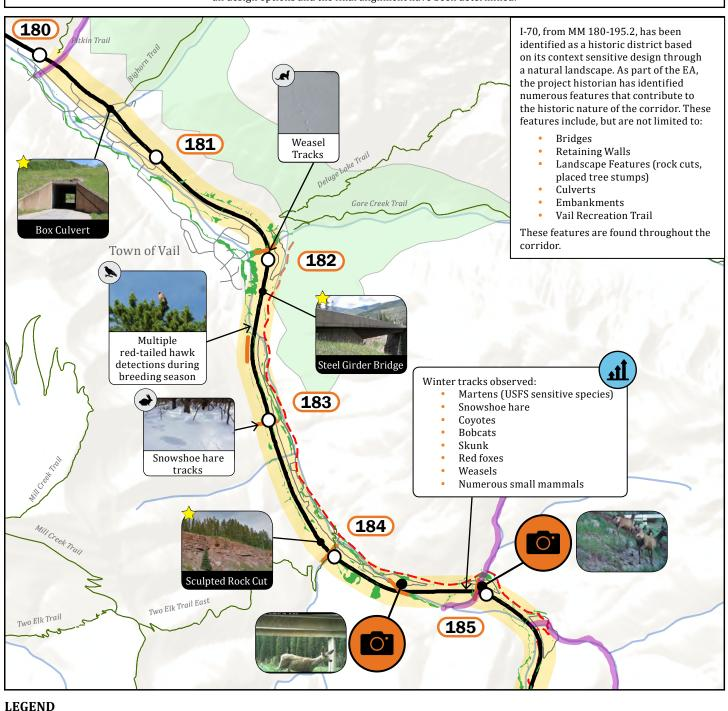
Highest Number of Wildlife

Field surveys for wildlife, wetlands, and historic resources were conducted during the summer and fall of 2018.

The map below depicts the results of this field work. Wetland boundaries were surveyed based on vegetation and hydrology; soils were not analyzed but will be confirmed prior to permitting and construction.

Selected wildlife information regarding camera locations/observations, lynx prey (snowshoe hare, squirrel) and other animal tracks, and other wildlife sightings are indicated on the map. Lynx are a threatened species in Colorado and the study area is within the Vail Pass Lynx Linkage Area, as identified by the US Forest Service. Surveying their primary prey in the corridor helps the wildlife experts determine/confirm the presence of suitable lynx habitat.

Historic resources, including the I-70 Vail Pass Historic District, have been surveyed and will be analyzed for impacts once all design options and the final alignment have been determined.



Lakes

Elk Winter Range

Contributing Feature

Native Cutthroat Areas

Example of Historic District

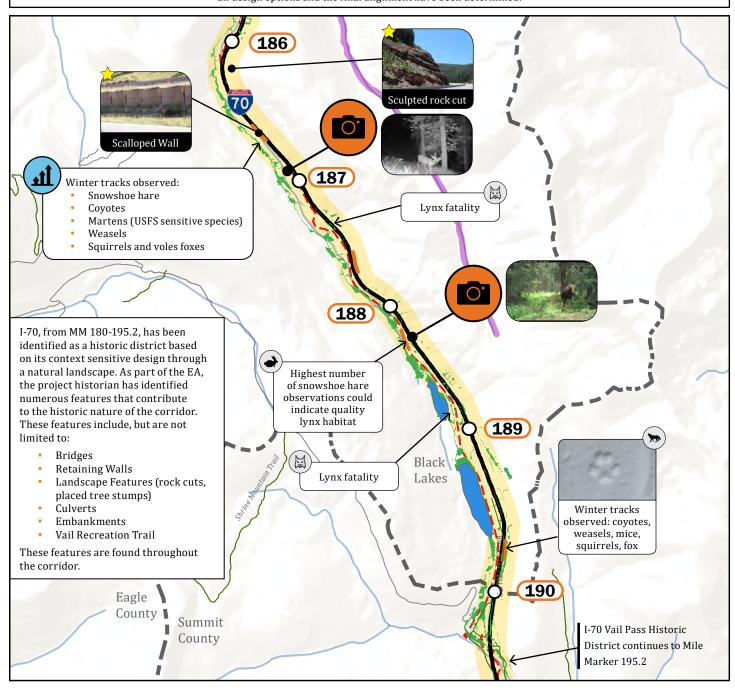
Environmental Resources

Field surveys for wildlife, wetlands, and historic resources were conducted during the summer and fall of 2018.

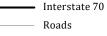
The map below depicts the results of this field work. Wetland boundaries were surveyed based on vegetation and hydrology; soils were not analyzed but will be confirmed prior to permitting and construction.

Selected wildlife information regarding camera locations/observations, lynx prey (snowshoe hare, squirrel) and other animal tracks, and other wildlife sightings are indicated on the map. Lynx are a threatened species in Colorado and the study area is within the Vail Pass Lynx Linkage Area, as identified by the US Forest Service. Surveying their primary prey in the corridor helps the wildlife experts determine/confirm the presence of suitable lynx habitat.

Historic resources, including the I-70 Vail Pass Historic District, have been surveyed and will be analyzed for impacts once all design options and the final alignment have been determined.



LEGEND









Native Cutthroat Areas

