

I-70 Mountain Corridor CSS Partnerships Powered by Context

Areas of Special Attention are locations or stretches along the I-70 Mountain Corridor that have been identified with multiple or unique issues. These areas were identified by stakeholders during the Aesthetic Working Group.

Addressing the various issues and integrating them into design solutions require further understanding of stakeholder concerns, the issues, and some of the suggested solutions. For each Area of Special Attention, these concerns, issues, and suggested solutions (when available) have been recorded and provided in a report.



WHY IDAHO SPRINGS IS AN AREA OF SPECIAL ATTENTION

- *Historic mining community*
- Proximity to Clear Creek
- Narrow canyon
- Mine waste
- Interchange improvements needed
- Potential AGS with station
- Potential I-70 improvements

How To Use This Report

The intent of this report is to provide planners and designers of the I-70 Mountain Corridor a record of the discussions focused on the Idaho Springs Area. To that end, this report includes the concerns expressed by all stakeholders: citizens, business owners, property owners, organizations, and agencies. This report also includes a description of the area, the goals and objectives for the area, relevant plans that must be reviewed, and the process for moving forward.

The Idaho Springs Area has completed an in-depth planning effort and, therefore, this report includes the design principles and guidelines to be used, engineering design criteria, and specific concepts to be included in future evaluations of Idaho Springs.

For all studies along the I-70 Mountain Corridor, a primary source of information must be the Programmatic Environmental Impact Statement (PEIS). The Idaho Springs Area includes the PEIS elements of the Advanced Guideway System (AGS) and planned highway improvements. Further, the Idaho Springs Area has historic resources protected by the 106 Programmatic Agreement, is in close proximity to Clear Creek which is addressed in the Stream and Wetland Ecological Enhancement Program (SWEEP) Memorandum of Understanding, and is adjacent to A Landscape

Level of Integrated Valued Ecosystems (ALIVE) Memorandum of Understanding Linkage Interference Zone. These agreements can be found on the I-70 Mountain Corridor CSS website in Corridor Guidance.

MOUNTAIN MINERAL BELT

MAY 2010

Idaho Springs Information

How this Report Was Developed

The community of Idaho Springs approached CDOT to work collaboratively on creating a shared vision for transportation through Idaho Springs. In addition, Idaho Springs was identified as an Area of Special Attention by the I-70 Mountain Corridor CSS Aesthetic Working Group. To achieve the community's and CDOT's need to plan for this section of the I-70 Mountain Corridor, Idaho Springs and CDOT worked together to hold a Visioning Workshop. A Project Leadership Team (PLT), made up of the following members, developed an approach to defining the future vision for transportation in Idaho Springs:

- Dan Ebert, Idaho Springs Business Owner
- Peter Kozinski, Colorado Department of Transportation
- Mary Jane Loevlie, Member of the I-70 Mountain Corridor Collaborative Effort
- Bill Macy, Former Mayor
- Jack Morgan, Mayor
- Kevin O'Malley, Clear Creek County Commissioner
- Cindy Olson, Former Mayor
- The Authors of the Context Sensitive Solutions Guidance

The PLT met three times to clarify the desired outcomes and plan the logistics for the visioning workshop. The PLT acknowledged that changes will be made along the I-70 Mountain Corridor in the future and that it is important for Idaho Springs to develop a preferred vision for how the improvements should interface with the town. The visioning process is intended to build a partnership between CDOT and the Idaho Springs community, and coordinate with I-70 Mountain Corridor PEIS and Consensus Recommendation.

The visioning workshop was held on October 13-14, 2009 in Idaho Springs at the Elks Club. The workshop was structured to engage a broad community representation and meet the following goals:


- Capture community values and a vision to guide the future transportation system in Idaho Springs
- Develop and document strategies, approaches, and concepts that can be advanced into feasibility studies, preliminary design, or Tier 2 environmental documents so that the local planning studies are completed in advance of any corridor wide changes.

During the workshop, participants reviewed an historic timeline that captured the history of Idaho Springs from its founding to present day; discussed global, regional and local trends that will impact the future; identified those things that make Idaho

Springs unique on the corridor and are valued by the community; and considered four different scenarios to test what they liked and did not like about different alignments and treatments of I-70, AGS, Clear Creek, and community related transportation elements. From this discussion, the participants were able to articulate the community values that should drive future solutions and some initial steps to begin moving toward a preferred future. The remainder of this report is based on the outcomes of the workshop. The notes and comments captured during the visioning workshop are included in the appendix.

Area Limits and Description

The city limits of Idaho Springs are west of Interchange 239 to east of Hidden Valley (approximately mile marker 239 to mile marker 243). The Idaho Springs development is generally bounded by the Twin Tunnels on the east and the interchange at the west end of Idaho Springs. These limits (mile marker 239 to mile marker 242) were used to focus the discussion on the existing town; however, some scenarios and potential solutions were considered as far east as the Hidden Valley (mile marker 243).



Idaho Springs Context

Established in 1859, Idaho Springs is the first historic mining town west of Denver on I-70, there are several important contextual features and places that add to the unique character including the Charlie Tayler Waterwheel, the Argo Mill and Newhouse Tunnel, National Historic Commercial District, plus over a dozen buildings and homes that have National Register status. Proximity to Clear Creek, local businesses, and State Highway 103, which is a National Scenic and Historic byway, add to the context. The byway begins in town at the junction of US 40 and Miner Street and goes to the top of Mount Evans.

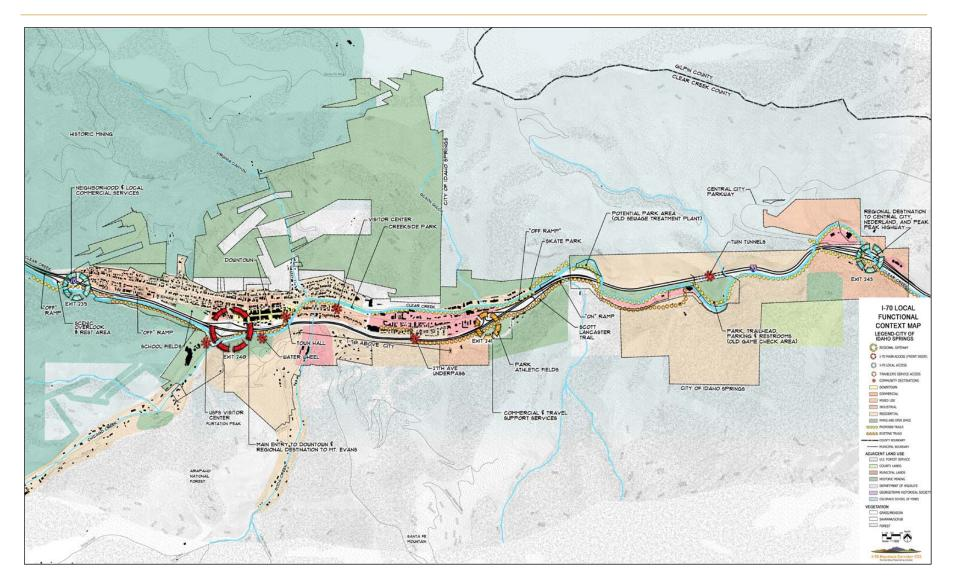
Located in a narrow valley, I-70 through Idaho Springs was one of the first sections of I-70 constructed. Built in the late 1950's, before national interstate standards, the National Environmental Policy Act (NEPA), or the National Historic Preservation Act of 1966, construction of I-70 took nearly one-quarter of the community's historic structures, and relocated Clear Creek.

The layout and operational aspects of Idaho Springs are graphically represented on the Functional Context Map. Included in the diagram are land use, circulation and access interrelationships along with operational priorities.


MOUNTAIN MINERAL BELT

MAY 2010

Idaho Springs Functional Context Map



MOUNTAIN MINERAL BELT



MOUNTAIN MINERAL BELT


MAY 2010

Values That Direct the Future

In the day-and-a-half workshop, the Idaho Springs Area stakeholders identified four value areas that define the goals for future improvements in the I-70 Mountain Corridor through Idaho Springs: Mobility, a Healthy Town, Environmental, and sustainability. For each of the values, objectives help define and clarify how these values should be realized in future design solutions.

Mobility

- Increase mobility on the I-70 mountain corridor and throughout Idaho Springs
- Reduce cut-through traffic on Colorado Blvd
- Good emergency response during and after construction
- Minimize construction impacts
- Better in-town circulation
- Improve the bike and pedestrian trails
- Enhance truck access and circulation



MOUNTAIN MINERAL BELT

MAY 2010

Healthy Town

- Idaho Springs must be visible from the AGS and I-70
- Downtown must be healthy
- Transit stop to support existing development
- Transit and pedestrian access throughout the town
- Increased economic vitality throughout the town
- Access
 - More than 1 interchange
 - Access at east end of town
 - Access downtown/gateway (SH 103)
- Increase opportunities for redevelopment throughout the town
- Increase parking
- Consider in the design the contrast between the highway, AGS ,and Historic Idaho Springs
- Minimize construction impacts on businesses
- Accommodate the Water Wheel
- Reconnect Clear Creek with the town to support recreation and business opportunities
- Minimize a monolithic approach to the design of the transportation facilities.



MOUNTAIN MINERAL BELT

MAY 2010

Environmental

- Improve air quality
- Reduce noise
- Respect wildlife habitat
- Consider lighting impacts (both roadway and AGS)
- Improve water quality
- Enhance Clear Creek

Sustainability

• Minimize maintenance by design



MAY 2010

Suggested Evaluation Criteria

The community values provide the basis for suggested criteria to be used to evaluate and refine alternatives during future studies. All of the suggested criteria should be considered and compared for each alternative.

Criteria for Evaluation of Alternatives	Values that Direct the Future
Mobility	
Increased throughput on the I-70 mountain corridor; reduced congestion	Increase mobility on the I-70 mountain corridor and throughout Idaho Springs
Traffic volumes on Colorado Blvd. with and without the improvements	Reduce cut-through traffic on Colorado Blvd
Number of access points with and without the improvements	Good emergency response - during and after construction
Rate construction impacts as high/medium/low for all alternatives	Minimize construction impacts
Calculate Level of Service for key in-town intersections with and without the improvements	Better in-town circulation
Measure length of new trails and access points with and without the improvements	Improve the bike and pedestrian trails
Rate access as good/fair/poor for each alternative	Enhance truck access and circulation
Healthy Town	
Layout sightlines from the AGS to Idaho Springs for each alternative alignment	Idaho Springs must be visible from the AGS and I-70
Complete an economic/land use assessment with and without the improvements	Downtown must be healthy
Include transit stop in the economic/land use assessment	Transit stop to support existing development
Layout transit and pedestrian access routes for each alternative	Transit and pedestrian access throughout the town
Complete an economic/land use assessment with and without the improvements	Increased economic vitality throughout the town

Rate access as good/fair/poor based on these three elements of the alternative	Access
	More than 1 interchange
	Access at east end of town
	Access downtown/gateway (SH 103)
Complete an economic/land use assessment with and without the improvements	Increase opportunities for redevelopment throughout the town
Ask the question: "Does this alternative provide opportunities for additional downtown parking?"	Increase parking
Ask the question: "Can the design of the highway and AGS meet the Aesthetic Guidelines?"	Consider in the design the contrast between the highway, AGS, and Historic Idaho Springs
Ask the question: "Can business access be maintained during construction?"	Minimize construction impacts on businesses
Ask the question: "Does this alternative acceptably accommodate the Water Wheel?"	Accommodate the Water Wheel
Ask the question: "Is this alternative consistent with a Clear Creek greenway?"	Reconnect Clear Creek with the town to support recreation and business opportunities
Environmental	
Compare air quality with and without the improvements	Improve air quality
Compare noise levels with and without the improvements	Reduce noise
Ask the question: "Does this alternative provide for wildlife crossings and protect habitat?"	Respect wildlife habitat
Map lighting impacts from AGS and roadway improvements	Consider lighting impacts (both roadway and AGS)
Ask the question: "Does this alternative improve the Clear Creek water quality?"	Enhance Clear Creek
Sustainability	
Provide life cycle costs that include maintenance costs, for all alternatives.	Minimize maintenance by design

MOUNTAIN MINERAL BELT

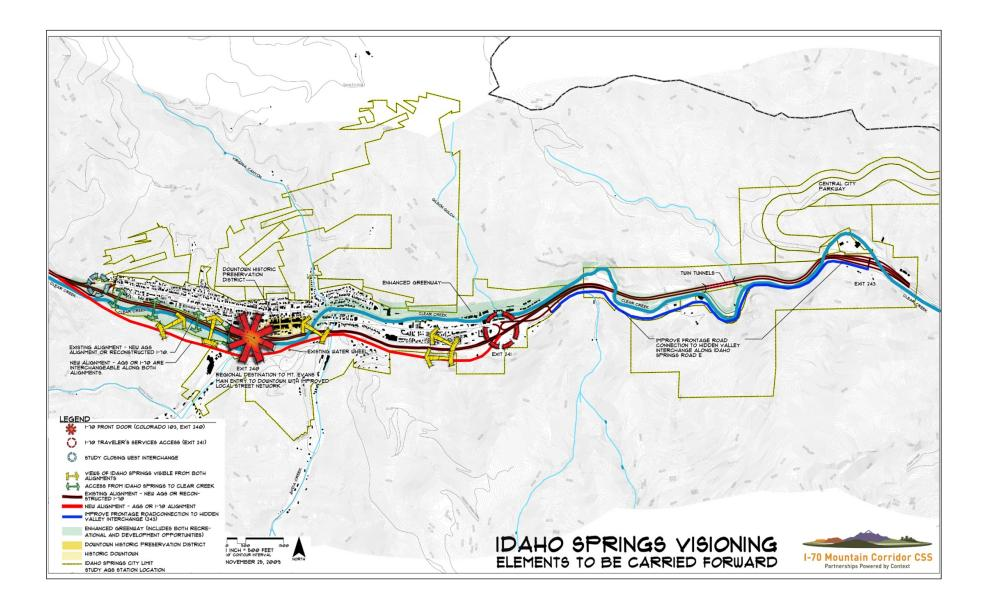
MAY 2010

Transportation Vision Elements to Be Considered

Future improvements and studies in the I-70 Mountain Corridor through the Idaho Springs Area should consider each of the elements outlined below. These elements were included and tested in the visioning workshop scenarios. The alignment scenarios, discussed during the workshop, that reflect the transportation elements below are provided in the appendix of this report.

- Advanced Guideway System (AGS)
 - Possible Alignments
 - Current I-70 alignment
 - South of the current I-70 alignment
 - Potential Station Locations
 - SH 103 Interchange area
 - East End
 - To Be Studied But Not Preferred
 - No AGS
 - Hidden Valley AGS station
 - No Station
- I-70 Improvements
 - Possible Alignments
 - Current
 - South
 - Interchange Locations
 - East
 - SH 103
 - West consider closing existing interchange
 - Frontage Road Improvements
 - East end of Idaho Springs to Hidden Valley and on to US6
- Clear Creek Enhancements
 - Re-alignment
 - Amenities
 - Economic opportunities
 - Land Use changes
 - Recreation opportunities
- Other Elements
 - Frontage Road Improvements through Idaho Springs
 - Demographic reassessment
 - Develop community understanding and support

MOUNTAIN MINERAL BELT



MAY 2010

Design and Engineering Guidance

I-70 Mountain Corridor Design Criteria - Overview

The following principles apply to the entire I-70 Mountain Corridor. These principles are supported by the Aesthetic Guidance, which is divided into Design Segments and presents specific objectives and strategies. The principles are provided to the future managers and designers of transportation facilities within the corridor to guide the design of individual projects.

The following are overarching goals for the design of all transportation facilities in the I-70 Mountain Corridor:

A. Corridor Design Character

Modern, sleek, and elegantly engineered transportation facilities will reflect function, simplicity, and integrated design throughout the corridor. The landscape under, adjacent to, and beyond the structures supporting transportation facilities shall be rugged, natural, and made of natural materials. Designers will not attempt to make facilities appear "natural" with applications of materials; facilities will stand in contrast to the landscape. The linkage of land and transportation features will be visualized as a single design effort. Rendering a cohesive quality for the entire corridor is a unifying design principle. The alignment geometry should maintain a continuous flow and fit existing land forms.

B. Integrated and Complete Design

All planned facilities -- whether primary or auxiliary to the function of the corridor -will be identified, programmed, and conceptually designed prior completion of 30% design. This will include consideration of the entire construction disturbance zone. A comprehensive design is necessary in order to plan for all construction disturbances and create an integrated corridor that accounts for each project. Aesthetic objectives and functionality are optimized when all elements are included in the design at inception. Integrated design includes considerations such as drainage and hydrology, water quality, wildlife crossings, rock cuts, life cycle costs, and long-term maintenance.

C. Partnerships to Create the Corridor

Corridor design will include consideration of a buffer and transition area between transportation facilities and community-oriented land uses in partnership with communities and other agencies. The landscape planting, earthwork, structural solutions, and location of the transportation facilities need to be fully examined in order to avoid potential visual and scenic impacts, buffer highway noise, and preserve community character and patterns. Connections within communities and multi-modal travel corridor opportunities that will strengthen mobility should be considered.

Reinforcement of alternative methods of travel such as pedestrian and biking paths should be incorporated and coordinated with community and recreational planning efforts.

Engineering the I-70 Mountain Corridor

Design Criteria

In addition to the overarching goals for the corridor, seven specific engineering design criteria have been developed for engineering the I-70 Mountain Corridor. The criteria have been developed to address the unique characteristics of the I-70 Mountain Corridor and CDOT has committed to the use of these criteria for the design of the corridor. These criteria are intended to direct the alignment of the transportation facilities and are an essential part of the engineering design:

Design Criteria Categories

The following design criteria direct both I-70 and the Advanced Guideway Systems (AGS)* development.

- Design Speed
- Alignment
- Slope Cut and Fill
- Disturbance
- Rock Cut
- Bridge Structures
- Sound Attenuation

*As the AGS for the I-70 Mountain Corridor is further defined, developed, and refined, the criteria may be updated to match the technology chosen.

Application of Design Criteria

In Life Cycle Phase 2 Project Planning, all the design criteria must be met. Alternatives may be refined in the Life Cycle Phase 3 Project Design, when the designer is able to determine which criteria may require an exception and why.

Design Exceptions will not be officially reviewed or granted by the Federal, State, and Local Agencies until Life Cycle Phase 3 Project Design.

Project Leadership Team Role

The Project Leadership Team (PLT) must be apprised of the criteria being used on their I-70 project.

Justification for any criteria that would not be met as determined during design must be presented, discussed and agreed upon by the PLT. Consideration will be given to the I-70 Core Values, safety operation, compatibility with the overall network, character of traffic, cost implications, and impacts to scenic, historic, and environmental features. Other variables to consider include the amount of change to the criteria, its effect on other criteria, and any additional impacts that one change may make.

Design Exception Process

There may be a situation, due to the challenges of the I-70 Mountain Corridor, in which the design criteria as laid out cannot be met or the impact of meeting the criteria would be too great. If this is the case, a design exception must be requested. Design exceptions could help a designer find a transportation solution that balances impacts to scenic, historic, environmentally sensitive areas, or culturally sensitive areas while still providing for safety and mobility. Designers should think innovatively, consider the I-70 Core Values, and take into account the flexibility available to them when designing a transportation solution for the I-70 Mountain Corridor.

Design exceptions may be granted for the following justifications:

- Complementing surrounding physical characteristics
- Enhancing safety
- Increasing capacity
- Reducing costs
- Protecting the environment
- Preserving historic and scenic elements
- Interfacing with multiple modes of transportation
- Utilitizing new technology or innovatice approaches
- Doing the right thing

MOUNTAIN MINERAL BELT

MAY 2010

I-70 Mountain Corridor Design Criteria

Design Criteria		Remarks		
		1) Posted speed of 55 MPH on I-70		
Design Speed	For I-70, 65 MPH design speed For AGS, Dependant on Technology	 FHWA 13 Controlling Criteria and CDOT design Criteria apply. 		
		 Technology appropriate design criteria will apply to AGS. 		
	Eastbound highway lanes, westbound	1) Provides a recovery zone.		
Alignment	highway lanes, and the AGS will be designed as separate independent	2) Median required for snow removal and maintenance.		
	alignments. The three alignments will maintain no less than the existing median width or	 Separation prevents headlight glare improving safety and maintenance conditions. 		
	create a clear zone that does not require a guard rail or barrier.	 Separate alignments will adapt to topographic conditions. 		
	No loss of existing vertical separation of highway lanes will occur in any section.	5) See illustration 1 for highway cross section.		
	Limits of physical disturbance shall be less than 40 vertical feet from the top of pavement or rail platform to the farthest edge of cut or fill.	 Planting, revegetation, and restoration of slopes will be successful with flatter slope embankment. 		
Slope Cut and Fill	Cut and fill embankment will not exceed a slope of 2.5:1 (H:V).	 Slopes will be more easily maintained and erosion and sediment transport will be manageable. 		
	All roadway retaining walls over 12 feet in height will be installed below the elevation of the roadway.	3) See illustration 2		

MOUNTAIN MINERAL BELT

Design Criteria		Remarks		
Disturbance	If no centerline change occurs construction will be fully contained with areas of historic or current disturbance.	 By staying within the existing limits of disturbance, existing maintenance problems will be resolved or improved. 		
	New alignments must be consistent with design criteria for slope cut and fill.	 Construct without increasing the disturbance zone. 		
	A geotechnical analysis report will be completed and reviewed prior to any proposal to create rock cuts for an alignment.	 Allows for understanding of rock formations at an early planning stage to potentially avoid rock cuts. 		
Rock Cut	If rock cuts are required, naturalized	2) Avoids rockfall mesh and reduces maintenance.		
	custom cuts methods are required. Rock cuts shall be constructed using scatter blasting techniques and provide for adequate rockfall area at the base.	 Scatter blasting techniques provide a naturalized cut and allows safety from rockfall to be incorporated in the design. 		
Bridge Structures		 Avoids the maintenance of slope paving. 		
	Bridge structures will not utilize slope	 Provides a method of incorporating revegetation and landscape into bridge slopes. 		
	paving techniques and will require a closed end abutment design with a minimum vertical height of eight feet, measured below the bridge girder.Bridge embankments shall be 2.1:1 maximum.	 A clear span over streams and drainages avoid water quality construction impacts, reduces maintenance and pier scour. 		
		 4) Provides benefits below bridges for vehicle clearance, wildlife crossing, solar access, and revegetation success. 5) See illustrations 3 and 4 		
		5) See illustrations 3 and 4.		

MOUNTAIN MINERAL BELT

Design Criteria		Remarks		
Sound Attenuation	 Sound buffering and attenuation will be designed in conjunction with the horizontal and vertical alignment to eliminate the need for noise mitigation. If mitigation is required, it will not include freestanding walls, but incorporate landforms and be buffered with landscape planting. 	 Design can minimize or eliminate additional noise mitigation. If sound walls are required, see illustrations 5 and 6. 		

MOUNTAIN MINERAL BELT

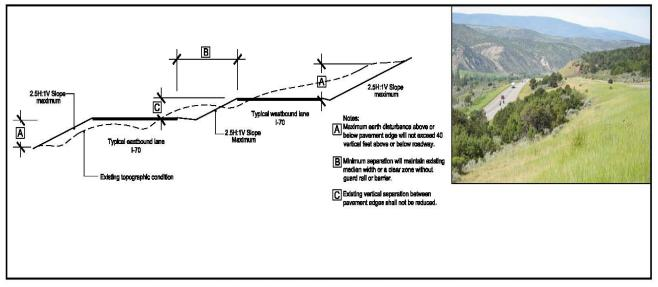


ILLUSTRATION 1: DESIGN CRITERIA FOR ALIGNMENT AND CUT AND FILL

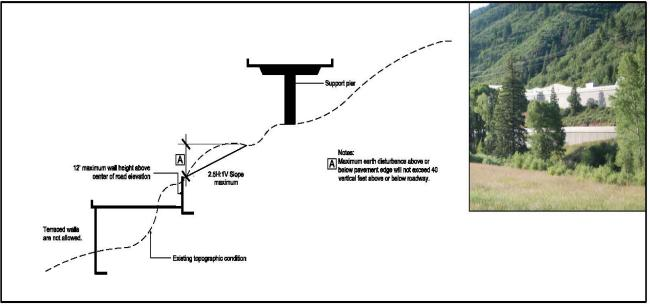


ILLUSTRATION 2: DESIGN CRITERIA FOR CUT AND FILL

MOUNTAIN MINERAL BELT

MAY 2010

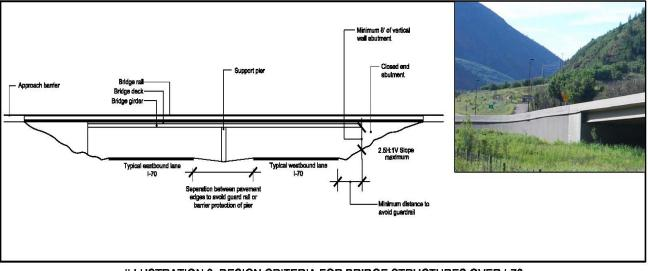


ILLUSTRATION 3: DESIGN CRITERIA FOR BRIDGE STRUCTURES OVER I-70

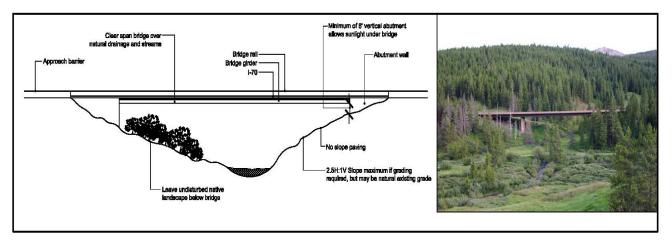


ILLUSTRATION 4: DESIGN CRITERIA FOR I-70 BRIDGE OVER NATURAL FEATURES OR OTHER ROADWAYS

MOUNTAIN MINERAL BELT

MAY 2010

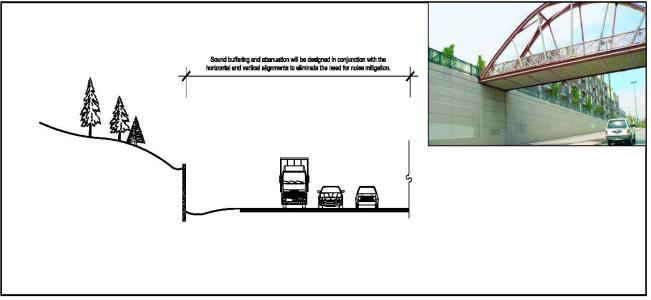


ILLUSTRATION 5: DESIGN CRITERIA FOR SOUND ATTENUATION

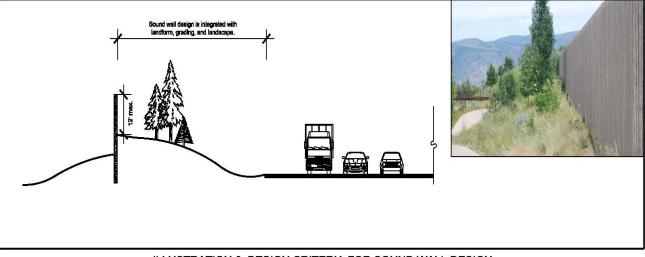


ILLUSTRATION 6: DESIGN CRITERIA FOR SOUND WALL DESIGN

MOUNTAIN MINERAL BELT

MAY 2010

Next Steps

The Idaho Springs stakeholders identified a number of initial steps to move toward the future vision captured in this report. These studies and initiatives, combined with future feasibility and Tier 2 environmental studies are shown in the following table. Other initiatives may be identified as collaboration between CDOT, Idaho Springs, and the stakeholders continues.

T 10 0	Time	Sponsoring	Elements	
Initiative	Frame	Partner	Included	Critical Inputs
Community understanding and support	Near term	Idaho Springs	AGS	
Work with the stakeholders and community to			• Highway	
develop community understanding and			Clear	
 support for the vision through: Communication and education 			Creek	
Information sharing and outreach Community support will make future studies				
more productive and more stakeholders will				
engage in future studies.				
Local Planning Study	Near term	Idaho Springs	AGS	Idaho Springs Area
Pursue grants for, and initiate a local planning	iveal term	Clear Creek	Highway	of Special
study to address the following:		Economic	Clear	Attention Report
Land use		Development	Creek	Attention Report
Economics		Corporation	CIEEK	
Cultural and historic		corporation		
Multimodal transportation				
Water quality				
Clear Creek Restoration				
 Local mobility and access 				
Transit Station locations				
SH103				
This study would look at community				
opportunities created by AGS and I-70				
corridor improvements. The output from this				
study will give the City of Idaho Springs the				
information needed to inform CDOT during				
Tier 2 studies about priorities, preferences and				
desires.				
Demographic Reassessment	Near term	Idaho Springs	AGS	Idaho Springs Area
Work with the State Demographer on a		Clear Creek	 Highway 	of Special
demographic reassessment for Idaho Springs.		Economic	Clear	Attention Report
Current demographics do not appropriately		Development	Creek	 Local Planning
portray Idaho Springs. This creates potential		Corporation		Study
funding issues for city efforts.				
Interchange Safety Study	Near term	CDOT	 Highway 	Idaho Springs Area
Complete safety study for SH 103 and east end			• Clear	of Special
interchanges, including pedestrian and local			Creek	Attention Report
access				Local Planning
				Study

MOUNTAIN MINERAL BELT

Frontage Road Feasibility Study Complete a frontage road feasibility study for the east end of Idaho Springs to Hidden Valley and on to US6	Near term	CDOT	AGSHighwayClear Creek	 PEIS Idaho Springs Area of Special Attention Report Local Planning Study
West Interchange Closure Feasibility Study Complete a feasibility study for the closure of the west interchange in Idaho Springs	Near term	CDOT	 AGS Highway Clear Creek 	 PEIS Idaho Springs Area of Special Attention Report Local Planning Study
Conduct AGS Tier 2 Study Complete a Tier 2 Study for the Advanced Guideway System along the I-70 Mountain Corridor	Long term	CDOT	AGSHighwayClear Creek	 PEIS Statewide Transit Plan Idaho Springs Area of Special Attention Report
Conduct Tier 2 Study for Highway Improvements Complete a Tier 2 Study for highway improvements to the I-70 Mountain Corridor	Long term	CDOT	AGSHighwayClear Creek	 PEIS AGS Tier 2 Study Idaho Springs Area of Special Attention Report

MOUNTAIN MINERAL BELT

MAY 2010

Who Should Be Involved?

Stakeholders in the Idaho Springs area include citizens, business owners, property owners, organizations, travelers, transporters, and agencies. Future studies, planning, and design work should continue to involve not only these stakeholders, but also include planning, design, landscape architecture, operations, environment, public process, and communication experts. This involvement and collaboration will allow the stakeholders to look for common ground and provide opportunities to develop partnerships.

The following is an initial list of agencies and organizations. Additional stakeholders and partners should be involved as they are identified.

- Idaho Springs community members
- Clear Creek County
- City of Idaho Springs
- Historical Society of Idaho Springs
- Colorado Department of Transportation
- Federal Highway Administration
- Federal Railroad Administration
- Federal Transit Administration
- US Forest Service
- Colorado Division of Wildlife
- Colorado Historical Society
- I-70 Coalition
- Denver Regional Council of Governments
- Northwest Council of Governments
- US Army Corps of Engineers
- US Fish and Wildlife Service
- Colorado Department of Public Health and Environment
- Colorado Motor Carriers
- National Trust for Historic Preservation
- Audubon Society
- Colorado Rail Passenger Association
- OmniTrax
- Trout Unlimited
- Colorado Preservation
- ECO-Resolutions
- Center for Native Ecosystems
- Rocky Mountain Rail Authority
- Colorado Association of Transit Agencies

MOUNTAIN MINERAL BELT

MAY 2010

Other Relevant Materials to Be Included in the Process

The following should be included in all work in the Idaho Springs Area. This is an initial list and provides a starting point. Additional studies and plans should be included and referenced as they are identified.

- I-70 Mountain Corridor Programmatic Environmental Impact Statement
- I-70 Mountain Corridor Context Sensitive Solutions Guidance
- I-70 Mountain Corridor 106 Programmatic Agreement
- Stream and Wetland Ecological Enhancement Program (SWEEP) MOU
- A Landscape Level Inventory of Valued Ecosystem Components (ALIVE) MOU
- I-70 Coalition Land Use Planning Study for Rail Transit Alignment Throughout the I-70 Corridor
- City of Idaho Springs, Colorado Comprehensive Plan
- Clear Creek County Master Plan
- Clear Creek Greenway Plan
- Rocky Mountain Rail Authority Speed Rail Feasibility Study
- I-70 Mountain Corridor Chain Station Plan

The studies listed below have not begun or are not complete at the time of this report. When completed these studies will provide insights and input to future work.

- CDOT Statewide Transit Plan
- Idaho Springs Local Planning Study
- Idaho Springs Demographic Reassessment
- Interchange Safety Study
- Frontage Road Feasibility Study
- West Interchange Closure Feasibility Study
- I-70 AGS Tier 2 Study
- Rocky Mountain Rail Authority High Speed Rail Study
- School District Facilities Reassessment Study

MOUNTAIN MINERAL BELT

MAY 2010

Appendix

- Stakeholder comments and concerns for this area (CT)
- Aesthetic Working Group notes
- PLT meeting notes
- Visioning Workshop notes
- Scenarios from the Visioning Workshop
- Timeline from the Visioning Workshop
- Visioning Workshop List of Attendees

MOUNTAIN MINERAL BELT

STAKEHOLDER COMMENTS AND CONCERNS FOR THIS AREA (CT)

MOUNTAIN MINERAL BELT

MOUNTAIN MINERAL BELT

MAY 2010



I-70 Mountain Corridor Team Workshop

October 10, 2008

Amy Kennedy's Aesthetic Planning Exercise Group

1. What function should aesthetic treatments serve? What are the functions at each geographic level?

National Functions

- East West corridor Movement of people Freight/commerce
- World destination/access
 Diversity of vistas/uses
- National security
- Hazardous materials
- Sensitivity of surrounding environment Water
- Alignment follows river valleys. Implications for downstream uses (i.e. Haz Mat spill)
- Scenic bypass access/destinations within itself
- Thru movement to other destinations (i.e. Utah National Monuments)

Regional Functions

Access to:

- Scenic bypass
- Recreation
- Western Slope Front Range (lifeline of mountains)
- Maintenance of look/feel (sustainability)
- Mobility
- Emergency response wild fire
- Goods, services, visitors
- Maintenance infrastructure (i.e. sediment ponds) should blend
- Economic generator for state
- Connectivity for wildlife
- · Influence on land use
- Energy transmission (i.e. Lines)
- Potential generation of energy

Local Functions

• Life line

MOUNTAIN MINERAL BELT

MAY 2010



- Economic engine (services, goods, people) .
- Mobilization of emergency services .
- Local mobility •
- Bad . Barrier, community bisector Noise Visual barrier Truck parking
- Influence on land use .
- Biking/hiking/fishing .
- IMP, evacuations •
- 2. What are potential visual themes that can support community function?

National

- Interstate function = quick, easy •
- Signage conformity .
- Innovative visual •
- Communication (graphics) •
- Cross-cutting
- Encourage interest/visitation through aesthetics •
- Uniformity of way finding •
- VMS .
- · Presentation of signs

<u>Regional</u>

 Use of local area materials to reflect local and regional culture (i.e. geology – stone materials, brick)

Local

- Use of local area materials to reflect local and regional culture (i.e. geology stone • materials, brick)
- Community identification .
- Landscaping/lighting
- Enjoyable experience for all modes/uses (biking, fishing) •
- Sand washing into bike areas - safety and enjoyment in Glenwood
- Geometry influences focus on surroundings
- Changing geometrics may equal a change in visual experiences •

Themes

- Geology and natural environment should be complemented .
- History •
- Avalanche
- Recreation

MOUNTAIN MINERAL BELT

MAY 2010



- Changing landscape & accommodation (desire to "picture" what corridor will look like
 & how it will influence other resources, especially water)
- 3. Should there be a consistent visual treatment for the corridor or multiple treatments?
- Need consistency with nature (especially for travelers and thru traffic) but need to customize
- · Varying cuts/slopes
- Scalable and variability based on differences
- Use of landscape complement, don't compete
- USFS
- Reflect built/non-built environment
- · Form pouring equals more flexibility
- Use of color to support surrounding environment
- Landscaping
- Idea of tunneling
- Supports wildlife
- · Provides definition between scenery units
- May increase speed (mobility)
- Reduce scars
- · Opportunity to mitigate existing issues
- Scale to area detail doesn't show up at 65 mph
- Vegetative treatments/medians are cuts
- Respect existing "specimen" vegetation when planning footprint
- Use mitigation measures that allow for and support enjoyment of the natural environment
- (translucent noise walls or berms and depress interstate
- Use of aesthetics to/from transit to encourage use
- Wow factor

MAY 2010



I-70 Mountain Corridor Team Workshop

October 10, 2008

Danielle Yearsley's Aesthetic Planning Exercise Group

- 1. What function should aesthetic treatments serve? What are the functions at each geographic level?
- One of the most important national corridors
- Highest elevation/high mountain passes
- High mountain experience
- Supports state/nation tourist trade Scenic value offering Skiing Hunting
- Urban areas designed to be pleasing
- Truckers/commercial
- Work force traffic commuter race track
- Cross-country travelers
- Truckers Functional area – chain station, rest stops, gas stations Continuity in design More visual
- Working road Travelers given highest degree of information Real time, visual clues example – D.C. Metro – lights flash when a train is coming – beautiful
- Utilities are almost as important as the highway life line
- Wildlife design with them in mind.
- Crossings should blend in with corridor
- Glenwood trail running, recreation
- Tourism -heritage tourism, history & context
- Moving freight
- · Safety and mobility factors that are rare/unique
- Lighting dark skies, need in snow storm
- Highway advisory radio corridor information; wildlife; tourism; history
- Noise abatement Difficult to implement Drivers may lose views Designed so it is not a tunnel Berms
- Glenwood Canyon Feels like it is quieter; feels different – find solutions like this

MOUNTAIN MINERAL BELT



Physical nature of the section of I-70 should drive aesthetics

2. What are potential visual themes that can support community function?

- Overhead transit may look better on paper. Make sure people understand what this will look like – a real world model for people to look at.
- Best technology and best design
- Rail should be designed for its time (21st Century)
- Transit should not be the focal point blend it in
- Exit sign icons mining, skiing, etc
- · Interpretive signing and more visitor centers
- · Design of interchange that helps drivers understand the significance of the exit
- · Round-abouts give a sense that you are entering a community
- Design should understand users pedestrians; bikers; drivers; emergency response vehicles
- Functionality for emergency response vehicles and helicopters

3. Should there be a consistent visual treatment for the corridor or multiple treatments?

- Important to be consistent
- Quality aesthetics strong foundation
- Not one theme after another
- Aesthetics should match the surroundings
- Always should feel like you are going through the best possible design, not just pockets of stellar design
- Features that match nature so well that users do not now they are there
- Integration of function and aesthetics
- White water parks
- · Good wildlife linkage corridor
- Pay attention to the edge of the roadway and how it ends good design requires thought. Example Glenwood Canyon is a hard edge; Vail is a more typical edge (not sure where it stops)
- · Think about use of snow maintenance tools. Pick of use sands. Pick chemicals.
- Minimize impacts but do not hide the transportation system. There can be beauty in the system itself (beautiful manmade objects)
- Funding get the bones right then add line details later
- Lighting
 - Reflectors require no energy Technology may allow use to have different solutions Use technology to minimize lighting needs Smart lighting – light when users are on the road Smart energy use concepts reduce energy use Fiber optic reflectors Use latest technology



Local

- Transitions should be attractive
- Sense of entry and gateway
- Opportunity to identify uniqueness of communities\
 Gateways Glenwood; Picture Bridge; Morrison Hogback; Flloyd Hill
- Land use planning critical to local design
- Encourage economies of the towns
- TOD integration

IDAHO SPRINGS - AREA OF SPECIAL ATTENTION REPORT MOUNTAIN MINERAL BELT MAY 2010



I-70 Mountain Corridor Team Workshop

October 10, 2008

Mary Jo Vobejda's Aesthetic Planning Exercise Group

1. What function should aesthetic treatments serve? What are the functions at each geographic level?

Functions		Serve
Tourism Day trips Ovemight trips	}	Encourage & enhance
Recreation Ski Hike Fish Bike Hunting Historic Recreation Leaming Fourteeners		Get there Ease of access Provide information Placement of interchange Light of sight Visually accessible Lighting in conjunction with the interchange
Commuters Communities	}	Front door Frontage roads

MOUNTAIN MINERAL BELT



Functions

Regional Functions

- Region to region trips
- Interstate trips
- Views

Local Functions

- Communities
- Outdoor advertising
- "No services signs"
- Pedestrian and bike
- Finish greenway concept
- Local access
- Small industry
- Local trips

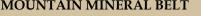
2. What are potential visual themes that can support community function?

- Parkway divided
- Interchange having different feels
- Landscaping scaled to the function
- Sculpted not intrusive
- Innovative
- · Light touch (appearance of leaving the natural look)
- · Tell the story
- Timeless
- Views left clean or framed

3. Should there be a consistent visual treatment for the corridor or multiple treatments?

Yes

IDAHO SPRINGS - AREA OF SPECIAL ATTENTION REPORT MOUNTAIN MINERAL BELT



MAY 2010



I-70 Mountain Corridor Team Workshop

October 10, 2008

Megan Alderton's Aesthetic Planning Exercise Group

1. What function should aesthetic treatments serve? What are the functions at each geographic level?

National Functions

- Movement from East to West Coast .
- Freight movement .
- Recreation .
- Tourism
- National security .

Regional Functions

- Skiing
- Hunting
- Fishing
- Camping
- Commuting
- Access to National Forest
- General tourism
- Historic
- Access
- The main east/west road across the state
- Security emergency response and access/evacuation .
- Food/commodities .
- Schools .
- Wildlife access/crossings (barrier/negative)
- Effect on water quality source of pollutants •
- . Hospital

Local Functions

- Schools .
- Local road movement/essential linkage
- Community connector/separator
- Emergency
- Community
- Heritage tourism

MOUNTAIN MINERAL BELT



- General commerce economic stimulus for communities
- Bike trails/recreation enhancements

2. What are potential visual themes that can support community function?

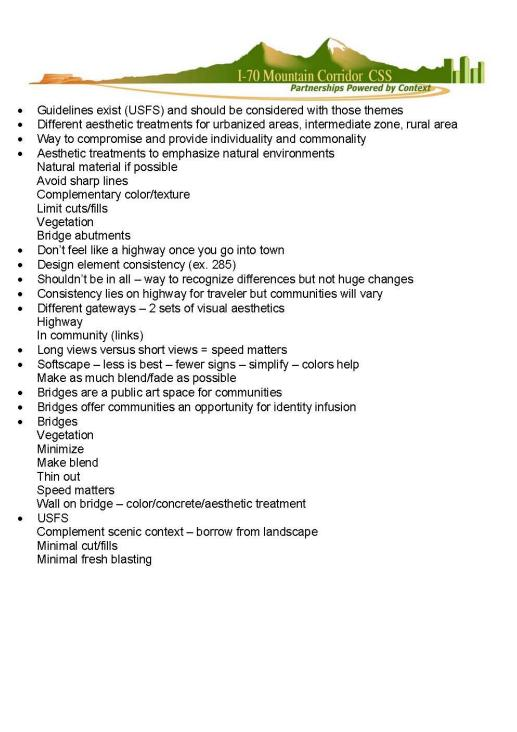
- Nordic = ski and mountain recreation
- · Each community has opportunity of their own theme
- Mining
- Eras/cohesive units
- Local modification
- Architectural
- Alpine environment
- Keep people coming into town to get themes/experiences
- Wildemess/undeveloped
- · Just getting through versus scenic byway
- Destination feel versus byway
- Alternating areas
- Subdued/blended
- Separation
- Mark entrances/destinations
- Emphasis

3. Should there be a consistent visual treatment for the corridor or multiple treatments?

- Only difference could be local themes
- Zone identification more urban mats/wildemess mats
- Community say in viewsheds
- · Multiple visual impacts so that each community can keep and enhance identity
- Each town could have similar elements
- Elements equal consistency with individual modifications (subliminal)
- Multiple themes with commonality
- Consistency in signage/visual cues
- Technical aspects create commonality
- Vertical aspects cohesive with area
- Corridor entries/exits
- VMS have visual impact Integration of AGS will affect how to build the road Elevated versus ground – will dominate the landscape Prominent or subdued?
- Mixture of consistency (signage) and multiple (community based)
- How to allow different communities to have different aesthetics? Each have their own plan?
- How through all historic/wilderness to mix future and past in aesthetic manner/blend?
- Sense of history, beauty, nature

MOUNTAIN MINERAL BELT

MAY 2010



MAY 2010



I-70 Mountain Corridor Team Workshop

October 10, 2008

Michelle Halstead's Aesthetic Planning Exercise Group

- 1. What function should aesthetic treatments serve? What are the functions at each geographic level?
- Identify in disguise "camouflage" National level focus on environment I-80 in Pennsylvania – you don't feel like you're on a highway Consider reverse view
- Blended, sense of scale, proportion with context
- Function should support core values find balance safety, etc and recognize
- Four views driver, recreational user, resident, road/scenery. Consider driver tension.
- Use highway to frame/accentuate snapshot. Help with values and safety
- Major route for:
- Commerce (regional/state) Trucking Motorcycle rider Local trips Commuter Economic corridor
- Recreational travel
- No other road option regional/local route
- · Potential for competing interests
- Highway is part of community
- Not just visual function; auditory
- Creek/river enhance environmental features
- Not an urban environment
- Industrial
- 4 foot barrier versus land separation
- See a lot of cars/traffic
- Lighting
- Signage (static & electronic)
- How to cater to all and preserve
- Clarifying messages
- · Interface with various communities and locations
- Aesthetic guideposts severe weather
- Transit FX residents
- Augment visual impxs rider

MOUNTAIN MINERAL BELT



- Camouflage/blend
- Coordinated to meet users/views
- Prefer away for safety, etc
 - Distinguish functions Weather/winter/wind Lighting Balancing aesthetics versus safety – could benefit – ground blizzard Winter culture One of the most spectacular highway in the country
- 2. What are potential visual themes that can support community function?
- · Let landscape speak for self. Cannot improve what we have
- No icons
- Subtle
- Simplicity of structure/lines support existing could be overriding theme
- Different area/region vary
- Road subservient to cultural/natural environment
- No monuments or decorative
- Not "look at me" facility
- Integrate with landscape i.e. Air Force Interchange see Academy, road underneath
- Limit visual barriers to views
- Keep/consider experience physical/visual separate for users (bike/ped)
- Multiple treatments (stay within surroundings) within overall simple/subtle approach
- Compatible, synergy consider scale
- Impressive/world-class
- Sense of transition to mountains/suburbs i.e. Floyd Hill to Twin Tunnels regional gateway
- Gateway to natural/built environment for users exits, rest areas, etc.
- Not frosting; integral to the design change the baseline
- · American legacy road minimal. Recognize significance of corridor
- 3. Should there be a consistent visual treatment for the corridor or multiple treatments?

MAY 2010



I-70 Mountain Corridor Team Workshop

October 10, 2008

Pat Noyes' Aesthetic Planning Exercise Group

- 1. What function should aesthetic treatments serve? What are the functions at each geographic level?
- Moving people and goods and services on all levels
- Recreation access
- Freight
- Emergency access
- Commuting to work
- · Safety on all levels
- Tourism local, regional and national
- Regional and local access business, community and economic
- Wildlife permeability
- Sense of place at all geographic levels and sense of values (e.g. historic)

2. What are potential visual themes that can support community function?

- Establish sense of place for the Colorado Rocky Mountain region for the I-70
 Corridor
- Design of the facility draws on, restores, and regenerates the context of place
- Crossing the Continental Divide the great Rocky Mountain crossing
- Preserve/enhance/frame views
- Flowing, uninterrupted design to support safety and mobility
- Consistency of application for predictability
- Consistency needs to fit with surroundings not cookie cutter
- Glenwood example fit the landscape without scarring
- Where are we looking? Up at the mountains, down at the river, across the meadows
- Don't "Disneyfy" harmonize, have all parts fit
- Recreational access gateways
- Freight mobility facilities consistent theme and consistent with sense of place
- 3. Should there be a consistent visual treatment for the corridor or multiple treatments?
- Enjoy the journey without unexpected design
- Integrate all uses along the corridor
- Associated infrastructure reflect local context (lighting, rails, noise treatment)

MOUNTAIN MINERAL BELT

MAY 2010



- Designate I-70 as a scenic byway
- Three tiers corridor theme of crossing the Rockies, counties have character to be considered, local context and treatment
- Corridor theme match local rock and material. Always feel connected to surroundings
- The theme should be consistent to the whole corridor, in harmony with the surroundings

MOUNTAIN MINERAL BELT

MAY 2010

IDAHO SPRINGS - AREA OF SPECIAL ATTENTION REPORTMOUNTAIN MINERAL BELTMAY 2010

AESTHETIC WORKING GROUP NOTES

MOUNTAIN MINERAL BELT

MAY 2010

MOUNTAIN MINERAL BELT

MAY 2010



I-70 Mountain Corridor CSS Partnerships Powered by Context

> Meeting Record I-70 AESTHETIC DESIGN, WORKING GROUP MEETING #2 SILVERTHORNE PAVILION SILVERTHORNE, CO THURSDAY, AUGUST 20, 2009 CONSULTANT TEAM ATTENDEES: Mary Jo Vobejda (CH2M), Pat Noyes, Richard Shaw (DW), Kristofer Johnson (DW), Britt Palmberg (DW), Sara Egan (DW), Kevin Shanks (THK), Mark Wilson (THK), Dave Duclos (THK)

MOUNTAIN MINERAL BELT DESIGN SEGMENT

Existing Limits of Disturbance

- Challenge: If installing auxiliary lanes means that you limit the presence of greenspacebin the medians, this is a problem. This strategy creates more of an urban framework. Perhaps the strategy with installing auxiliary lanes, then, should be to push them to theboutside edge instead.
- The picture from the "existing limits of disturbance" slide: There should not be a chainblink fence installed along the corridor. Fences collect garbage blowing across due to wind. The land between the road and the chain link fences becomes a "no man's land".
- How can we hide the ROW fence? What kinds of different materials can we use for thebROW fence? It may be important to include landscaping between the road and the fencebalong the ROW.
- We should strive to avoid hard edges and fences between I-70 and adjoining lands.

Restoration and Naturalized Appearance

- The jersey barrier is a huge issue. Can it be sculpted into the road in a particular way?
- CDOT's plan is to extend jersey barriers all the way through this segment....including installing a jersey barrier down the middle. The group generally liked the picture (on the right) of a naturalized appearance, but didn't like the jersey barrier present there.
- The group noted that jersey barriers are very straight, but that "W" barriers (made of steel) allow you to see through the barrier better and see the landscaping features behind them, along the corridor.
- ٠

MOUNTAIN MINERAL BELT

MAY 2010



I-70 Mountain Corridor CSS

Partnerships Powered by Context

- Kevin noted that the good thing about Jersey barriers is that they allow you to bring the landscape right down to the barrier, next to the highway. The key question is how jersey barriers are laid into the land.
- Cable barriers: They are safer, but they require more maintenance. It may be a possibility to have better cable barriers with new technologies over the next 10 years that would allow CDOT to overcome maintenance issues. The "W" beam is considered midway between the jersey barrier and cable barriers in terms of flexibility and maintenance. The use of cable barriers allows more room for deformity, more cushion for cars and trucks hitting them. The advantage of jersey barriers is that you only need a few feet of buffer in front or behind them.
- One group member noted that one problem with jersey barriers is that they are easily beat up. They are especially beat up on the approaches to the Eisenhower tunnel.
- Variable slopes: Good idea, look good. The contoured landscaping, however, can be misleading.
- Key point: Need to do slope treatments that reflect the natural conditions. The sculpted slope design from the Vail area is really nice.
- Vail Pass had a very wide swath. Ironically, it would probably not pass NEPA scrutiny today. The section of I-70 from Copper Mtn to the ridgeline along Vail has been reshaped considerably.

Land and Transportation Relationship

 The key success of the Vail Pass example was that the roadway was carefully laid into contours. The highway department planted and laid stumps and left tree clumps to give the corridor a more naturalized appearance. They carefully worked the road into the natural form.

Adapting the Road to Topography

- The corridor design should strike a balance between straightening the road and providing for safety. It should be straight enough to match safety regulations.
- Stairstepping the road down to the creek would be a good technique.
- The tendency in the mineral belt will be: How do we fix the current road? CDOT will
 not allow us to design a whole new freeway as was the case in Vail or Glenwood
 Springs.
- Sometimes, a narrower footprint for the corridor is a good thing.

"Areas of Special Attention": Most of the Mineral Belt segment is located in an ASA, actually. We can't provide generic or generalistic guidance in these areas.

• There has been a significant precedent set for a new road (for example, Vail Road evolved into the Vail Pass along I-70).

MOUNTAIN MINERAL BELT

MAY 2010



I-70 Mountain Corridor CSS

Partnerships Powered by Context

- Mary Jo emphasized that the Areas of Special Attention require more work and refinement.
- Comment from Clear Creek folks: They would rather be left alone than be nickeled and dimed by CDOT.
- With ASA's, we need to open a process to study these more at a later date. For example, the next step for ASAs in a given part of the Mineral Belt segment may involve splitting the road.
- This plan should become the foundation for additional design of ASAs.

** Next step with all of this work will be to establish objectives and strategies for all of these aspects of design.

<u>Bakerville to Tunnel:</u> CDOT is actually finalizing design right now to get rid of the cable median and install jersey barriers to improve the safety conditions there. CDOT has a PLT for this repave (Note: The CSS team for aesthetics was unaware that CDOT was in the process of doing this)

Gateways:

What is the meaning of the term gateway, anyway? Very overused term. Residents
of Floyd Hill think that the gateway is actually the naturalized landscape. CDOT has
done a plan for this area, but they have had trouble defining the term "gateway".
Perhaps the term connector, rather than gateway, better applies to regional
connections such as the Empire interchange or Highway 9 (which connects to
Kremmling and Steamboat Springs).

Medians: Some separation is important. We need to avoid continuous pavement and balance against jersey barriers.

- Strategy for medians should separate horizontal and vertical medians.
- Existing landscape patterns: We should carry landscape patterns through the medians.

Key Aspects of Design throughout Mineral Belt:

- Elegant Design
- Road should be Subservient to People
- Sleek
- Simple
- Sound Attenuation
 - We should add sound attenuation as a key issue for Idaho Springs.
 - o Noise is only one aspect of aesthetics. It is all a matter of tradeoffs.
 - With grade separation, sound is less intrusive below the grade of the road. The berm just west of the Twin Tunnels works pretty well.
 - Berm near Georgetown: This idea was turned off. We need to have more discussion about materials to be used, etc. We should not use traction sand.
 - o Public sculptured sound barrier walls.

MOUNTAIN MINERAL BELT

MAY 2010



I-70 Mountain Corridor CSS Partnerships Powered by Context

- Interchanges:
 - These are parking lots. We need to integrate intermodal connections into the design of interchanges. We need to accommodate multi-modal functionality and we need to provide room for emergency services as well.
- Structures
 - Arches are a great Victorian design...maybe include arches on the bridges?
 - Structures should blend with the surrounding lands and provide a light touch on the land.
 - o Glenwood Canyon is structural itself, so structures work well there.
 - Highway 58 and Washington interchange in Golden has a very beautiful bridge with pedestrian crossings and related features.
 - o Litter near structures is an issue as well.

IDAHO SPRINGS - AREA OF SPECIAL ATTENTION REPORTMOUNTAIN MINERAL BELTMAY 2010

PLT MEETING NOTES

MOUNTAIN MINERAL BELT

MAY 2010

MAY 2010



Partnerships Powered by Context

Idaho Springs Interface Visioning PLT Meeting July 23, 2009

Attendees:

Mary Jane Loevlie Cindy Olson Kevin O'Malley Peter Kozinski Mary Jo Vobejda Kevin Shanks Pat Noyes

Visioning Overview

Mary Jo provided a brief overview of Visioning and the approach for building consensus around a preferred future.

Project Leadership Team (PLT) Formation

The purpose of the PLT is to lead the planning for the Visioning Workshop for Idaho Springs. The PLT is focused on designing the workshop and moving the process forward.

The PLT members will meet to identify workshop participants and develop the agenda for the visioning workshop.

The PLT membership should be small enough to plan and design the workshop and represent a broad range of interests in the community. Additional names were suggested:

- Dennis Lundberry
- Bill Macy
- Jan Raines
- Jack Morgan
- Dan Ebert

The members in attendance will extend invitations to the next meeting to these potential members.

Desired Outcomes

The group discussed desired outcomes for the workshop.

- Perhaps our plan could be married with the Consensus Recommendation, add to it while being consistent with it
- CDOT isn't the bad guy
- > More of the visioning exercises will be requested
- > Change the perspective that 'we are not in control'
- > Want this vision to stand the test of time, not be shot down by naysayers
- > Want to get ahead of the I-70 work, not be reacting to it all the time
- Inspire the next generation of community activists
- We need to tell the story that this exercise was not forced on Idaho Springs, this is about getting ahead of the I-70 studies, taking control

Purpose of Visioning

It was noted that things will happen on I-70 around Idaho Springs and that we should plan for how we want to tie in and make the most of opportunities for Idaho Springs. The visioning process will build a partnership between CDOT and the Idaho Springs community, and coordinate with the Consensus Agreement and PEIS.

Visioning Workshop

PLT members will bring lists of potential workshop participants to the next meeting. The consultants will provide a draft mission statement and workshop agenda for discussion.

Next Meeting

The next meeting is scheduled for August 4, 2009 at 2:30 in Idaho Springs.

MOUNTAIN MINERAL BELT

MAY 2010



Partnerships Powered by Context

Idaho Springs Transportation Visioning PLT Meeting August 4, 2009

Attendees:

Mary Jane Loevlie Cindy Olsen Kevin O'Malley Peter Kozinski Mary Jo Vobejda Kevin Shanks Pat Noyes Dan Ebert Jack Morgan

Visioning Overview

Peter provided a CSS Summary Book to Dan and Jack and we will all work together as a team.

Project Leadership Team (PLT) Formation

The purpose of the PLT is to lead the planning for the Visioning Workshop for Idaho Springs. The PLT is focused on designing the workshop and moving the process forward.

The PLT reflects the stakeholders through Idaho Springs. It is not the PLT's job to make the choices.

The PLT members will meet to identify workshop participants and develop the agenda for the visioning workshop.

The PLT membership will remain small enough to plan and design the workshop and represent a broad range of interests in the community.

Dan Ebert has committed to joining the team and Jack will let the team know by the next meeting on August 25th. Additional names were suggested:

- Dennis Lundberry (he has declined to be on the PLT, but wants to attend the workshop
- Bill Macy (plans to attend the next PLT meeting on August 25th.

Introductions

Introductions were made for the benefit of the two new attendees, Jack Morgan and Dan Ebert. Dan is a 15 year resident of Idaho Springs, business owner and is on the Economic Development Committee. Jack has lived in Idaho Springs for 25 years and wants to see this project move forward.

Desired Outcomes of the PLT

The group discussed desired outcomes for the workshop.

Gain respect, balance and to come up with the <u>best</u> solution, which may not be the most perfect one.

MOUNTAIN MINERAL BELT

- Perhaps our plan could be married with the Consensus Recommendation, add to it while being consistent with it
- CDOT isn't the bad guy

Desired Outcomes of the Workshop

The group discussed desired outcomes for the workshop.

- Gain respect, balance and to come up with the <u>best</u> solution, which may not be the most perfect one.
- Perhaps our plan could be married with the Consensus Recommendation, add to it while being consistent with it
- > More of the visioning exercises will be requested
- > Change the perspective that 'we are not in control'
- > Want this vision to stand the test of time, not be shot down by naysayers
- > Want to get ahead of the I-70 work, not be reacting to it all the time
 - Inspire the next generation of community activists
 - We need to tell the story that this exercise was not forced on Idaho Springs, this is about getting ahead of the I-70 studies, taking control

Purpose of Visioning

It was noted that things will happen on I-70 around Idaho Springs and that we should plan for how we want to tie in and make the most of opportunities for Idaho Springs. The visioning process will build a partnership between CDOT and the Idaho Springs community, and coordinate with the Consensus Agreement and PEIS. There will be no risk of having improvements done on the highway without discussing them first with Idaho Springs.

It was discussed that Clear Creek County and Idaho Springs have to compete with I-25 and others in the state for the limited CDOT funding, which creates a big problem. By have these PLT meetings and the workshop, realistic goals and ideas will be developed so that they work together and are accepted by the rest of the state.

Visioning Workshop

PLT members will bring lists of potential workshop participants to the next meeting. The consultants will provide a draft summary and agenda for the workshop. It was suggested that the PLT not take anything off the table at the beginning of the workshop. Attendees should consider what they want to accomplish, develop ideas and ask the question "What does it do for us?"

It was further discussed that CDOT and Clear Creek County work shoulder-to-shoulder in order to create a win-win outcome.

Dates were discussed for the workshop and agreement was made that it will be held on October 13th (half day) and October 14th (full day).

The ultimate goal of Idaho Springs Transportation Visioning is to help CDOT accomplish the goal of moving people from Denver into the mountains. This team represents what the people really want to see and have to help CDOT reach their goal. We are all working on common ground. What comes out of this workshop does NOT become part of the PEIS.

Question was raised as to an Executive Summary being provided to the PLT attendees and/or links to the Website. Discuss further at next meeting.

Federal Agencies

It was discussed and decided that the following federal agencies will be kept informed of what this team is doing, but will not be invited to the workshop:

- Corps of Engineers
- > Forest Service
- > DOW
- > FHWA (comment was made that they want to be invited to the workshop)
- Trout Unlimited
 FRA
- > Rail & Transit Agencies

Next Meeting

The next meeting is scheduled for August 25, 2009 at 2:00 in Idaho Springs, same location as last meeting.

MOUNTAIN MINERAL BELT

MAY 2010



Partnerships Powered by Context

Idaho Springs Transportation Visioning PLT Meeting August 25, 2009

Attendees:

Mary Jane Loevlie Cindy Olson Mary Jo Vobejda Kevin Shanks Pat Noyes Dan Ebert Jack Morgan Bill Macy

These meeting notes reflect the decisions and action items agreed on at this meeting. Please advise Mary Jo Vobejda or Diana Yust as soon as possible if your meeting notes reflect any substantial differences from these notes.

Project Schedule Review

The schedule as presented on the agenda continues to support October 13 and 14 for the workshop. FHWA will be invited to the workshop.

Visioning Workshop

Logistics (location and food)

The workshop will be held at The Idaho Springs Elks Club, 1600 Cole Blvd. on 10/13-14. CDOT's new policy is to NOT provide food and beverages for functions of this nature. The Elks Club said they could provide box-type lunches for about \$10/person. The Team agreed to share the costs of providing food and beverages.

Participants and Invitations

The current list of participants was distributed and some changes were made at the meeting. An updated list will be e-mailed to the PLT with the request to complete mailing addresses, as well as additions/deletions/changes and send them directly to Diana Yust.

The workshop participants will comprise a good mixture of community residents and business owners who will contribute to the vision for Idaho Springs. They will then be key to spreading this vision to the rest of the public. There won't be a "single answer", rather getting feedback from the community as to what it will take for them to live with possible scenarios.

In addition to the invitations being mailed, an ad will be placed in the newspaper. A letter to the editor and inclusion in the upcoming event section will be considered.

It was discussed that sending an overview of Visioning, as well as a brief time line of what has been accomplished so far, with the invitations would help the participant making the time commitment. It will be noted in the invitation that this Visioning Team and Workshop were requested by Idaho Springs.

Workshop Agenda

The Workshop Agenda was presented. It was suggested that the Clear Creek County Master Plan, as well as the Idaho Springs Master Plan, noted as background information, be available during the workshop to highlight what is currently planned. It was also recommended that a copy of the Historic Preservation Plan be available as well. It was suggested that the time line discussion be moved to the first day.

Possible Scenarios

Four scenarios were presented for use at the Visioning Workshop. It was stressed that it is not the job of the PLT to decide what is right or wrong with these scenarios. The scenarios are designed to test values.

It was suggested that the Transit Stations (as identified in the I-70 Coalition Land Use Planning Study) be added to the scenarios. The Rocky Mountain Rail Authority's High Speed Rail Study for Colorado has shown a feasible rail through Idaho Springs.

Products

The Team will provide several drawings that show the path of each scenario. The documents referenced above will also be available at the workshop with several key points highlighted on the boards.

Next Meeting

The next meeting is scheduled for September 17, 2009 at 2:00 in Idaho Springs, same location.

MOUNTAIN MINERAL BELT

MAY 2010



Partnerships Powered by Context

Idaho Springs Transportation Visioning PLT Meeting October 1, 2009

Attendees:

Dan Ebert Peter Kozinski Mary Jane Loevlie Bill Macy Jack Morgan Pat Noyes Cindy Olson Kevin O'Malley Kevin Shanks Mary Jo Vobeida

These meeting notes reflect the decisions and action items agreed on at this meeting. Please advise Mary Jo Vobejda or Diana Yust as soon as possible if your meeting notes reflect any substantial differences from these notes.

Project Schedule Review

The schedule as presented on the agenda continues to support October 13 and 14 for the workshop. FHWA has been invited to the workshop.

Visioning Workshop

Logistics (location and food)

The workshop will be held at The Idaho Springs Elks Club, 1600 Cole Blvd. on 10/13-14. Please advise attendees that there is no elevator and to let us know if they will require assistance when they arrive.

The Elks Club said they could provide food, beverages and snacks for 50 people for \$500. A headcount will be given to the Elks Club by 10/6/09 and the costs will be handled at the workshop by CCEDC...Thank you!

Workshop set up will begin on Tuesday around 12 noon and will have to be torn down by 5 pm for an Elks meeting Tuesday night. Workshop equipment and materials can be stored in the side room where the lunch will be served on Wednesday. Set up on Wednesday will start around 7:30 am.

RSVP

The invitations were sent out on September 10th and, to date, no RSVPs have been received by Diana Yust. However, it was noted that a number of participants have replied directly to the PLT local members, with a few that did send e-mails to Diana, but were not received. The PLT went through the list of names to update yes, no, and who would make a call to confirm.

An advertisement was placed in the <u>Clear Creek Courant</u> on Wednesday, September 23, and Wednesday, September 30.

IDAHO SPRINGS - AREA OF SPECIAL ATTENTION REPORTMOUNTAIN MINERAL BELTMAY 2010

With the exception of FHWA, other agencies with responsibilities along the I-70 Corridor were sent a letter by Peter Kozinski letting them know a strategic transportation vision is being developed for Idaho Springs. The letter encouraged the agencies to visit the I-70 Mountain Corridor website for more information on the Context Sensitive Solutions project, and to contact Peter for more information.

It was discussed that a reminder should be sent to those participants who have confirmed. However, since we do not have e-mail address for all of them, and a postal mailing would not be timely, it was asked that PLT members remind people of their commitment to the full one and one-half days of the workshop.

The workshop participants will comprise a good mixture of community residents and business owners who will contribute to the vision for Idaho Springs. They will then be key to spreading this vision to the rest of the public. There won't be a "single answer", rather getting feedback from the community as to what it will take for them to live with possible scenarios.

Workshop Agenda

The Workshop Agenda was presented. The Clear Creek County Master Plan, the Idaho Springs Master Plan, and the Historic Preservation Plan will be available at the workshop.

Scenarios

Four scenarios will be presented at the Visioning Workshop. It was stressed that it will not be the goal of the workshop to decide among these scenarios. The scenarios are designed to test the values of the workshop participants, finding out what the participants like about the components and what they didn't like.

During all presentations, it was recommended that we keep it non-technical as much as possible. The outcome of the workshop has to be realistic.

Products

The Team will provide several drawings that show the path of each scenario, along with a visual aid via the use of Google Earth.

Next Meeting

The next meeting will be held in early November so that the PLT can pull together the information from the workshop and plan the next steps.

MOUNTAIN MINERAL BELT

MAY 2010



Partnerships Powered by Context

Idaho Springs Transportation Visioning PLT Meeting November 19, 2009

Attendees:

Mary Jane Loevlie Cindy Olson Mary Jo Vobejda Kevin Shanks Pat Noyes Dan Ebert Jack Morgan Bill Macy

These meeting notes reflect the decisions and action items agreed on at this meeting. Please advise Mary Jo Vobejda or Diana Yust as soon as possible if your meeting notes reflect any substantial differences from these notes.

Review Visioning Workshop

Comments

The workshop, held on October 13/14, was a success. Local members of the PLT have received positive feedback from those who attended, as well as "...I wish so and so would have/could have attended." There were a few comments regarding when the workshop was held, in that perhaps more people would have attended if it had been on a weekend and not conflicting with work.

The input received during the workshop were typed up and distributed to the PLT. If there are any changes needed, please direct those changes to Diana Yust at <u>dyust@ch2m.com</u>.

Report - Values with Graphics

The first order of business after the workshop was to establish the Values That Direct the Future. Based on the input received during the workshop, key values for Mobility, Healthy Town, Environmental, and Sustainability have been established. The following changes to the Values were recommended and will be incorporated into the report:

Healthy Town - "Transit and pedestrian access throughout town"

- -- "Increased economic vitality throughout town"
 - -- "Increase opportunities for redevelopment throughout town"
 - -- ADD "Clear Creek Greenway Master Plan"
 - -- "Consider in the design the contrast between the AGS, Historic Idaho Springs, and I-70"

Environmental - "Enhance greenway along Clear Creek"

Report - Criteria for Each Value

For each of the Values, Suggested Criteria for Evaluation of Alternatives were developed. The criteria will assist in measuring the values on alternatives. The Criteria for Evaluation of Alternatives is a process for comparing things. It is not meant to "add up points" in order to choose a particular alternative. Idaho Springs is being given a "measurement" for each of its

MOUNTAIN MINERAL BELT

values. The following changes to the Criteria were recommended and will be incorporated into the report:

Environmental – "Ask the question: "<u>Is this alternative consistent with a greenway along</u> <u>Clear Creek?"</u>

Report – Elements of Future Improvements

The Elements of Future Improvements was discussed and the following changes were recommended and will be incorporated into the report:

AGS - Alignment - "Current I-70 Alignment"

AGS – Stations – "<u>Vicinity of I-70/SH 103 (football field, National Forest Office,</u> <u>Undeveloped Land"</u>

AGS - Stations - "Hidden Valley - Consider negative impacts to Idaho Springs"

I-70 - Interchanges - "West - Consider Closing"

Other Elements - "Develop community understanding and support - Roll-Out Plans

Report - What Needs to Happen Next

This phase is to assist in rolling out the work that's been done and taking the next steps. There are seven initiatives outlined, and one to be added based on the meeting. They are:

Community Understanding and Support Local Planning Study Demographic Reassessment Frontage Road Feasibility Study Conduct AGS Tier 2 Study Conduct Tier 2 Study for Highway Improvements Add: Safety on East End of Town

Considerable discussion took place regarding the pursuit of a grant(s) for a Local Planning Study. Kevin Shanks provided several documents outlining what resources are available for grants, and will be sent to all PLT members.

Under Demographic Reassessment, it was discussed that there may be "Rural Poverty Grants" available to Idaho Springs for future studies.

The Frontage Road Feasibility Study discussion indicated that this study is also an "Early Action" item in the Consensus Agreement. Funding has been approved to re-pave sections of CR 314. The West Interchange Closure Feasibility Study is part of the PEIS, but Idaho Springs should strongly consider it as part of the Local Planning Study.

The added initiative, Safety on East End of Town is a Near Term item with Idaho Springs being the Lead Agency. This is a big topic in town because there is the problem of students crossing I-70 to reach the ball fields. A pedestrian access should be considered.

Roll Out Plan for Public Input

It was agreed by all that this should be an Open House type event and be done up BIG. It should be very apparent to the citizens that Idaho Springs is in charge of its future. One key component of this roll out event should be the need to answer to "Next Steps – Dates and Funding Availability for Specific Studies".

This meeting/open house will be the big push for change to happen in Idaho Springs – sooner than later.

IDAHO SPRINGS - AREA OF SPECIAL ATTENTION REPORT MOUNTAIN MINERAL BELT **MAY 2010**

This event should take place in mid-January 2010. Specific time and place is yet to be determined. In the meantime, graphics that were used at the Workshop, and that Kevin furnished at this PLT Meeting, will be displayed around town. Use of the "Fly-Over Scenarios" would be great to use at the Open House.

Over the next few weeks, CH2M HILL, THK and Pat Noyes will work on the graphics and presentations for the Open House. These will be presented to the PLT at the next meeting in December.

Next Meeting

The next meeting is scheduled for December 14, 2009 at 2:00 p.m. - 4:00 p.m. in Idaho Springs in Mary Jane's conference room.

MOUNTAIN MINERAL BELT

MAY 2010



Partnerships Powered by Context Idaho Springs Transportation Visioning PLT Meeting February 23, 2010

Attendees:

Dan Ebert Peter Kozinski Mary Jane Loevlie Bill Macy Jack Morgan Pat Noyes Kevin O'Malley Kevin Shanks Mary Jo Vobejda

These meeting notes reflect the decisions and action items agreed on at this meeting. Please advise Mary Jo Vobejda or Diana Yust as soon as possible if your meeting notes reflect any substantial differences from these notes.

Area of Special Attention Report

The Area of Special Attention (ASA) Report for Idaho Springs was distributed to the attendees. Mary Jo discussed the segments of the report. This format will be used throughout the I-70 Mountain Corridor CSS Website for ASA Reports.

During the aesthetics component of the CSS process, the corridor was broken into four groups which were determined by specific start and end locations, topography, sediments, and other factors. Through this process, it was determined that Idaho Springs should be considered an "Area of Special Attention" for several reasons: narrow canyon, AGS potential, Clear Creek, and historic preservation. The information that was gathered through the Idaho Springs Transportation Visioning Workshop has been captured in this ASA Report.

Future planners, designers and constructors along the corridor, when studying various alternatives, will be made aware of the values established for Idaho Springs and the alternatives need to be evaluated on criteria that meet those values.

Comments on ASA Report

Overall, the PLT was very pleased with the look and feel of the report. There were several recommendations for changes to be made.

Page 2 - "How this Report Was Developed"

Expand on the idea that Idaho Springs is truly a unique part of the corridor and that the community is being pro-active in their planning endeavors so that they will be ready when it comes time to actually make something happen. It was also recommended that the I-70 Mountain Corridor CSS Team, lead by CH2M HILL be added to the PLT member list.

MOUNTAIN MINERAL BELT

MAY 2010

Page 3 - "Area Limits and Description"

Describe the actual city limits of Idaho Springs, as well as the total area that was looked at during this process.

Page 6 – "Values That Direct the Future" – "Mobility"

The first line should change to "Increase mobility on I-70 Corridor and throughout Idaho Springs.

Page 7 – "Suggested Evaluation Criteria" – "Criteria for Evaluation of Alternatives" and "Values that Direct the Future" –

Under "Mobility", the first line of both columns should be changed from "...I-70..." to "...I-70 Corridor...".

Page 15 - "I-70 Mountain Corridor Design Criteria"

"Design Speed" – it was recommended that it state the 65 MPH is the "design speed", but that the posted speed would probably be 60 MPH.

Page 20 - "Next Steps"

It was recommended that a brief paragraph be included to describe what has been done so far.

Page 23 - "Who Should be Involved?"

It was recommended that this section should be re-worded so that the intent is more obvious to a "lay-person" reading the report.

Page 24 - "Other Relevant Studies to be Included in the Process"

Add the Idaho Springs Planning Study (to be launched in the near future), to include SH103 and the school district facilities

Page 25 - "Appendix"

It was recommended that the list of attendees of the Visioning Workshop to included as well so that years from now, people will know that this information was not made up from a small group of people.

Public Outreach

The PLT discussed how best to get information out to the Idaho Springs public concerning what has been accomplished through the visioning workshop. Many of the workshop participants have asked for a "wrap-up" presentation. It was agreed that having a presentation to the participants (1 hour), followed by a presentation to the public (1 hour) would be a great "spring board" to start the planning studies that are listed on the "Next Steps" section of the ASA Report.

Of interest to the public will be the timeline of what has occurred, but more importantly, a timeline of what and when other steps will occur in the future.

CDOT and CH2M HILL will participate in the public outreach but there will be no further PLT meetings. The public outreach meeting is scheduled for Wednesday, April 7, 2010 at Beau Jo's Pizza Restaurant in Idaho Springs. The workshop attendees will be invited for pizza and a presentation from 5:30 pm - 7 pm. The public outreach meeting will take place on April 7, 2010 from 7 pm to 8 pm. Several of the PLT members will start working on a scope of work for the planning study to solicit bids. Kevin Shanks has offered to assist in putting that scope together and directing the PLT of where to get funding. It was suggested that this study would cost between \$50,000 and \$75,000. The City should form a new PLT for the Planning Study.

MOUNTAIN MINERAL BELT

VISIONING WORKSHOP NOTES

MOUNTAIN MINERAL BELT

IDAHO SPRINGS TRANSPORTATION VISIONING WORKSHOP OCTOBER 13-14, 2009

TUESDAY AFTERNOON - DISCUSS GLOBAL, REGIONAL AND LOCAL TRENDS (Break out by Agency, Business Owner, Resident) TRENDS - AGENCY

Legislative CDOT Division of Transit and Rail Increased funds from vehicle registration fee Loss of state funding for I-70 Mountain Corridor RTD Rural vs. urban Trucking - strong lobby Tolls / Fees on vehicle miles traveled **Future regulations** Expired SAFETY-LU legislation Increased expectations Increased users Decreased funding Change in leadership Lack of legislative action Technology Intelligent transportation systems (ITS) Global positioning systems (GPS)

<u>Challenges</u> Political Analysis paralysis <u>Opportunities</u> Hub technology and transfer Proactive approach

Communication

Intelligent transportation systems (ITS Global positioning systems (GPS) Hybrid technology / electric Safety road construction Variable message signs (VMS) Renewable energy Maglev transit

IDAHO SPRINGS TRANSPORTATION VISIONING WORKSHOP OCTOBER 13-14, 2009

TUESDAY AFTERNOON - DISCUSS GLOBAL, REGIONAL AND LOCAL TRENDS (Break out by Agency, Business Owner, Resident) TRENDS - RESIDENTS

<u>Social Trends</u> Population is declining with an ageing population Need for affordable house

Cultural Trends

Going green Limited job market

Environmental Trends

Demographic trends need public transportation Cost of housing Cost of transportation Historical preservation Medical – lack of care Local recreation Trends and How They Impact Medical – don't want to be sick during high traffic times Older people can't drive Greener people would use mass transit Affordable and convenient Renewable energy Can we mine energy and funnel it to transportation Water quality and preserving it or make it better

Big business coming into town brings more activity

I-70 by-pass can be dangerous to community (high speeds through town)

Environmental movement will raise caution on progress

Preserving land for migration and animal habitat

IDAHO SPRINGS TRANSPORTATION VISIONING WORKSHOP OCTOBER 13-14, 2009

TUESDAY AFTERNOON - DISCUSS GLOBAL, REGIONAL AND LOCAL TRENDS (Break out by Agency, Business Owner, Resident) TRENDS - BUSINESS OWNER

Economic and Business Trends

Global – internet, education, use – can work from home or anywhere you want or need

Proximity to Denver and mountains – place based destination employment

Idaho Springs not hurt as much as others (sales taxes)

Decreases in the value of the dollar increases foreign tourism

Economic diversity in Colorado = early recovery

Technology – well positioned / well known nationally

Dollars sitting on sidelines - waiting

Over reaction, financial markets - money makes things happen

Entrepreneurs being hit for others' mistakes

Government purchasing commercial property

Telecommuting

Re-educate / retrain

Career changes

Employment pool

Impact

Lifestyle changes

Use of resources

Destination instead of pit stop

Place based destination employment

Land Use

Global - trend is toward increased density

decreased sprawl; locally more multi-family development

Government purchasing properties

Renewable energy – policy, business and land use trends

Town within a town - sense of community

Lifestyle centers (e.g. Belmar - Lowry)

Impact

Corridor has more impact on small landowners

What happens in Denver, Summit County?

People vs. vehicle oriented transport and development – pedestrian friendly

Recreation – need to have ability to get people to destinations, where they want to recreate

Creek is Idaho Springs' biggest asset and I-70 has huge impact

Parking is biggest land use problem; lack of parking means people don't stop

Transportation will bring people - parking won't be as much of an issue

Affects all events

People commute up here from Denver

Need local mass transit and secondary transportation once off primary in town

Redevelopment/urban renewal (e.g. trailer parks)

Legislative Trends

Moving towards transit from top - down

Attract/attain young people

IDAHO SPRINGS TRANSPORTATION VISIONING WORKSHOP

OCTOBER 13-14, 2009

WEDNESDAY MORNING - WHAT WE TREASURE/WHAT WE WANT TO LEAVE BEHIND (large group exercise) WHAT WE LOVE ABOUT IDAHO SPRINGS

Downtown Idaho Springs Proximity to highway, Denver, mountains Historic District of Idaho Springs The town The pumpkin Small town Clear Creek Beau Jo's Oh My God Road Quality of Life Virginia Street, 1st and 8th Water wheel Diversity of people Community Park/open space above Idaho Springs Neighborly Home Mountains and ski areas Knowing people Sunshine Elks Lodge Citizen Park Memorial Bench Can't grow Architecture of houses Views Potential Clean air

IDAHO SPRINGS TRANSPORTATION VISIONING WORKSHOP

OCTOBER 13-14, 2009

WEDNESDAY MORNING - WHAT WE TREASURE/WHAT WE WANT TO LEAVE BEHIND (large group exercise) WHAT WE WANT TO LEAVE BEHIND

Noise and noise pollution Using Colorado Blvd. as a cut-through route Bad attitudes Idaho Springs as viewed from I-70 Road closures on I-70 Air pollution Current pedestrian access Current unsafe access Proximity of trails to I-70 Congestion (parking lot) of I-70 Congestion on local roads resulting from I-70

IDAHO SPRINGS TRANSPORTATION VISIONING WORKSHOP OCTOBER 13-14, 2009

WEDNESDAY MORNING - DISCUSS SCENARIOS (small mixed groups)

SCENARIO A

What Works? Why? (A)	What Doesn't Work? Why? (A)
AGS - could have transit stop	Visual contrast
AGS – provides access to downtown and	Land use impact
recreational opportunities	Lose another 30'
Pedestrian friendly	Don't like town being surrounded
AGS – Transit oriented development (TOD) develop opportunity	Visual impact to town
Alignment – less noise	Impacts recreational areas – mountain bikes
Alignment - traffic off Colorado Blvd.	Impacts businesses
Alignment - better emergency response	Impacts wildlife – bighorn sheep
Improves congestion	Less pass-through traffic
During construction - minimal impact	Can't see Idaho Springs
Can use old I-70 right-of-way	Need more signage/ variable message boards (timing)
Decreases air pollution	Eastbound businesses lost
Reduces traffic on Colorado Blvd.	Increased emergency response time
Easier to maintain	Puts Idaho Springs in competition with
Better sun	Central City
Does not require a third bore at the twin	One access ramp off of bypass
tunnels	Some development pressure
	Can't make improvements to creek
	No more room
	Decreases tax revenue
	Negates positive aspects of twin tunnel land bridge
	Out of sight - out of mind
	Access and mobility is not improved locally
	Doubles maintenance – six lanes vs. 8 lanes
	Poor access to Hwy 103 scenic byway

Hwy 103 no longer front door

Land use changes along Colorado Blvd.

IDAHO SPRINGS TRANSPORTATION VISIONING WORKSHOP OCTOBER 13-14, 2009

WEDNESDAY MORNING - DISCUSS SCENARIOS (small mixed groups)

SCENARIO B

What Works? Why? (B)

AGS - no impacts on downtown

Like that alignment could support a transit station at Hwy 103

Good visual of town

AGS lighting out of residential area

Highway generally stays in footprint – minimum direct impact to town

Elevation of eastbound side follows hillside

I-70 proximity to town remains the same

Two interchanges okay of at 240 and east end

Eastbound would be on high side so view is not lost

Stacked is preferred to widening

Could be built in a beautiful way

Compact footprint

AGS develops opportunities on east end of town

People could see town from AGS

AGS takes less of existing I-70 right-of-way

Highway could be built beautifully

Town would be more visible from top tier

AGS train station as close to downtown as possible – for pedestrian traffic and close to where people can walk

Highway stacked, compresses right-of-way, less direct impacts

What Does Not Work? Why? (B)

Needs a transit station

East end where AGS crosses over I-70 – building clutter at east end

Would not work without a station

South alignment could reduce number of visitors to town

Wildlife habitat impacts

Impacts football field, City Hall, Water St.

Structural (double deck) increases noise, emissions, shading and maintenance

Overlap is not enough to reduce footprint

Structures would overpower town

Would not want to create a dungeon effect

Could block view of the city

Drivers on top deck isolated, not connected with town

Losing 240 is not okay – 240 is main entrance into town and Mt. Evans

If transit station is at 240/Hwy 140, no interchange or access

Lost interchange creates cut-through on Colorado Ave.

Concern with walking distance from town

Concerns with making connections to proposed transit station locations

Impacts to Montane Park and Water Wheel

Still requires 18 feet of new right-of-way (ROW) - ROW is critical

Loss of Exit 240 hurts downtown businesses

Emergency services - impacts response time

Visual impact - lots of structures

IDAHO SPRINGS TRANSPORTATION VISIONING WORKSHOP OCTOBER 13-14, 2009

WEDNESDAY MORNING - DISCUSS SCENARIOS (small mixed groups)

SCENARIO C

What Works? Why? (C)

AGS in town

Improves access to Clear Creek

One interchange focuses on downtown

Opens up land for greenway, park and water features

Air quality and noise impact improvements

Can't see town as well

No longer bypass to I-70

Reduced noise

Leaves lots of opportunities

Hwy 103 interchange provides access to Mt. Evans and downtown

Ability to realign and showcase creek and associated recreation and bike/ped

Potential developable property

Possibility of bypassing town

Six lanes work when out of town

Construction - less tailing disturbance

Still has view of town

Removes west interchange and cut-through traffic, improves safety

AGS - brings a lot of people into town

Traffic further from town / noise

More possibility for AGS stop

Better visual from new I-70

Less disruption from construction

Opportunity for parking under AGS

Benefits historic downtown, increases traffic

Easy to build AGS - convenient to town

Minimizes construction impacts

What Doesn't Work? Why? (C)

Bypasses and hurts east end businesses, reduces revenue

Potential impact to waterfall and water wheel

Can't see town as well

Losing multiple access points could reduce commerce and create a dead-end syndrome

No longer bypass to I-70

Construction impacts complicated

Need more than one interchange for traffic circulation and a business loop

Visual impact, would focus on less desirable areas of town

Impacts to homes in Montane Park

Construction housing impacts (all scenarios)

Limited access points, drivers could miss it, would isolate town

Need two interchanges

Increases impacted area with two alignments - AGS/highway

Kills east end business

Need more access points for tourists

Reduces tax base

Reduces access for residents to I-70

Complicates emergency access

Impact of interchange at Exit 240 on surface streets, would create grid lock

IDAHO SPRINGS TRANSPORTATION VISIONING WORKSHOP OCTOBER 13-14, 2009

WEDNESDAY MORNING - DISCUSS SCENARIOS (small mixed groups)

SCENARIO D

What We Like? Why? (D)

Some help with noise and visual

Less traffic at east end with loss of westbound interchange

More parking downtown

Access to river area

AGS could showcase Idaho Springs with a station in central Idaho Springs

Extra area for amenities: parks, trails, parking

Like south alignment if it minimizes encroachment (Switzerland)

AGS alignment increases pedestrians in town; trails and amenities in extra space

Provides opportunity to move creek

Highway elevation shows off Idaho Springs and creek

Not as much highway structure

Highway doesn't encroach north

Easier construction phasing

Bigger interchange at Hwy 103 with capacity for semis during road closures

Like interchanges at east and west end

Like everything together in the middle of town, good capture of business in town

Like the loss of eastbound traffic at west end of town

Westbound interchanges

Less disruptive during construction

Doesn't negatively impact east end of town

Bridging over hot springs

What We Don't Like? Why? (D)

One interchange westbound affects business

Emergency services would have less access

Takes extra land

Concerned about no interchange at east end

Potential impacts to the water wheel

Interest in traffic data regarding traffic at each interchange

Noise is still a problem

One full interchange would impact business on the east end of town

Not as much room in downtown

Just seems like a bigger footprint

Shading problems

Can't exit eastbound at east end of town

Backtracking

A lot going on at Hwy 103

Could develop a frontage road to get to Hidden Valley (EB), this could open up more development

IDAHO SPRINGS TRANSPORTATION VISIONING WORKSHOP OCTOBER 13-14, 2009

WEDNESDAY AFTERNOON - ACTION PLANNING AND NEXT STEPS VALUES THAT DRIVE THE SOLUTIONS

Transit and pedestrian access to downtown

Town visible from I-70 and AGS

Emergency response, access and response time, during and after project

Minimize construction impacts

Improve air quality

Reduce cut-through traffic on Colorado Blvd.

Consider contrast between AGS and town

Transit stop should support development

Economic vitality and revenue from business

Healthy downtown

Wildlife habitat

Business access and traffic

Access to town at more than one location

Minimize maintenance Access to Hwy 103 and Idaho Springs' front door Minimize AGS lighting impacts Tiering structures should tie into hillside Reduce noise impacts from I-70 Consider/accommodate water wheel Enhance creek/greenway/ped-bike trail Opportunities for redevelopment Increased parking Truck access into town Options for AGS station location Circulation in town Self sustaining AGS – cost Preserve existing town

IDAHO SPRINGS TRANSPORTATION VISIONING WORKSHOP OCTOBER 13-14, 2009

WEDNESDAY AFTERNOON - ACTION PLANNING AND NEXT STEPS OTHER INFO TO STUDY

Co-generation opportunities Economics/costs of AGS Transit station locations Demographics of Idaho Springs Tolls and congestion metering Greenway planning

IDAHO SPRINGS TRANSPORTATION VISIONING WORKSHOP OCTOBER 13-14, 2009

WEDNESDAY AFTERNOON - ACTION PLANNING AND NEXT STEPS ELEMENTS FOR FURTHER STUDY

AGS on existing alignment

AGS on south alignment

Downtown interchange and east end interchange

Interchanges need to accommodate trucks

City streets should support interchanges

South alignment of I-70

I-70 in current alignment

Redevelopment opportunities to support economic base and community vitality

IDAHO SPRINGS TRANSPORTATION VISIONING WORKSHOP OCTOBER 13-14, 2009

WEDNESDAY AFTERNOON - ACTION PLANNING AND NEXT STEPS WHAT WE DON'T WANT TO STUDY

Split alignment of I-70

North bypass unless it can be shown that it doesn't impact economic viability of Idaho Springs or could show economic enhancements

AGS and I-70 in the existing ROW because it overpowers the town and restricts opportunities for greenway along the creek

IDAHO SPRINGS TRANSPORTATION VISIONING WORKSHOP OCTOBER 13-14, 2009

WEDNESDAY AFTERNOON - ACTION PLANNING AND NEXT STEPS <u>FIRST WINS</u>

Clear Creek redevelopment plan

Pursue grant for planning study (e.g. DOLA)

Land use

Economic

Cultural/historic

Multimodal

Water quality

Demographic Study of Idaho Springs and travelers

Study current conditions, including noise and air quality

CDOT AGS study to determine economic viability and impacts

Develop community support through:

Communication and education

Information sharing

Outreach (e.g. booths)

SCENARIOS FROM THE VISIONING WORKSHOP

MOUNTAIN MINERAL BELT

Scenario Planning



Scenario A

Idaho Springs City Council January 19, 2010 AGS: Existing I-70 alignment

I-70: 4 Lanes to the North

I-70 Business: 4 Lanes on Existing I-70

Interchanges:

Hidden Valley West Interchange Interchanges on Business I-70 remain at current locations



Scenario Planning



AGS: South of Existing I-70 alignment

I-70: 6 Lanes with Double Decking

Interchanges: East Interchange West Interchange

Scenario B

Idaho Springs City Council January 19, 2010



PAGE 92

Scenario Planning



AGS: Existing I-70 alignment

I-70: 6 Lanes to the South

Repurpose I-70 for creek, trails, parks

Interchanges: SH103

Scenario C

Idaho Springs City Council January 19, 2010



Scenario Planning



AGS: Existing I-70 alignment

I-70: Split 3 Lanes and 3 Lanes, one on Existing I-70 Alignment

Interchanges:

Hidden Valley West Interchange East Interchange SH-103

Scenario D


Idaho Springs City Council January 19, 2010



TIMELINE FROM THE VISIONING WORKSHOP

MOUNTAIN MINERAL BELT

MOUNTAIN MINERAL BELT



MOUNTAIN MINERAL BELT

VISIONING WORKSHOP LIST OF ATTENDEES

MOUNTAIN MINERAL BELT

Workshop Attendees

Phyllis Adams Chip Bair **Bob Bowland** Jan Bowland Cindy Condon Mike Caistor Tony DeVito Dan Ebert Keith Everitt **Rick Garnett** Chuck Harmon Tara Hosick Chuck Howard Les Johnson Nicolena Johnson Asta Loevlie Mary Jane Loevlie Bill Macy

Ben Morgan Jack Morgan Nancy Morgan Ian Neligh Joe North Cindy Olson Kevin O'Malley Tric Ormerod Connie Plank Jan Rains Flo Raitano Randy Rasmussen Ron Stecker Peggy Stokstad Lisa Vogel Tim Vogel **Dina Walton**

Idaho Springs City Council January 19, 2010 I-70 Mountain Corridor CSS Partnerships Powered by Context